



2020 Groundwater Monitoring Report

Stoney Lake Road Transfer Station Township of Douro-Dummer (PC of A No. A340901) County of Peterborough

GHD | 347 Pido Road Unit 29 Peterborough Ontario K9J 6X7 Canada 11212878 | 03 | Report No. 1 | March 23, 2021



Table of Contents

1.	Introd	luction		1
2.	Back	ground		1
3.	Site C	Conditions		2
	3.1	General G	Geology	2
	3.2	Monitoring	g Program	2
		3.2.1 3.2.2 3.2.3	Groundwater Surface Water Landfill Gas	3
	3.3	Pattern of	Groundwater Movement	3
	3.4	Horizonta	I Hydraulic Gradient	5
4.	Samp	oling/Monito	oring Program	7
	5.1	General		7
	5.2	Groundwa	ater Monitors	8
	5.3	Reasonat	ble Use Criteria	13
	5.4	Surface V	Vater Monitors	16
	5.5	Surface V	Vater Trigger Mechanism	18
	5.6	Landfill G	as Monitoring	19
6.	Conc	lusions and	dRecommendations	21
	6.1	Signature	S	22

Table Index

Table 3.1	2020 Water Level Summary (Shallow Monitors) 4
Table 3.2	2020 Water Level Summary (Bedrock Monitors) 4
Table 3.3	Hydraulic Gradient Monitoring Wells 6
Table 5.1	May, 2020 Groundwater Quality Summary – Shallow Wells9
Table 5.2	May, 2020 Groundwater Quality Summary – Deep Wells 10
Table 5.3	November 2020 Groundwater Quality Summary – Shallow Wells 11
Table 5.4	November 2020 Groundwater Quality Summary – Deep Wells 12
Table 5.5	Evaluation of Reasonable Use Criteria – May 2020 (Overburden and Shallow Bedrock Monitors)
Table 5.6	Evaluation of Reasonable Use Criteria – May 2020 (Bedrock Monitors)



Table 5.7	Evaluation of Reasonable Use Criteria – November 2020 (Overburden and Shallow Be Monitors)	
Table 5.8	Evaluation of Reasonable Use Criteria – November 2020 (Bedrock Monitors)	15
Table 5.9	2020 Surface Water field Measurements	16
Table 5.10	2020 Landfill Perimeter and Trigger Station Surface Water Quality Results	17
Table 5.11 2	2020 Gas Monitoring	20

Appendices

Appendix A	MECP Provisional Certificates of Approval and MECP Correspondence
Appendix B	Monitoring Well Details and Borehole Data
Appendix C	Established Monitoring Program and Sampling Protocol
Appendix D	Water Levels, Alkalinity, Chloride and Iron Graphs
Appendix E	2020 Water Quality Data (SGS)
Appendix F	Monitoring and Screening Checklist

Enclosures

Plate 1	Geologic Plan
Plate 2	Site Plan
Plate 3A	Plot Plan (Survey)
Plate 3B	Plot Plan (Property Boundary)
Plate 3C	Plot Plan (Monitoring Station Locations)
Plate 3D	Plot Plan (Shallow Groundwater Flow)
Plate 3E	Plot Plan (Bedrock Groundwater Flow)
Plate 4	2020 Field Monitoring Summary
Plate 5	2020 Water Level Monitoring Summary
Plate 6A	RUC Spring Summary
Plate 6B	RUC Fall Summary



1. Introduction

This report presents the results of the 2020 groundwater-monitoring program completed for the Stoney Lake Road Transfer Station in the Township of Douro-Dummer (formerly Township of Douro) in the County of Peterborough. The monitoring program was conducted in accordance with the scope of work as presented by our proposal dated January 15, 2009 as well as additional requirements outlined in the Ministry of the Environment, Conservation and Parks (MECP) review of AECOM Canada Ltd. "Stoney Lake Road Transfer Station, 2008 Annual Monitoring Report" and July 30, 2017 Memorandum.

2. Background

The Stoney Lake Road Transfer Station is situated along the north side of Stoney Lake Road (also known as County Road 6) 2.5km east of Highway 28. The Geologic Plan, Plate 1, illustrates the location of the landfill with respect to nearby roads and watercourses. The property is described as a 1.6 hectare (ha) refuse footprint situated within a 4.25 ha property in part of Lot 21, Concession 4 in the Township of Douro-Dummer.

The site is licensed under Amended Provisional Certificate of Approval (PC of A) No. A340901, issued in 2004, to receive municipal and solid waste, including large metal, brush, wood, tires, industrial, commercial and institutional waste, construction and demolition wastes. The site currently functions as a transfer station (Amended C of A 2007) and MECP Amendment dated March 5, 2013. A copy of the PC of A and its amendments is presented in Appendix A.

A MECP Memorandum dated July 30, 2015 provides commentary on the groundwater aspects of the 2013 monitoring program. Background data pertaining to the site was compiled prior to the commencement of the monitoring program in 2016. MECP comments were considered during the implementation of the 2020 sampling circuit.

Four (4) additional monitoring wells and two (2) landfill gas monitors (gas probes) were installed at the former landfill site in December 2014. Two (2) of the groundwater monitors replaced the background monitors while the two others were installed down gradient of the landfill in order to provide additional data. Well records for the monitors are included in Appendix B. The gas probes were advanced into the existing refuse. As indicated on the Well Records, a 0.3m thick clay layer was penetrated directly above the refuse that is interpreted to represent the cover material used for closure of the landfill.

Background data pertaining to the site was obtained from the AECOM Canada Ltd. (AECOM) 2008 report and the 2009 though to 2019 Geo-Logic Inc./GHD Reports. In general, the background data consisted of documents listed below:

1. Current PC of A issued by the MECP (Appendix A).



- 2. Excerpts from a report prepared by AECOM regarding details of the monitoring well construction and borehole records (Appendix B).
- 3. Monitoring program and sampling protocol established for the landfill site by the MECP Amended C of A No. A240901 dated September 24, 2003.
- 4. Reports prepared by AECOM dated 2007 and 2008 presenting the results of previous monitoring programs and Geo-Logic Inc./GHD 2009 through to 2019 reports.
- 5. MECP Memorandum by Mr. Greg Faaren, P.Geo. dated July 30, 2017.

3. Site Conditions

3.1 General Geology

The site is situated in an area within the physiographic region known as the Peterborough Drumlin Field (Chapman and Putnam, 1984). This region is characterized by northeast-to-southwest trending drumlin features. Bedrock underlying the site consists of limestone, with the minor shale of the Middle Ordovician Trenton-Black River Group.

Surface drainage at the site is southeast to towards the Galeburg Wetland. A minor tributary flows from the wetland into Sawers Creek, which eventually outlets into the Otonabee River.

3.2 Monitoring Program

3.2.1 Groundwater

In the past, sixteen (16) monitoring wells were utilized within the well monitoring program. Monitors TW-2-1, TW-2-2, TW-3-1, TW-3-2, TW-4-1, TW-4-2, TW-5-1 and TW-5-2 were installed within and adjacent to the refuse perimeter. Monitors TW-6-1, TW-6-2, TW-7-1 and TW-7-2, were installed near the down-gradient property boundary. Monitors TW-9-1 and TW-9-2 were installed south of Stoney Lake Road. Monitors TW-8-1 and TW-8-2 were installed up-gradient of the refuse footprint to serve as background monitors. Deeper bedrock monitors are designated as "-1" while shallower monitors are designated as "-2".

In late 2014, two new wells were installed to replace the background monitors, TW-8-1 (previously abandoned) and TW-8-2 (always dry). The new wells are identified as TW-8-1 (2014) and TW-8-2 (2014). Two new shallow down-gradient monitoring wells were installed east of the landfill. These monitors are identified as TW-10-2 and TW-11-2. The shallow monitors were completed at or near the bedrock/overburden interface.

In the past wells within the landfill are analyzed for the indicator list of Landfill Standards Guidelines (Schedule 5 Column 2) while the down-gradient wells were analyzed for the comprehensive list (Schedule 5 Column 1). The 2014 MECP memorandum indicated that all shallow wells should be analyzed for the parameters of Schedule 5 Column 3, the Comprehensive list for Surface water.



Monitoring wells TW-3-2 and TW-4-2 were reported dry in past monitoring programs and were confirmed dry in the 2019 monitoring circuits. Monitors TW-3-1 and 10-2 had too little water to sample in the fall monitoring program. Background monitor TW 8-2 was dry during 2019 fall circuit. It had been dry for the previous 2 years. Should it continue to be dry in 2021, it is recommended that a new overburden background monitor be established.

There are no residential wells included in the monitoring program. Installation information and construction particulars for the monitoring wells are presented in Appendix B. The locations of the monitors are depicted on the Plot Plan, Plate 3C.

3.2.2 Surface Water

The surface water monitoring component of the annual monitoring program uses four (4) stations. SW 3 is located near the southwest corner of the property and is considered a receiving area for a portion of the surface water runoff. SW 6 is located along the east side adjacent to TW6. SW 1 is located at the wetland culvert approximately 300m east along Stoney Lake Road. This station is considered to be the trigger sampling point to monitor the impact of the surface water flowing down-gradient and away from the landfill property. The MECP has acknowledged that SW-1 will comprise the primary downstream trigger location. SW 8 is located in the wetland area 200m north of Stoney Lake Road and 0.5km to the east of the landfill. SW-8 is considered to be the background surface water station. The surface water locations are depicted on the Plot Plan, Plate 3C.

3.2.3 Landfill Gas

The landfill gas monitoring network of groundwater monitors listed in section 3.2.1 (twice per year). The location of the groundwater monitors are depicted on the Plot Plan, Plate 3C. Two new landfill gas monitors were installed in December 2014. In addition, measurements of gas were conducted within the on-site buildings. The measurements did not yield any detectable concentrations within any of the buildings.

3.3 Pattern of Groundwater Movement

Groundwater level monitoring was conducted during the two sampling circuits in 2020. The water level data was acquired on May 27 and November 12, 2020. The measurements are presented on Plate 5 and summarized in Tables 3.1 and 3.2. Elevation data in the past was obtained from the AECOM 2007 monitoring report. After the installation of the new monitoring wells, Ontario Land Surveyors J.B. Fleguel Surveyors from Lakefield, Ontario was retained to establish new elevations for all wells. The results of the survey work are summarized on the Plot Plan, Plate 3A. These historical water levels have been updated to reflect the new elevations.

The shallow overburden groundwater monitoring data for 2020 is presented on Table 3.1. The direction of groundwater flow follows the general topography of the ground surface as illustrated on the Plot Plan, Plate 3D. Water levels are within the range reported in previous monitoring programs. Historical data from AECOM (2007-2008) are included in the report in Appendix D.



MONITOR	ELEVATION TOP OF CASING*	MONITOR WATER LEVEL ELEVATION (masi)				
NO.		May 27, 2020	November 12, 2020			
TW-2-2	245.16	241.61	240.33			
TW-5-2	241.40	238.30	237.71			
TW-6-2	240.35	238.28	237.66			
TW-7-2	239.86	237.72	237.55			
TW-8-2 (2014)	245.34	241.83	240.52			
TW-9-2	238.70	238.24	237.73			
TW-10-2	241.20	238.84	237.90			
TW-11-2	242.09	237.85	237.01			

Table 3.1 2020 Water Level Summary (Shallow Monitors)

Notes: All measurements are presented in metres. Monitor top of casing elevations provided by J.B. Fleguel Land Surveyors 2014.

The bedrock groundwater monitoring data for 2020 is presented on Table 3.2. Based on the data, the pattern of bedrock groundwater movement appears to be in a southerly direction following the general topography of the land surface as illustrated on the Plot Plan, Plate 3E. Historical data is included in Appendix D.

MONITOR	ELEVATION TOP OF CASING*	MONITOR WATER LEVEL ELEVATION (masi)				
NO.		May 27, 2020	November 12, 2020			
TW 2-1	245.05	239.03	237.94			
TW 3-1	244.84	239.55	238.19			
TW 4-1	245.74	238.54	237.82			
TW 5-1	241.40	238.25	237.69			
TW 6-1	240.57	238.27	237.61			
TW 7-1	245.37	238.21	237.65			
TW 8-1(2014)	239.66	239.12	238.01			
TW 9-1	238.53	238.24	237.73			

Table 3.2 2020 Water Level Summary (Bedrock Monitors)

Notes: All measurements are presented in metres. *Monitor top of casing elevations provided by J.B. Fleguel Land Surveyors.



3.4 Horizontal Hydraulic Gradient

Horizontal hydraulic gradient is the slope of the water table or potentiometric surface. It is the change in hydraulic head over the change in distance between the two monitoring wells or dh/dl. In mathematical terms, horizontal gradient is rise over run:

dh/dl = difference in head / horizontal distance between wells

= (h2 - h1) / L.

All well locations were recorded using a handheld "Garmin" GPS unit and plotted on the Plot Plan, Plate 3C. The distances between the wells were measured using MNR Property Maps distance calibrator. Water level elevation was obtained from Table 3.1.

Three gradients for the May and October 2020 data sets were calculated for the shallow overburden wells. The average horizontal gradient for the shallow wells was 13.7 m/km in the May and 11.1 m/km in the October. The horizontal gradient for the deeper overburden wells was 3.1 m/km in May and 1.1 m/km in October of 2019. The results are summarized in Table 3.3.



Table 3.3 Hydraulic Gradient Monitoring Wells

Monitoring Wells	May / November 2020	Groundwater Elevation (m)	Distance Between Wells (km)	Hydraulic Gradient (m/km)
Shallow Aquifer				
TW-2-2	May	241.61	0.199	16.7
TW-6-2		238.28		
TW-2-2	May	241.61	0.237	13.0
TW-5-2		238.53		
TW-2-2	May	241.61	0.371	11.5
TW-9-2		237.33		
Average-Shallow				13.7
Deeper Aquifer				
TW-2-1	May	239.03	0.199	3.8
TW-6-1		238.27		
TW-2-1	May	239.03	0.237	3.3
TW-5-1		238.25		
TW-2-1	May	239.03	0.371	2.1
TW-9-1		238.24		
Average - Deep				3.1
Shallow Aquifer				
TW-2-2	November	240.33	0.199	13.4
TW-6-2		237.66		
TW-2-2	November	240.33	0.237	11.5
TW-5-2		237.71		
TW-2-2	November	240.33	0.371	8.5
TW-9-2		237.17		
Average-Shallow				11.1
Deeper Aquifer				
TW-2-1	November	237.94	0.199	1.7
TW-6-1		237.61		
TW-2-1	November	237.94	0.237	1.1
TW-5-1		237.69		
TW-2-1	November	237.94	0.371	0.6
TW-9-1		237.73		
Average Deeper				1.1



4. Sampling/Monitoring Program

GHD followed the established sampling and monitoring protocol for the Stoney Lake Road Transfer Station. Details of this protocol are summarized in Appendix C. An overview of the protocol is presented as follows:

- 1. Fieldwork was carried out at ten (10) monitoring stations during the spring and fall season.
- 2. Four (4) surface water stations were sampled during the May monitoring circuit. Two stations were monitored in July. The other stations where dry. Two (2) station were sampled in November. The other stations were dry.
- 3. Methane and hydrogen sulphide gas generation was measured at each well using a 4 gas meter during sampling periods as well as the two newly installed monitoring stations and the on-site buildings.
- 4. Water levels were recorded for each monitor prior to well purging.
- 5. Three to five measured casing volumes were then removed from each monitor in order to ensure that representative groundwater samples were obtained.
- 6. In-situ chemical analyses were carried out during the purging operation in order to determine a stabilized water quality condition. The in-situ testing included temperature, conductivity, and pH.
- 7. After the purging operation, representative samples of groundwater were collected in proper containers with appropriate preservatives where needed.
- 8. The water samples were then delivered to SGS Laboratories for detailed chemical analysis.

5. Water Quality Data

5.1 General

Representative groundwater samples from each of the monitors were subjected to chemical testing for specified parameters. The bedrock monitoring wells located within the former landfill area were tested for the indicator list of parameters listed in Schedule 5 Column 2 of the Landfill Standards Guidelines. The remaining bedrock monitoring wells were tested for the comprehensive list of parameters listed in Schedule 5 Column 1 of the Landfill Standards Guidelines. Shallow wells were analyzed for the parameters of Schedule 5 Column 3 (comprehensive surface water list) of the Landfill Standards Guidelines.

In addition, samples from TW-2-2 and TW-6-2 were analyzed for volatile organic compounds (VOCs).

The surface water stations were analyzed for the parameters listed in Column 3 of Schedule 5 of the Landfill Standards Guideline (Comprehensive List for Surface Water).



5.2 Groundwater Monitors

The sampled monitors are categorized as: up-gradient shallow background monitor TW-8-2(2014) and background bedrock monitor TW-8-1 (2014); landfill monitors (TW-2, TW-3 and TW-4); and down-gradient monitors (TW-5, TW-6, TW-7, TW-9, TW-10 and TW-11). Monitors TW-5, TW-6, and TW-11 are directly adjacent to the refuse area. As in past years, monitors in the refuse area or directly adjacent to it reported the majority of values with exceedances compared to the Ontario Drinking Water Standards (ODWS) with the exception of TW 2-1 and TW 4-1 which met all parameters during both circuits. Down-gradient monitoring wells TW-7-1, TW-9-1 and 9-2 yielded samples that met the ODWS criteria for both circuits.

Parameters that reported values above the ODWS in one or both sampling circuits included Iron Alkalinity, Total Dissolved Solids (TDS), Sulphate, Ammonia, Manganese, Boron, Chloride and Dissolved Organic Carbon (DOC). In general, these results are similar in concentration than from past monitoring programs. Future monitoring programs should continue to monitor these parameters to evaluate the potential for environmental concern.

Down-gradient shallow and deep wells were also compared to Provincial Water Quality Objectives (PWQO). The exceedances were similar to the parameters previously listed as exceeding the ODWS. Future monitoring programs should continue to monitor these parameters to evaluate the potential for environmental concern. The chemical results from the monitoring wells where samples were obtained have been summarized in Table 5.1 - 5.4. The data is presented with the ODWS for comparison purposes. The certificates of analysis are included in Appendix E. chemical comparison graphs are presented in Appendix D.



PARAMETERS	тw	тw	тw	тw	TW	тw	тw	Background	ODWS	PWQO
	2-2	5-2	6-2	7-2	9-2	10-2	11-2	TW 8-2		
May 27, 2020										
BOD	< 4	< 4	< 4	< 4	4	6	6			
TSS	25	246	15	254	3200	508	854			
Alkalinity	238	352	361	341	237	575	222	236	30-500	
рН	7.91	7.79	7.97	7.53	8.02	7.02	7.80	8.00	6.5-8.5	6.5-8.5
Conductivity	447	2880	783	1560	472	989	439	424		
TDS	226	3100	454	1230	243	563	246	234	500	
COD	< 8	25	16	20	14	31	< 8	< 8		
Phosphorus	< 0.03	< 0.03	0.04	0.25	0.30	0.11	0.27	0.22		
TKN	< 0.5	0.9	1.6	< 0.5	< 0.5	21.6	< 0.5	< 0.5		
Ammonia	< 0.1	< 0.1	1.3	0.1	0.1	21.8	< 0.1	< 0.1		**3.3
Phenolics	< 0.001	0.004	0.001	0.005	< 0.001	0.005	0.002	< 0.002		0.005
Sulphate	5	1600	49	470	15	13	5	4	500	
Chloride	1	140	24	130	4	19	2	2	250	
Nitrite	< 0.03	< 0.03	< 0.03	< 0.03	< 0.03	< 0.03	< 0.03	< 0.03	1.0	
Nitrate	0.69	5.76	0.17	< 0.06	0.07	< 0.06	2.38	1.08	10	
Mercury	< 0.01	< 0.01	< 0.01	< 0.01	< 0.01	< 0.01	< 0.01	< 0.01		
Arsenic	<0.0002	0.0002	<0.0002	0.0003	<0.0002	0.0003	<0.0002	< 0.0002	0.002	0.05
Barium	0.0255	0.0246	0.157	0.0553	0.205	0.193	0.0784	0.112	200	
Boron	0.013	6.11	0.217	1.25	0.008	0.328	0.035	0.020	1.0	0.2
Calcium	76.4	353	140	257	88.3	179	100	102		
Cadmium	<0.0000 03	0.00000 7	0.00000 4	<0.0000 03	0.00000 5	0.00000 9	<0.0000 03	<0.00003	0.005	0.0002
Chromium	<0.00008	0.00030	0.00011	<0.0008	0.00010	0.00030	<0.00008	0.00015	0.05	
Cooper	0.0006	0.005	0.0012	0.0012	0.0009	0.0005	0.0008	0.0005	1.0	0.005
Iron	< 0.007	< 0.007	< 0.007	0.093	< 0.007	1.38	< 0.007	< 0.007	0.3	0.3
Potassium	0.488	1.47	9.65	2.43	0.757	16.7	1.20	1.04		
Magnesium	1.90	122	12.0	30.5	2.99	13.0	1.98	4.87		
Manganese	0.00016	0.0160	0.0747	0.754	0.00032	2.96	0.00143	0.00005	0.05	
Sodium	1.58	120	20.6	108	3.01	22.2	3.10	8.16	200	
Lead	<0.00001	0.00003	<0.00001	<0.00001	0.00002	0.00002	0.00002	< 0.00001	0.01	0.005
Zinc	< 0.002	0.002	0.002	< 0.002	0.004	0.007	< 0.002	< 0.002	5	0.02

Table 5.1 May, 2020 Groundwater Quality Summary - Shallow Wells

All results in mg/L with the exception of Conductivity (uS/cm) and pH. <0 Highlighted indicates an exceedance of the ODWS (Ontario Drinking Water Standards and/ or PWQO (Provincial water Quality Objectives).

** Ammonia value based on 7.5 pH at 10° Celsius



		Stony Lake Road Landfill Site Monitors									
PARAMETERS	TW	ТW	ТW	TW	TW	TW	TW	Background	ODWS	PWQO	
	2-1	3-1	4-1	5-1	6-1	7-1	9-1	TW-8-1			
May 27, 2020											
Alkalinity	218	395	233	435	266	229	241	409	30-500		
pН	7.95	7.50	7.80	7.18	7.85	8.02	8.10	8.02	6.5-8.5	6.5-8.5	
Conductivity	429	771	459	2620	530	501	564	455			
TDS	254	366	257	2350	300	240	343	254	500		
COD	< 8	104	< 8	43	< 8	< 8	12	8			
Phosphorus	< 0.03	0.66	0.04	< 0.03	0.03	0.04	0.10	0.80			
TKN					< 0.5	< 0.5	< 0.5	< 0.5			
Ammonia	< 0.1	18.3	< 0.1	1.0	< 0.1	< 0.1	< 0.1	< 0.1		3.3**	
Phenolics					< 0.002	< 0.002	0.004	< 0.002		0.005	
Sulphate	3	4	6	1100	10	11	22	4	500		
Chloride	2	14	2	230	5	13	17	2	250		
Nitrite					< 0.03	< 0.03	< 0.03	< 0.03	1.0		
Nitrate	0.57	0.06	4.40	< 0.06	3.43	< 0.06	< 0.06	0.71	10		
DOC	1	7	1	16	2	2	2	1	5	6	
Mercury					< 0.01	< 0.01	< 0.01	< 0.01			
Arsenic	<0.0002	0.0005	<0.0002	0.0003	<0.0002	<0.0002	< 0.0002	< 0.0002	0.002	0.05	
Barium	0.0158	0.142	0.0162	0.0428	0.103	0.158	0.112	0.0372	200		
Boron	0.036	0.171	0.013	2.33	0.029	0.024	0.020	0.008	1.0	0.2	
Calcium	82.9	114	93.1	533	105	91.4	102	86.8			
Cadmium	<0.000 003	<0.000 003	<0.000 003	<0.000 003	<0.000 003	0.0000 26	<0.0000 03	<0.00000 3	0.005	0.0002	
Chromium	0.00028	0.00041	0.00022	0.00033	0.00017	0.00019	0.00015	0.00016	0.05		
Cooper	0.0006	0.0005	0.0006	0.0028	0.0009	0.0017	0.0005	0.0008	1.0	0.005	
Iron	< 0.007	0.923	< 0.007	4.16	0.013	< 0.007	< 0.007	< 0.007	0.3	0.3	
Potassium	0.628	13.9	0.765	6.23	2.28	1.24	1.04	0.616			
Magnesium	1.85	10.3	1.62	77.8	3.68	4.60	4.87	2.16			
Manganese	0.00002	0.525	0.00057	1.18	0.00371	0.00028	0.00005	0.00067	0.05		
Sodium	2.02	15.7	2.42	251	5.74	9.33	8.16	1.77	200		
Lead	0.00002	0.00005	0.00003	0.00007	0.00005	0.00001	<0.00001	0.00001	0.01	0.005	
Zinc	0.002	0.002	0.002	0.002	0.005	0.005	< 0.002	0.039	5.0	0.03	

Table 5.2 May, 2020 Groundwater Quality Summary - Deep Wells

All results in mg/L with the exception of Conductivity (uS/cm) and pH. <u>Highlighted</u> indicates an exceedance of the ODWS (Ontario Drinking Water Standards and/ ** Ammonia value based on 7.5 pH at 10° Celsius



		Stony Lake Road Landfill Site Monitors									
PARAMETERS	TW 2-2	TW 5-2	TW 6-2	TW 7-2	TW 9-2	TW 10-2	TW 11-2	Background TW 8-2	ODWS	PWQO	
November 12, 2020											
BOD	8	5	< 4	< 4	< 4	11	12	< 4			
TSS	17	83	20	200	341	802	654	1350			
Alkalinity	594	429	446	348	531	637	543	1080	30-500		
рН	7.23	7.53	7.74	7.61	7.86	7.55	7.42	7.69	6.5-8.5	6.5-8.5	
Conductivity	1380	4180	1110	1610	478	1190	1280	523			
TDS	1040	4070	757	1200	303	694	746	397	500		
COD	48	47	14	14	13	44	39	9			
Phosphorus	< 0.03	0.04	< 0.03	0.15	0.29	0.19	0.14	0.77			
TKN	< 0.5	1.4	1.8	0.7	< 0.5	19.9	23.6	< 0.5			
Ammonia	< 0.1	< 0.1	1.6	0.1	0.2	16.2	21.7	< 0.1		**3.3	
Phenolics	< 0.001	< 0.001	< 0.001	< 0.001	< 0.001	0.001	< 0.001	< 0.001		0.005	
Sulphate	220	2300	98	410	24	83	69	7	500		
Chloride	16	250	53	140	5	18	62	3	250		
Nitrite	< 0.03	< 0.03	0.07	< 0.03	0.03	0.25	0.04	< 0.03	1.0		
Nitrate	< 0.06	7.25	0.08	< 0.06	0.21	3.41	1.06	1.18	10		
Mercury	< 0.01	< 0.01	< 0.01	< 0.01	< 0.01	< 0.01	< 0.01	< 0.01			
Arsenic	0.0017	0.0008	0.0004	0.0010	0.0002	0.0004	0.0006	0.0003	0.002	0.05	
Barium	0.116	0.0335	0.241	0.0962	0.205	0.279	0.272	0.0436	200		
Boron	0.389	8.95	0.361	1.39	0.058	0.393	0.336	0.093	1.0	0.2	
Calcium	334	618	218	244	108	241	176	128			
Cadmium	0.00001 2	0.00000 9	0.00001 4	0.00000 3	<0.0000 03	0.00003 8	0.00000 5	<0.0000 03	0.005	0.0002	
Chromium	0.00010	0.00021	<0.000 08	0.00014	<0.000 08	0.00016	0.00022	<0.000 08	0.05		
Cooper	0.0009	0.0105	0.0024	0.0007	0.0005	0.0028	0.0008	0.0013	1.0	0.005	
Iron	3.36	0.021	0.018	1.52	0.023	0.840	5.23	< 0.007	0.3	0.3	
Potassium	1.48	2.60	5.99	2.80	0.941	19.0	20.5	1.18			
Magnesium	16.1	230	12.6	26.8	3.67	13.4	19.1	3.05			
Manganese	2.14	0.0228	0.781	1.66	0.0258	1.25	0.652	0.00167	0.05		
Sodium	18.9	213	37.8	114	3.38	24.2	39.0	2.39	200		
Lead	0.00002	0.00009	0.00003	0.00006	0.00001	0.00002	0.00001	0.00002	0.01	0.005	
Zinc	0.003	0.003	< 0.002	0.003	< 0.002	0.005	< 0.002	0.004	5.0	0.03	

Table 5.3 November 2020 Groundwater Quality Summary - Shallow Wells

All results in mg/L with the exception of Conductivity (uS/cm) and pH. Highlighted indicates an exceedance of the ODWS (Ontario Drinking Water Standards and/ or PWQO (Provincial water Quality Objectives).

** Ammonia value based on 7.5 pH at 100 Celsius

		Stony Lake Road Landfill Site Monitors									
PARAMETERS	TW	TW	TW	TW	TW	TW	TW	Background	ODWS	PWQO	
	2-1	3-1	4-1	5-1	6-1	7-1	9-1	TW-8-1			
November 12 2020											
Alkalinity	258	Dry	271	412	454	224	235	268	30-500		
рН	7.72		7.67	7.21	7.47	7.82	7.77	7.85	6.5-8.5	6.5-8.5	
Conductivity	499		559	2780	977	487	511	483			
TDS	300		380	2560	609	283	300	283	500		
COD	< 8		< 8	39	14	< 8	< 8	< 8			
Phosphorus					< 0.03	< 0.03	< 0.03	0.23			
TKN					5.4	< 0.5	< 0.5	< 0.5			
Ammonia	<0.1		< 0.1	0.8	4.5	< 0.1	< 0.1	< 0.1		3.3**	
Phenolics					<0.002	< 0.002	<0.002	< 0.002		0.005	
Sulphate	8		15	1200	80	19	24	9	500		
Chloride	7		7	190	34	12	17	7	250		
Nitrite					0.44	< 0.03	< 0.03	< 0.03	1.0		
Nitrate	2.68		3.89	< 0.06	0.98	0.10	0.14	2.00	10		
DOC	2		2	12	5	2	2	1	5	6	
Mercury					< 0.01	< 0.01	< 0.01	< 0.01			
Arsenic	<0.002		<0.002	<0.002	<0.0002	< 0.0002	<0.0002	< 0.0002	0.002	0.05	
Barium	0.0283		0.0300	0.0302	0.279	0.165	0.118	0.0603	200		
Boron	0.023		< 0.002	1.57	0.091	0.009	0.013	< 0.002	1.0	0.2	
Calcium	105		114	482	178	97.3	104	106			
Cadmium	<0.000 003		<0.000 003	<0.000 003	0.0000 26	<0.000 003	0.0000 04	<0.00000 3	0.005	0.0002	
Chromium	0.00021		0.00014	0.00025	0.00017	0.00008	0.00014	0.00014	0.05		
Cooper	0.0008		0.0008	0.0006	0.0009	0.0016	0.0010	0.0008	1.0	0.005	
Iron	0.017		0.021	3.48	0.132	0.024	0.044	0.010	0.3	0.3	
Potassium					7.72	1.27	1.22	1.70			
Magnesium	1.76		2.49	52.1	9.08	4.07	4.56	2.36			
Manganese	0.00026		0.00183	0.547	1.21	0.0058	0.0275	0.00357	0.05		
Sodium	4.60		3.20	85.4	21.0	7.34	7.42	3.06	200		
Lead	0.00005		0.00007	0.00006	0.00010	0.00011	0.00005	0.00010	0.01	0.005	
Zinc	< 0.002		< 0.002	< 0.002	< 0.002	0.004	0.002	< 0.002	5.0	0.03	

Table 5.4 November 2020 Groundwater Quality Summary - Deep Wells

All results in mg/L with the exception of Conductivity (uS/cm) and pH.

Highlighted indicates an exceedance of the ODWS (Ontario Drinking Water Standards) and/ or PWQO.

** Ammonia value based on 7.5 pH at 100 Celsius

In accordance with the PC of A (September 24, 2003), monitors TW-2-2 and TW-6-2 were sampled for VOC analysis. All parameters tested were reported with values below their respective detection limits in both the spring and fall. Monitors that were analyzed for Column 1 parameters reported values below their respective detection limits in both the spring and fall. All values were within the ODWS.



This should be closely monitored to see if there is a reoccurrence in the 2019 monitoring program. The certificates of analysis are included in Appendix E.

5.3 Reasonable Use Criteria

At the request of the MECP, the transfer station was assessed for its conformance with Guideline B-7 as a reasonable use criteria (RUC) assessment. This monitoring report presents estimated criteria for significant contaminant indicators. The criteria establish the maximum acceptable concentrations of various parameters at the property boundary permitted by MECP Procedure B-7-1. An evaluation of the RUC criteria was conducted using the 2020 data. The criterion is based on the following equation.

X = B + F (W - B)

where: X = maximum acceptable concentration at property boundary

- B = background concentration of parameter
- F = factor of 0.5 for aesthetic parameter and 0.25 for health related parameter
- W = ODWS value for each particular parameter

The RUC was applied to leachate parameters. Water quality for the monitors utilized the chemical results from the shallow overburden / shallow bedrock monitors at stations at the down-gradient locations (TW-6-2, TW-7-2, TW-9-2, TW-10-2 and TW-11-2) and the deeper bedrock monitoring stations (TW-6-1, TW-7-1 and TW-9-1). Background monitor TW-8-1 and TW-8-2 were established as the background monitors as they are located the farthest up-gradient of the site and the shallow groundwater movement has been established to flow away from this location. The RUC calculations for the site are presented in Tables 5.5 to 5.8.



Parameter	ODWS	TW-8-2		М	onitoring W	ells		Calculated
(mg/L)	(MAC or IMAC)	May 2020			TW-9-2	TW-10-2	TW-11-2	RUP (mg/L)*
Alkalinity	500	236	361	341	237	575	222	368.00
Barium	1	0.0219	0.157	0.0553	0.205	0.193	0.0784	0.51
Boron	5	0.006	0.217	1.25	0.008	0.328	0.035	2.50
Chloride	250	2	24	130	4	19	2	126.00
Iron	0.3	0.007	< 0.007	0.093	< 0.007	1.38	< 0.007	0.15
Manganese	0.05	0.00013	0.0747	0.754	0.00032	2.96	0.00143	0.03
TDS	500	234	454	1230	243	563	246	367.00
Nitrate	10	1.08	0.17	< 0.06	0.07	< 0.06	2.38	5.54
Sodium	200	1.61	20.6	108	3.01	22.2	3.10	100.81
Sulphate	500	0.002	49	470	15	13	5	250.00

Table 5.5 Evaluation of Reasonable Use Criteria - May 2020 (Overburden and Shallow Bedrock Monitors)

*RUC is calculated as background+Fx(ODWS-TW-8) where F=0.5 for aesthetic parameter and 0.25 for health related parameter. All results in mg/L with the exception of Conductivity (uS/cm) and pH. Highlighted indicates an exceedance.

Parameter	ODWS	TW-8-1		Monitoring Wells		Calculated
(mg/L)	(MAC or IMAC)			TW-7-1	TW-9-1	RUP (mg/L)*
Alkalinity	500	409	266	229	241	454.50
Barium	1	0.0372	0.103	0.158	0.112	0.52
Boron	5	0.008	0.029	0.024	0.020	2.50
Chloride	250	4	5	13	17	127.00
Iron	0.3	0.007	0.013	0.007	0.007	0.15
Manganese	0.05	2.16	0.00371	0.00028	0.00005	1.11
TDS	500	455	300	240	343	477.50
Nitrate	10	0.71	3.43	0.06	0.06	5.36
Sodium	200	1.77	5.74	9.33	8.16	100.89
Sulphate	500	0.002	0.002	0.002	0.004	250.00

Table 5.6 Evaluation of Reasonable Use Criteria - May 2020 (Bedrock Monitors)

*RUC is calculated as background+Fx(ODWS-TW-8) where F=0.5 for aesthetic parameter and 0.25 for health related parameter. All results in mg/L with the exception of Conductivity (uS/cm) and pH. Highlighted indicates an exceedance.



Parameter	ODWS	TW-8-2		М	onitoring W	ells		Calculated
(mg/L)	(MAC or IMAC)	Nov. 2020	TW-6-2	TW-7-2	TW-9-2	TW-10-2	TW-11-2	RUP (mg/L)*
Alkalinity	500	1080	446	348	531	637	543	790
Barium	1	0.0436	0.24	0.10	0.21	0.28	0.27	0.51
Boron	5	0.093	0.36	1.39	0.06	0.39	0.34	2.51
Chloride	250	3	53.00	140.00	5.00	18.00	62.00	126.00
Iron	0.3	0.007	0.02	1.52	0.02	0.84	5.23	0.16
Manganese	0.05	0.00167	0.78	1.66	0.03	1.25	0.65	0.03
TDS	500	397	757.00	1200.00	303.00	694.00	746.00	367.00
Nitrate	10	1.18	0.08	< 0.06	0.21	3.41	1.06	5.31
Sodium	200	2.39	37.80	114.00	3.38	24.20	39.00	101.43
Sulphate	500	7	98.00	410.00	24.00	83.00	69.00	254.00

Table 5.7 Evaluation of Reasonable Use Criteria - November 2020 (Overburden and Shallow Bedrock Monitors)

*RUC is calculated as background+Fx(ODWS-TW-8) where F=0.5 for aesthetic parameter and 0.25 for health related parameter. All results in mg/L with the exception of Conductivity (uS/cm) and pH. Highlighted indicates an exceedance.

Parameter	ODWS	TW-8-1		Monitoring Wells		Calculated RUP (mg/L)*	
(mg/L)	(MAC or IMAC)	November 2020	TW-6-1	TW-7-1	TW-9-1		
Alkalinity	500	268	454	224	235.00	373.50	
Barium	1	0.0603	0.279	0.165	0.12	0.53	
Boron	5	0.002	0.091	0.009	0.01	2.51	
Chloride	250	7	34	12	17.00	128.50	
Iron	0.3	0.01	0.132	0.024	0.04	0.68	
Manganese	0.05	0.00357	1.21	0.0058	0.03	0.07	
TDS	500	283	609	283	300.00	398.50	
Nitrate	10	2	0.98	0.1	0.14	5.61	
Sodium	200	3.06	21	7.34	7.42	101.67	
Sulphate	500	9	80	19	24.00	253.50	

Table 5.8 Evaluation of Reasonable Use Criteria - November 2020 (Bedrock Monitors)

*RUC is calculated as background+Fx(ODWS-TW-8) where F=0.5 for aesthetic parameter and 0.25 for health related parameter. All results in mg/L with the exception of Conductivity (uS/cm) and pH. <u>Highlighted</u> indicates an exceedance.

The shallow monitors yielded results that exceeded the RUC criteria in monitors TW-6-2, 7-2, 10-2 and TW 11-2 for parameters including Alkalinity, Chloride, Iron, TDS and Manganese. This is similar to previous years. Sodium and sulphate exceed for TW 7-2. This well is located adjacent to the roadway and is inferred to be caused by road salting. It is interpreted that the organics associated with the existing wetland that abuts the east and southern property limits is impacting the water quality at locations down-gradient of the refuse area.



In addition, it is unclear if the farming operations that border the property to the north and west are contributing to the adverse water quality. Nevertheless, it is recommended that the existing monitoring program be continued in order to evaluate if off-site impacts are occurring.

The deeper monitors yielded groundwater samples with an RUC exceedance limited to 6-1 for TDS, Alkalinity and Manganese in the fall. TW 6-1 has in the past reported exceedances of the RUC. Background monitor TW 8-1 exceeded for manganese in the fall. The data suggests that the existing refuse is having a minimal impact on the deeper bedrock aquifer complex.

5.4 Surface Water Monitors

Surface water samples were collected during spring, summer and fall sampling periods. In-field measurements were taken at the surface water station as presented in Table 5.9. SW-6 was dry during all sampling circuits while SW-3 was dry in July and November. SW-8 was dry in July. The certificates of analysis are included in Appendix E.

Parameter	Field Measurement									
	SW-1			SW-3	SW-6	SW-8				
	May	July	Nov	May	May	May	July	Nov		
Temperature (°C)	20.5	25.7	6.9	20.2	18.8	19.4	29.0	5.3		
рН	7.60	7.84	8.80	4.42	7.17	7.69	7.95	8.91		
Conductivity (us/cm)	414	550	321	817	754	380	459	248		
Dissolved Oxygen (mg/L)	6.01	4.66	6.21	6.04	6.67	6.69	9.03	9.65		
ORP	25	120	210	60	-1.6	73	115	208		

Table 5.9 2020 Surface Water field Measurements

Surface water quality at the landfill perimeter stations SW 3 and SW-6 as well as trigger station SW 1 were compared to the PWQO to assess the landfill compliance. The MECP "Monitoring and Reporting for Waste Disposal Sites Groundwater and Surface Water – Technical Guidance Document" (November 2010) indicates assessments should compare values to those on Table A and B of the document. The values on these charts are obtained from the Aquatic Protection Value (APV) and the Canadian Water Quality Objective (CWQO).

The surface water samples were submitted for analysis of Schedule 5 Column 3 of the Landfill Standards Guideline (Comprehensive List for Surface Water). The results of the analysis are included in Appendix E and the data are summarized in Table 5.10.



Parameters	Surface Water Locations										
		SW-1		SW-3	SW-6		SW-8		APV	CWQO	PWQO
	May	July	Nov	May	May	May	July	Nov.			
BOD	< 4	4	< 4	4	6	< 4	< 4	< 4			
TSS	< 2	7	12	10	6	4	137	23			
Alkalinity (mg/L)	205	295	218	260	366	179	256	202			
рН	7.94	7.66	7.67	7.88	8.01	7.93	7.94	7.87		6.0-9.0	6.5-8.5
Conductivity	424	529	454	814	743	379	424	421			
TDS	283	363	283	540	451	243	306	291			
COD	22	38	27	32	26	19	40	36			
TKN	< 0.5	0.8	< 0.5	< 0.5	3.4	< 0.5	< 0.5	< 0.5			
Ammonia	< 0.1	< 0.1	< 0.1	< 0.1	2.2	< 0.1	< 0.1	< 0.1			
Phenolics	0.003	<0.001	<0.001	0.009	0.011		<0.001	<0.001	0.04**	0.004	0.005
Sulphate	< 2	< 2	4	93	36	< 2	< 2	3			
Chloride	22	9	19	76	17	19	3	15	180	128	
Nitrite	< 0.03	< 0.03	< 0.03	< 0.03	0.07	< 0.03	< 0.03	< 0.03		0.06	
Nitrate	< 0.06	< 0.06	< 0.06	< 0.06	0.15	< 0.06	0.13	< 0.06		2.9	
Mercury	< 0.01	< 0.01	< 0.01	< 0.01	0.01	< 0.01	< 0.01	< 0.01	0.26		
Arsenic	0.0005	0.0011	0.0005	0.0004	0.0007	0.0004	0.0012	0.0008	0.150	0.0005	
Barium	0.0770	0.119	0.0699	0.0563	0.131	0.0720	0.109	0.0900	2.30		
Boron	0.015	0.026	0.014	0.371	0.226	0.020	0.015	0.012	3.55	1.50	0.2
Calcium	74.5	132	104	122	128	69.8	105	98.0			
Cadmium	0.0000 03	<0.000 003	<0.00 0003	0.0000 11	0.0000 13	<0.000 003	<0.000 003	0.0000 98	0.00021	0.000017	0.0005
Chromium	0.0003 0	<0.000 08	<0.00 008	0.0004 3	0.0008 5	0.0001 7	<0.000 08	0.0008 8	0.064		
Copper	0.0004	0.0007	0.0005	0.0008	0.0010	0.0002	0.0005	0.0024	0.0069		0.005
Iron (mg/L)	0.034	0.934	0.119	0.177	0.562	0.072	0.345	0.749	1.00*	0.3	0.3
Potassium	0.989	0.688	0.553	3.27	11.8	0.550	0.202	0.873			
Magnesium	2.38	3.39	2.81	10.6	11.6	2.18	2.96	2.87			
Manganese	0.0533	0.826	0.0347	0.104	0.634	0.0453	0.236	0.0789			
Sodium	13.4	8.41	10.2	44.7	22.5	10.4	3.50	8.48			
Phosphorus	< 0.5	0.061	<0.003	< 0.5	3.4	< 0.5	0.038	0.106			3.3
Lead	0.0000 2	<0.000 01	0.000 09	0.0001 7	0.0002 6	<0.000 01	0.0000 6	0.0032 3	0.02		0.005
Zinc	0.003	<0.002	0.002	0.003	0.003	< 0.002	0.004		0.089	0.03	0.02

Table 5.10 2020 Landfill Perimeter and Trigger Station Surface Water Quality Results

Highlighted indicates exceedance of PWQO, * USA EPA Criterion, ** Lowest observed effect criterion All results in mg/L with the exception of Conductivity (uS/cm) and pH.

PWQO=Provincial Water Quality Objective, CWQO=Canadian Water Quality Objective, APV=Aquatic Protection Value.

Trigger location SW 1 experienced an exceedance of the PWQO for iron in the July sampling period but not in May or November. Both times the background monitor SW-8 also exceeded the PWQO. Iron should be monitored during the 2021 program to see if a trend is developing.



5.5 Surface Water Trigger Mechanism

As in past reports, the surface water trigger criteria at SW-1 should comprise those listed in Table 5.10. An exceedance for any listed parameter at SW-1 should be defined as the numerical elevation of an analytical value above the trigger concentration calculated from the 75th percentile at the background station SW 8.

Three consecutive annual exceedances for any sampled parameters at SW-1 that is considered to be caused by the Stoney Lake Road Transfer Station should trigger the preparation of a contingency plan to be submitted to the MECP after the receipt of the third consecutive exceedance analysis. This should continue to be reviewed on an annual basis. The contingency plan is based on a three tier system as outlined below.

Tier 1- Alert: This is an alert level monitoring mode. If a parameter exceeds the PWQO for 3 consecutive sampling events, then the Tier 2 trigger monitoring mode would be initiated.

Tier 2- Confirmation: This mode includes increased monitoring which includes: increased sampling frequency; a confirmation of the exceedance; and a discussion with the concerned parties. Samples would be required to be taken monthly for 3 months from the background location and the location where the exceedance(s) occurred. The tier 2 monitoring is conducted to provide an assessment of whether an observed exceedance of the trigger is in fact due to landfill impact as a whole, or whether the exceedance of the trigger is partly or wholly explained by other factors. This will be achieved by considering trends in the trigger parameter concentrations at the trigger location in the context of:

- Trigger parameter concentrations at non-trigger locations, i.e. other sampling locations; and
- Non-trigger leachate indicator parameter concentrations at trigger and non-trigger locations.

If the exceedance is confirmed, discussions will be held with the municipality and the MECP to decide whether implementation of remedial measures is warranted. This meeting should take place within 6 months from the activation of the tier 2 trigger. The discussions will define the optimum course of action and review the remedial measures alternatives available to the municipality at that time.

The course of action should be commenced by the initiation of a detailed surface water/biological study to determine if the trigger exceedances caused acceptable or unacceptable quality/biological impacts on the receiving watercourse. The plan should provide recommendations for: 1) the site closure or continued operation with the design/construction of appropriate engineered facilities (such as leachate collection and treatment works, surface water drainage control, low permeability soil and geotextile capping on the refuse footprint); 2) the timing for the installation of the recommended facilities; and 3) the subsequent quality monitoring to confirm the acceptable water conditions. If acceptable impact is demonstrated by the surface water/biological study, the MECP would be requested to support the continuance of the routine sampling without mitigation regarding the specific trigger exceedance.



If however, unacceptable impact is demonstrated by the surface water/biological study, the implementation of the remedial plan should commence shortly after the receipt of the next exceedance analysis for the trigger parameter during any routine sampling survey.

Tier 3- Compliance: This mode initiates the implementation of the remedial measures and assesses the effectiveness of the implemented contingency works. The scope of the monitoring will be established following the remedial measures proposed to be undertaken.

SW-1 experienced an exceedance for iron and phenolics in the Sep. sampling. The spring and fall result did not experience an exceedance, therefore the surface water trigger criteria was not triggered. The background monitor also exceeded for phenolics and iron in the Sep. sampling. It is our professional opinion that the iron and phenolics exceedances are not related to the Stoney Lake Road Transfer Station and should not be considered as part of the trigger mechanism.

It is our opinion that the trigger mechanism was not exceeded during the 2020 monitoring period.

5.6 Landfill Gas Monitoring

Landfill gas monitoring was conducted in May and October, at each monitoring well location using a 4 gas meter for methane and hydrogen sulphide. Hydrogen sulphide was also measured but none was detected in any of the wells or monitors. Methane was detected in TW-4-2 during the fall circuit but not in the spring. The level of methane detected ranged from 55-71% by volume. The results of the monitoring are included in Table 5.11. New Methane gas probes were inserted into the landfill in December of 2015 within the refuse area above the water table. Readings for the probes ranged from 10 to 40%. Methane monitoring was also conducted at the on-site buildings. No methane gas was measured in any of the buildings.



Table	5.11	2020	Gas	Monitoring
-------	------	------	-----	------------

	Stoney Lake Road Trar	nsfer Station Monitors
Monitor ID	May 2020	November 2020
	(% by volume)	(% by volume)
TW-2-1	0	0
TW-2-2	0	0
TW-3-1	4	0
TW-3-2	0	0
TW-4-1	9	4
TW-4-2	55	71
TW-5-1	0	0
TW-5-2	0	0
TW-6-1	0	0
TW-6-2	0	0
TW-7-1	0	0
TW-7-2	0	0
TW 8-1 2014	0	0
TW-8-2 2014	0	0
TW-9-1	0	0
TW-9-2	0	0
TW-10-2	0	0
TW-11-2	5	0
GP-1	10	50
GP-2	35	45
Office	0	0
Sorting Building	0	0

*Monitoring wells are screened at water table. Gas Probes (GP) are screened in the refuse area above the water table

The concentration limits specified in the C of A and MECP Regulations are:

- less than 2.5 percent methane gas in the subsurface at the property boundary,
- less than 1.0 percent methane in an on-site building, or its foundation, and
- less than 0.05 percent methane (i.e. not present) in a building, or its foundation, which is located off-site.

These detected levels are below the MECP guideline criteria.



6. Conclusions and Recommendations

This report presents the results of the 2020 groundwater monitoring program completed at the Stoney Lake Road Transfer Station in the Township of Douro-Dummer. It is our professional opinion that the groundwater level and chemical data do not indicate a significant anomaly from the results from previous years. Chloride levels in the refuse monitors at MW-2 and MW-5 that had been trending upwards appear to be leveling off or trending downwards. Chloride should continue to be monitored to see if a trend is developing.

The majority of the parameters are within their acceptable limits with a few exceedances in the monitors located adjacent to the refuse area as determined by MECP Policy B-7.

Future monitoring programs should consider the following recommendations.

- 1. The monitoring wells located within the former landfill area should continue to be tested for the indicator list of parameters listed in Schedule 5 Column 2 of the Landfill Standards Guidelines. The remaining monitoring wells should continue to be tested for the comprehensive list of parameters listed in Schedule 5 Column 1 of the Landfill Standards Guidelines. All shallow wells (-2 wells) should continue to be analyzed for the parameters of Schedule 5 Column 3 (comprehensive surface water list) of the Landfill Standards Guidelines.
- 2. Surface water samples should be tested for the surface water comprehensive list of parameters listed in Schedule 5 Column 3 of the Landfill Standards Guidelines.
- 3. Sampling should continue for VOCs for the wells listed in the 2004 PC of A.
- 4. Surface water results should continue to be compared with PWQO criteria.
- 5. Groundwater, surface water and landfill gas sampling should continue at the same frequency as in 2020.



6.1 Signatures

We trust that this report meets with your immediate requirements. Should you have any questions, please contact our office.

Sincerely,

GHD

Steven Gagne, H.B.Sc.

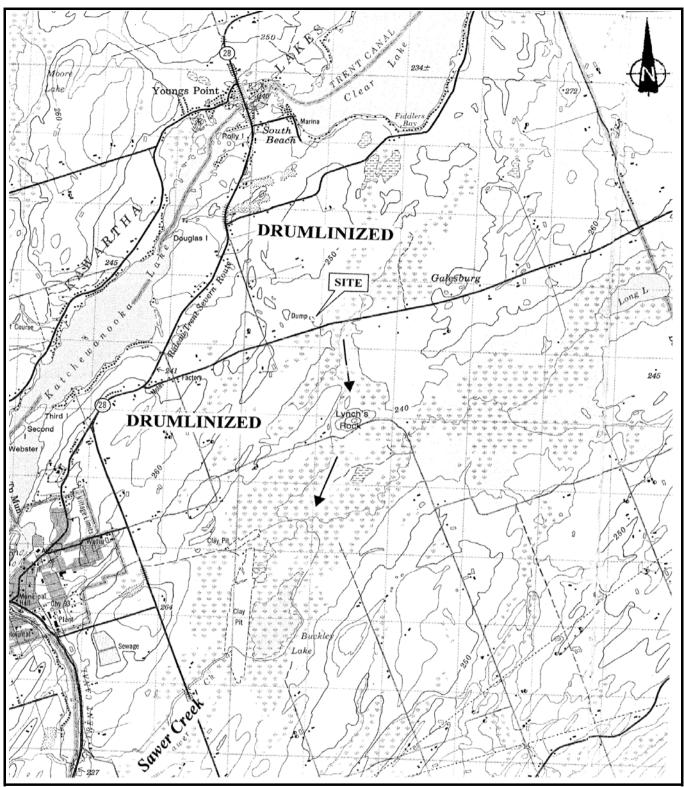
Nyle Mellveen, P.Eng.



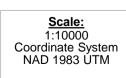
.



GHD | Stoney Lake Landfill | 11212878-01 (01)



Base map complied from Energy, Mines and Resources Canada Map 31 D/8 dated 1985. Air photography dated 1981.

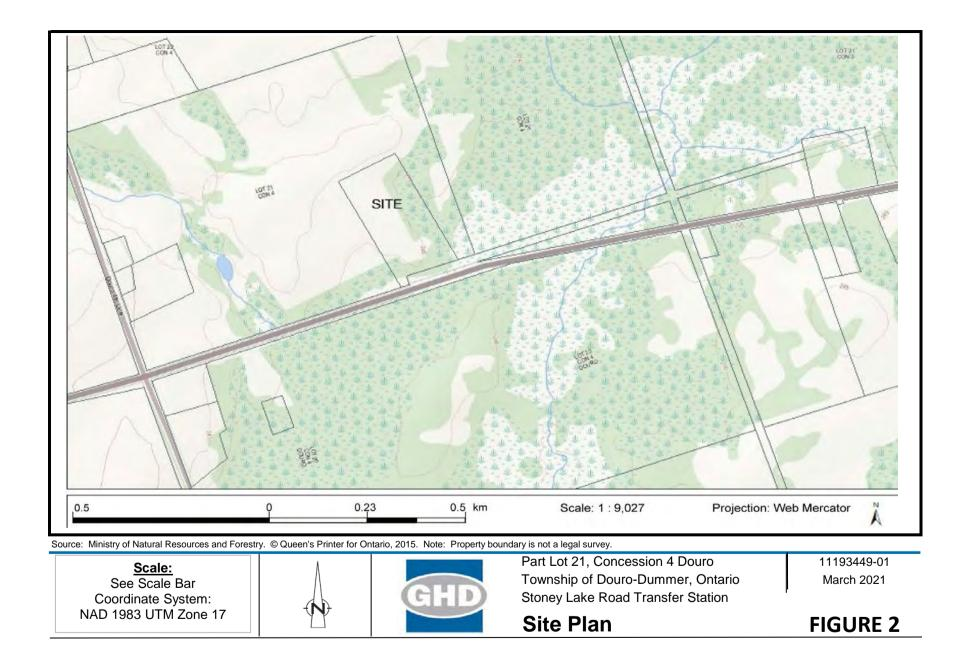


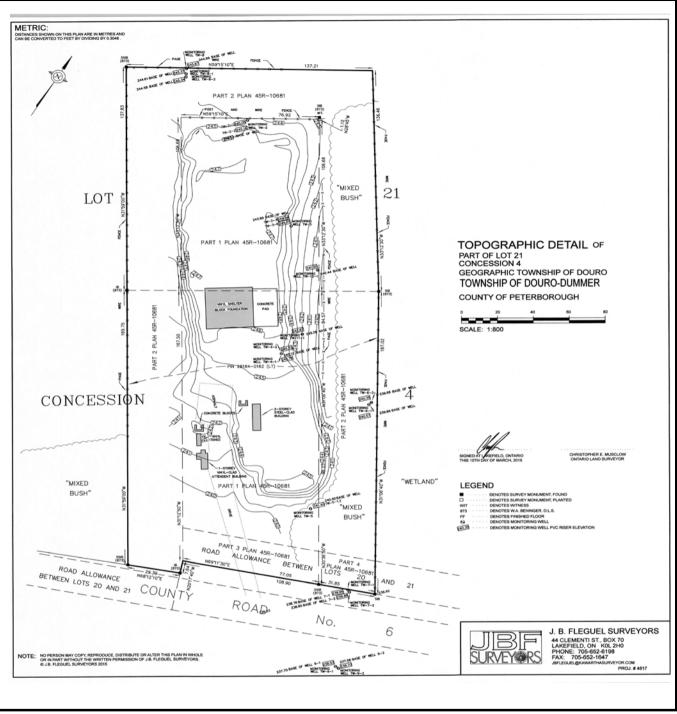


Stoney Lake Rd Transfer Station Part Lot 21, Concession 4 Township of Douro-Dummer 11212878-01 March 2021

Geologic Plan

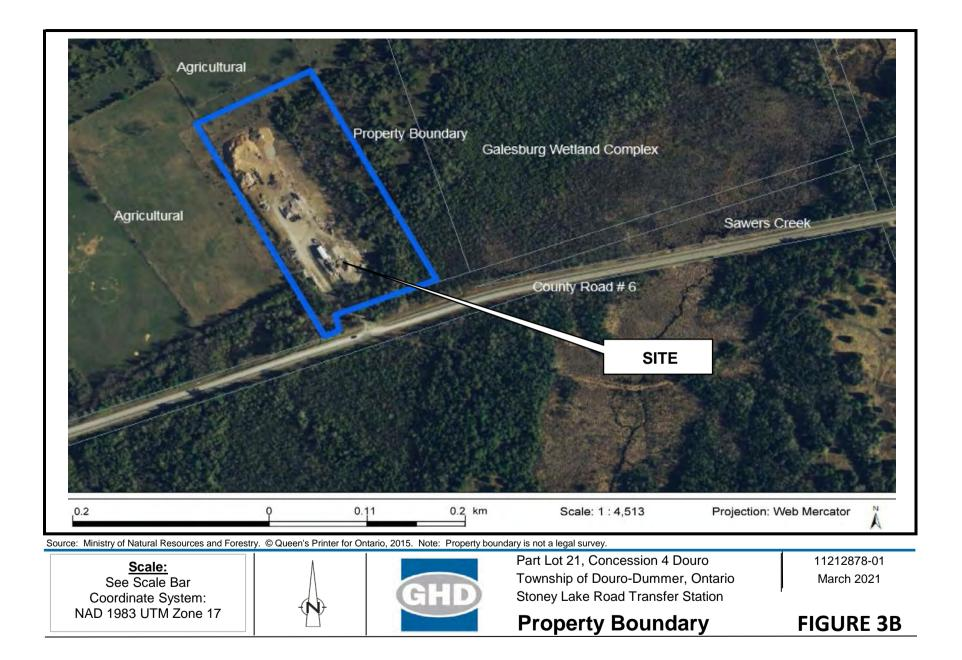
FIGURE 1

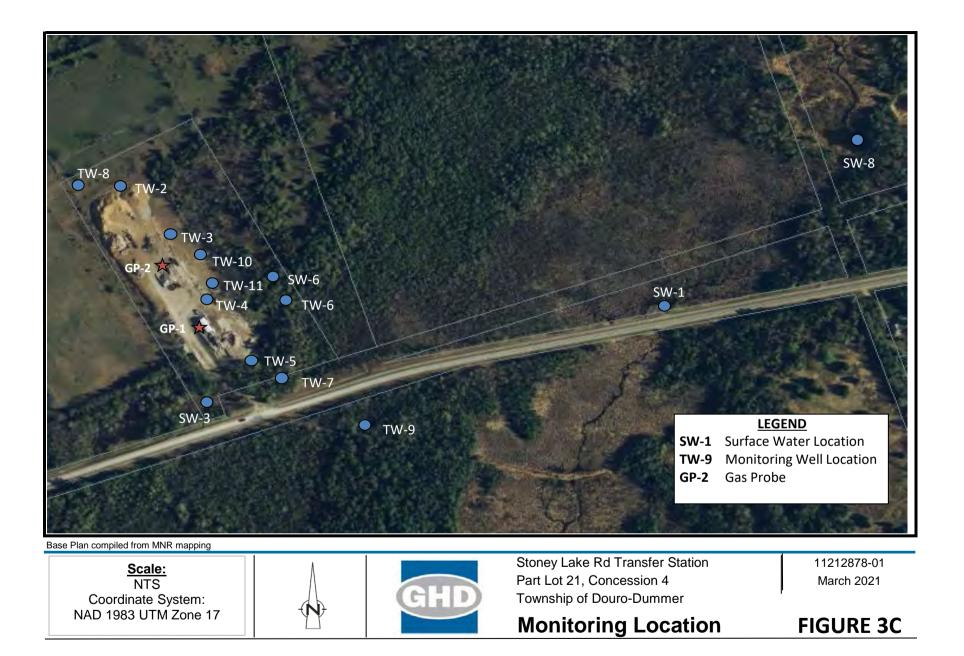


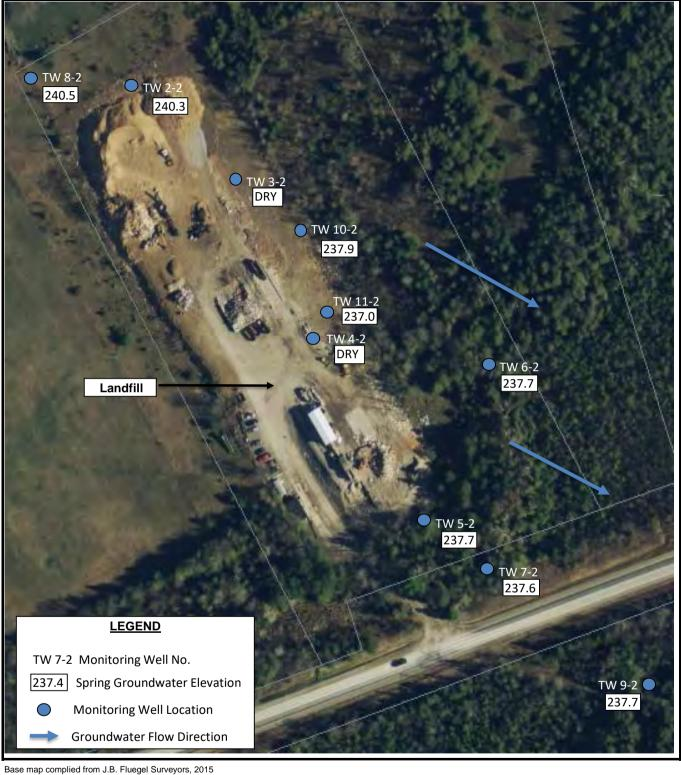


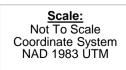
Base map complied from J.B. Fluegel Surveyors, 2015













Stoney Lake Rd Transfer Station Part Lot 21, Concession 4 Township of Douro-Dummer

11212878-01 March 2021

Groundwater Flow

FIGURE 3D



<u>Scale:</u> NTS Coordinate System NAD 1983 UTM



Part Lot 21, Concession 4 Township of Douro-Dummer

March 2021

Groundwater Flow

FIGURE 3E

2020 FIELD MONITORING SUMMARY

Stoney Lake Road Transfer Station Township of Douro-Dummer, County of Peterborough Project No. 11212878-01

	May 26, 2020									
MONITORING WELL	TEMPERATURE (°C)	ELECTRICAL CONDUCTIVITY (uS/cm)	H2S	METHANE (% CH4)	рН	ORP	DO mg/L			
TW-2-1	12.8	419	0	0	7.46	43.0	7.8			
TW-2-2	11.5	390	0	0	8.24	155.0	6.6			
TW-3-1	13.9	634	0	4	7.18	138.0	5.2			
TW-3-2	Dry		0	0						
TW-4-1	13.3	380	0	9	7.53	103.0	8.8			
TW-4-2	Dry		0	10						
TW-5-1	10.6	2072	0	0	7.08	76.0	6.1			
TW-5-2	12.9	2658	0	0	7.37	224.0	6.6			
TW-6-1	13.9	438	0	0	7.46	84.0	7.0			
TW-6-2	12.5	626	0	0	7.27	124.0	6.3			
TW-7-1	14.7	411	0	0	7.65	211.0	5.5			
TW-7-2	13.4	1438	0	0	7.17	12.0	8.9			
TW-8-1 (2014)	10.6	419	0	0	7.84	166.0	7.6			
TW-8-2 (2014)	12.6	365	0	0	7.50	45.0	8.3			
TW-9-1	13.2	527	0	0	7.62	209.0	6.1			
TW-9-2	13.8	388	0	0	7.79	214.0	6.0			
TW-10-2	13.0	913	0	0	7.00	-32.6	4.7			
TW-11-2	11.5	361	0	5	7.58	125.0	8.0			
SW-1 SW-3 SW-6 SW-8	20.5 20.2 18.8 19.4	414 817 754 380	0 0 0 0		7.60 7.42 7.17 7.69	25.0 60.0 -1.6 73.0	6.0 6.0 6.7 6.7			

Notes:

(---) indicates no data

2020 FIELD MONITORING SUMMARY

Stoney Lake Road Transfer Station Township of Douro-Dummer, County of Peterborough Project No. 11212878-01

	October 28, 2019									
MONITORING WELL	TEMPERATURE	TEMPERATURE ELECTRICAL CONDUCTIVITY		METHANE	рН	ORP	DO			
	(°C)	(uS/cm)		(% CH4)			mg/L			
TW-2-1	11.3	332	0	0	7.82	125.0	10.2			
TW-2-2	12.0	935	0	0	7.20	15.1	6.3			
TW-3-1	too little to	sample	0	0						
TW-3-2	Dry		0	0						
TW-4-1	12.1	374	0	4	8.45	196.0	7.6			
TW-4-2	Dry		0	71						
TW-5-1	10.9	1831	0	0	7.56	-7.8	5.6			
TW-5-2	11.3	2827	0	0	7.36	101.0	8.2			
TW-6-1	11.4	660	0	0	7.25	88.0	6.1			
TW-6-2	11.3	731	0	0	7.40	55.4	8.3			
TW-7-1	11.7	337	0	0	7.98	20.9	3.9			
TW-7-2	11.9	1065	0	0	7.57	-15.2	4.7			
TW-8-1 (2014)	12.1	327	0	0	7.96	106.0	8.6			
TW-8-2 (2014)	Dry	413	0	0	8.04	83.2	9.9			
TW-9-1	12.5	323	0	0	8.20	204.0	5.0			
TW-9-2	11.9	302	0	0	8.55	220.0	5.9			
TW-10-2	Dry	799	0	0	10.60	-8.5	8.8			
TW-11-2	10.9	890	0	0	7.24	-35.1	5.0			
SW-1	6.9	321	0		8.80	210.0	6.2			
SW-3 SW-6 SW-8	dry dry 5.3	248	0		8.91	208.0	9.7			

Notes:

(---) indicates no data

2020

Stoney Lake Road Transfer Station Township of Douro-Dummer, County of Peterborough Project No. 11212878-02

			May 27	7, 2020		Nov. 12, 2020		
MONITORING	TOP OF		WATER	WATER	-	WATER	WATER	
WELL	CASING		LEVEL FROM	LEVEL		LEVEL FROM	LEVEL	
	ELEVATION		TOP OF	ELEVATION		TOP OF	ELEVATION	
			CASING			CASING		
	(M)		(M)	(M)		(M)	(M)	
	0.45.05	_	0.00				007.04	
TW-2-1	245.05		6.02	239.03		7.11	237.94	
TW-2-2	245.16		3.55	241.61		4.83	240.33	
TW-3-1	244.84		5.29	239.55		6.65	238.19	
TW-4-1	245.74		7.20	238.54		7.92	237.82	
TW-5-1	241.40		3.15	238.25		3.71	237.69	
TW-5-2	241.40		3.10	238.30		3.69	237.71	
TW-6-1	240.57		2.30	238.27		2.96	237.61	
TW-6-2	240.35		2.07	238.28		2.69	237.66	
TW-7-1	239.66		1.45	238.21		2.01	237.65	
TW-7-2	239.86		2.14	237.72		2.31	237.55	
TW-8-1 (2014)	245.37		6.25	239.12		7.36	238.01	
TW-8-2 (2014)	245.34		3.51	241.83		4.82	240.52	
TW-9-1	238.53		0.29	238.24		0.80	237.73	
TW-9-2	238.20		0.87	237.33		1.03	237.17	
TW-10-2	241.20		2.36	238.84		3.30	237.90	
TW-11-2	242.09		4.24	237.85		5.08	237.01	

Notes:

All measurments presented in metres.

(na) - indicates not available

PLATE 5

EVALUATION OF REASONABLE USE CRITERIA, May 2020 Stoney Lake Road Transfer Station

		Overburden Wells							
PARAMETER	ODWS	BACKGROUND	RUP	MONITORS					BACKGROUND WELL
	MAC	AVERAGE	MAC'S	TW 6-2	TW 7-2	TW 9-2	TW 10-2	TW 11-2	TW8-2
Alkalinity	500	236	368.00	361.00	341.00	237.00	575.00	222.00	236
Barium	1	0.0219	0.51	0.16	0.06	0.21	0.19	0.08	0.0219
Boron	5	0.01	2.50	0.22	1.25	0.01	0.33	0.04	0.006
Chloride	250	2.00	126.00	24.00	130.00	4.00	19.00	2.00	2
Iron	0.3	0.01	0.15	< 0.007	0.09	< 0.007	1.38	< 0.007	0.007
Manganese	0.05	0.00	0.03	0.07	0.75	0.00	2.96	0.00	0.00013
TDS	500	234.00	367.00	15.00	254.00	3200.00	508.00	854.00	234
Nitrate	10	1.08	5.54	0.17	< 0.06	0.07	< 0.06	2.38	1.08
Sodium	200	1.61	100.81	20.60	108.00	3.01	22.20	3.10	1.61
Sulphate	500	0.00	250.00	49.00	470.00	15.00	13.00	5.00	0.002

Background Monitor was Dry. Values from last avaialble data for TW-8-2

		Bedrock Wells					
PARAMETER	ODWS MAC	BACKGROUND AVERAGE	RUP MAC'S	MONITORS			BACKGROUND WELL
				TW 6-1	TW 7-1	TW 9-1	TW 8-1
Alkalinity	500	409	454.50	266	229	241	409.00
Barium	1	0.0372	0.52	0.103	0.158	0.112	0.04
Boron	5	0.008	2.50	0.029	0.024	0.02	0.01
Chloride	250	4	127.00	5	13	17	4.00
Iron	0.3	0.007	0.15	0.013	0.007	0.007	0.01
Manganese	0.05	2.16	1.11	0.00371	0.00028	0.00005	2.16
TDS	500	455	477.50	300	240	343	455.00
Nitrate	10	0.71	5.36	3.43	0.06	0.06	0.71
Sodium	200	1.77	100.89	5.74	9.33	8.16	1.77
Sulphate	500	0.002	250.00	0.002	0.002	0.004	0.00

All results are represented in mg/L unless otherwise stated

ODWS - Ontario Drinking Water Standards, 2000

RUP - Reasonable Use Policy (Policy B-4)

Values exceed RUP.

EVALUATION OF REASONABLE USE CRITERIA, October 2019 Stoney Lake Road Transfer Station

		Overburden Wells							
PARAMETER	ODWS MAC	BACKGROUND AVERAGE	RUP MAC'S	MONITORS					BACKGROUND WELL
				TW 6-2	TW 7-2	TW 9-2	TW 10-2	TW 11-2	TW8-2
Alkalinity	500	1080	790.00	446.00	348.00	531.00	637.00	543.00	1080
Barium	1	0.0436	0.52	0.24	0.10	0.21	0.28	0.27	0.0436
Boron	5	0.09	2.55	0.36	1.39	0.06	0.39	0.34	0.093
Chloride	250	3.00	126.50	53.00	140.00	5.00	18.00	62.00	3
Iron	0.3	0.01	0.15	0.02	1.52	0.02	0.84	5.23	0.007
Manganese	0.05	0.00	0.03	0.78	1.66	0.03	1.25	0.65	0.00167
TDS	500	397.00	448.50	757.00	1200.00	303.00	694.00	746.00	397
Nitrate	10	1.18	5.59	0.08	< 0.06	0.21	3.41	1.06	1.18
Sodium	200	2.39	101.20	37.80	114.00	3.38	24.20	39.00	2.39
Sulphate	500	7.00	253.50	98.00	410.00	24.00	83.00	69.00	7

Background Monitor was Dry. Values from last avaialble data for TW-8-2

		Bedrock Wells					
PARAMETER	ODWS MAC	BACKGROUND AVERAGE	RUP MAC'S	MONITORS			BACKGROUND WELL
				TW 6-1	TW 7-1	TW 9-1	TW 8-1
Alkalinity	500	268	384.00	454	224	235.00	268
Barium	1	0.0603	0.53	0.279	0.165	0.12	0.0603
Boron	5	0.002	2.50	0.091	0.009	0.01	0.002
Chloride	250	7	128.50	34	12	17.00	7
Iron	0.3	0.01	0.16	0.132	0.024	0.04	0.01
Manganese	0.05	0.00357	0.03	1.21	0.0058	0.03	0.00357
TDS	500	283	391.50	609	283	300.00	283
Nitrate	10	2	6.00	0.98	0.1	0.14	2
Sodium	200	3.06	101.53	21	7.34	7.42	3.06
Sulphate	500	9	254.50	80	19	24.00	9

All results are represented in mg/L unless otherwise stated

ODWS - Ontario Drinking Water Standards, 2000

RUP - Reasonable Use Policy (Policy B-4)

Values exceed RUP.

Appendix A MECP PCoA and Correspondence

GHD | Stoney Lake Landfill | 11212878-01 (01)

Ministry of the Environment Environmental Assessment and Approvals Branch FIGOT 12A 2 St Cizir Ave W Toronto ON May 115 Fex: (416)314-8452 Telephone: (416) 314-1081

Ministère de l'Environnement Direction des évaluations et des autorisations environnementales Etage 12A 2 av St Clair O Terento ON MAV 115 Télécopleut : (415)314-8452 Téléphone : (416) 314-1081



August 22, 2008

David Clifford, CAO The Corporation of the Township of Douro-Dummer 894 South St Post Office Box, No. 92 Warsaw, Ontario KOL 3AO

Dear Sir/Madam,

Application for Approval of Waste Disposal Sites Re: Amendment to CofA # A340901 Douro-Dummer Township, County of Peterborough MOE Reference Number 2649-7HMJDA

We acknowledge receipt of your application for approval dated August 15, 2008 and received on August 15, 2008 for the following:

Approval Type: Waste Disposal Sites Project Description: This application is for an amendment to the existing CofA No. A340901 to increase the total amount of residual waste leaving the transfer station to 100 tonnes per day Site Location: Stoney Lake Road Landfill Lot 21, Concession 4, Douro Ward Douro-Dummer Township, County of Peterborough

The Ministry's reference number for your application is 2649-7HMJDA. Please quote this number in any correspondence or enquiries regarding this application.

Please note that your submission has only been screened with respect to the presence of the supporting documentation normally required for this type of application, and did not include any technical analysis of the documentation, and therefore you may still be requested to provide some additional information during our detailed technical review of the application. In such a case, the Reviewer will contact you and/or your identified Project Technical Information Contact at this time.

Page 1

Also, please note that a duplicate copy of the application and all supporting information should have been sent to the local District Office of the Ministry. If this has not been done, please do so as soon as possible.

Should you have any questions related to your application, please contact me at the above phone number.

Since {γ,

Gabriela Sadowska Application Assessment Officer

c: District Manager, MOE Peterborough

Kelly Dechert, P. Eng., Totten Sims Hubicki Associates (1997) Limited, fax No. (905)668-0221

Page 2



Ministry Ministère of the de Environment l'Environnement TMENDMENT TO PROVISIONAL CERTIFICATE OF APPROVAL WASTE DISPOSAL SITE NUMBER A340901 Notice No. 2 Issue Date: February 13, 2008

The Corporation of the Township of Douro-Dummer 894 South Street Post Office Box, No. 92 Warsaw, Ontario KOL 3A0

Site Location: Stoney Lake Road Landfill Lot 21, Concession 4, Douro Ward Douro-Dummer Township, County of Peterborough

You are hereby notified that I have amended Provisional Certificate of Approval No. A340901 issued on September 11, 2003 for a waste disposal site (landfill/transfer), as follows:

1. The following Definitions are hereby added:

- (q) "trained personnel" means any operator at the Transfer Station who is knowledgeable and able to carry out any necessary duties, in the following through instruction and practice;
 - (i) relevant waste management legislation, regulations and guidelines;
 - (ii) occupational health and safety concerns pertaining to the waste to be handled;
 - (iii) any environmental concerns pertaining to the Transfer Station and wastes to be transferred;
 - (iv) emergency management procedures for the waste to be handled;
 - (v) use and operation of any equipment to be used;
 - (vi) operation and management of the Transfer Station, or areas within the Transfer Station, as per the specific job requirements of each individual operator, and which include procedures for receiving, screening, refusal, and handling of waste;
 - (vii) use of the Emergency Response Plan, and in the procedures to be employed in the event of an emergency;
 - (viii) Trunsfer Station specific operations and/or procedures; and
 - (ix) the requirements of this Certificate.
- (r) "dry waste" means municipal waste, limited to clean wood, concrete and masonry, bricks, cardboard, plaster and drywall, scrap metal, glass, plastic, shingles, ceramics and furniture from home and light commercial activity.
- (s) "municipal waste" means the definition that is specified in Regulation 347 of the Environmental Protection Act.

Page 1 - NUMBER A340901

- "clean wood" means waste that is wood or a wood product that is not contaminated with chromated copper arsenate, ammoniacel copper arsenic pentachlorophenol, creosote or other wood preservative.
- "residual waste" means waste that is destined for final disposal and includes wood waste and tires.
- 11. The following Items are hereby added to Schedule "A"
 - Application for a Provisional Certificate of Approval for a Waste Disposal Site dated
 November 20, 2007, and signed by David Clifford, C.A.O., including the attached report entitled "Stoney Lake Road Transfer Station and Waste Processing Site. Design, Operations and Maintenance Report. November 2007."
 - e-mails from Kelly Dechert, Manager, Environmental Management Group Totten Sims Hubicki Associates to Senior Review Engineer Jim Chisholm dated December 12, 2007, January 4, 2008, January 10, 2008 (4:04pm) with attachment, January 18, 2008, and Feb. 4, 2008 (4:34pm).
 - e-mails from Senior Review Engineer Jim Chisholm to Kelly Dechert dated January 3, 2008, January 4, 2008 (2.33pm), January 10, 2008, January 11, 2008, January 18, 2008 (2:58pm), January 30, 2008 and Feb. 4, 2008 (4:17pm).
 - Letters signed by Kelly Dechert addressed to Senior Review Engineer Jim Chisholm dated December 12, 2007, January 3, 2008, January 15, 2008 and January 28, 2008.
 - 13. Letter dated January 8, 2008 from Senior Review Engineer Jim Chisholm to David Clifford, C.A.O., the Corporation of the Township of Douro-Dummer.
- III. Definition (p) is hereby revoked and replaced by the following Definition (p):
 - p. "Transfer Station" means the operation and infrastructure comprising the processing of dry waste and the transfer station described in Items 7, 9, 10, 11, 12 and 13 of Schedule "A".
- IV. Conditions numbers 25, 29, 30, 31, 38, 39 and 45 are hereby revoked and replaced by the following:
 - 25. The Transfer Station shall be designed, developed, built, operated, maintained, and the management, processing and disposal of all dry waste shall be carried out, in accordance with the EPA, Regulation 347, and except as otherwise provided by this Certificate, the applications for this Certificate, dated February 14, 2007 and November 20, 2007, and the supporting documentation listed in Schedule "A". At no time shall the discharge of a contaminant that causes or is likely to cause an adverse effect be permitted.

Page 2 - NUMBER A340901

- 29. Only dry waste shall be accepted at the Transfer Station.
- 30. No more than 800 tonnes of they waste per day shall be accepted at the Transfer Station.
- 31. No more than 800 tennes of *dry waste, residual waste* and processed materials, shall be stored or be present at the *Transfer Station* at any time. If for any reason waste and processed materials cannot be transferred from the *Transfer Station*, the *Transfer Station* shall cease accepting waste.
- 58. The Design and Operations Report shall consist of the report identified in item 9 of Schedule "A", and shall be retained, kept up to date through periodic revisions, and made available for inspection by *Ministry* staff. Changes to the Design and Operations Report shall be submitted to the *Director* for approval.
- 39. a) A training plan shall be developed and maintained for all operators of the Transfer Station. The scope of the training plan shall include information that adequately covers all of the items outlined in definition (q) of this Notice. Only trained personnel may be operators at the Transfer Station.
 - b) The Owner shall maintain a written or electronic record at the Transfer Station of training that was provided including:
 - (i) date of training;
 - (ii) name and signature of person who has been trained; and
 - (iii) description of the training provided and who it was delivered by.
 - c) Training records shall be made available to a Provincial Officer upon request.
- 45. The Emergency Response Plan in the Design and Operations Report shall be implemented as required. The Owner shall provide copies of the Emergency Response Plan to the local Municipality and to the Fire Department within thirty (30) days of the date of issuance of this Notice.

V. The following sub clause to Condition 44 is hereby added:

d. if at any time noise and vibration nuisances are generated at the *Transfer Station*, resulting in complaints received by this *Ministry* and validated by a Provincial Officer, the *Owner* shall take remedial action immediately.

VI. The following conditions are hereby added:

Mobile Grinding

- 54. Mobile grinding at the Transfer Station is restricted to grinding shingles and clean wood.
- 55. Any mobile grinding services at the Transfer Station shall be provided by a mobile grinding

Page 3 - NUMBER A340901

services provider who has a Certificate of Approval (Air and Noise) for the operation of the mobile grinder.

Residual Waste

56. a) The total amount of *residual waste* arising out of the processing operations and leaving the *Transfer Station* for final disposal shall not exceed 40 tonnes per day.

b) Residual waste at the Transfer Station shall be stored in container bins.

c) Residual waste shall be moved off-site from the Transfer Station within fourteen (14) days of its receipt.

d) If *residual waste* contains putrescible waste, it shall be moved off-site from the *Transfer Statio* within 72 hours of its receipt. If any adverse effects occur as a result of the presence of putrescible waste, the waste must be removed from the *Transfer Station* immediately.

The reasons for these amendments to the Certificate of Approval are as follows:

1. The reason for Definitions p, q, r, s, t and u is to define terms used throughout this Certificate.

2. The reason for Conditions 25, 29, 38, 39, 44 d), 45, 54, 55, and 56 is to ensure that the *Transfer Station* is operated in a menner which does not result in a nuisance or a hazard to the health and safety of the environment or people.

3. The reason for Conditions 30 and 31 is to specify the types of waste that may be accepted at the *Transfer* Station, the amount of wastes that may be processed at the *Transfer Station*, the amount of waste and processed material that may be stored at the *Transfer Station* and the maximum rate at which the *Transfer Station* may receive waste based on the Company's application and supporting documentation.

This Notice shall constitute part of the approval issued under Provisional Certificate of Approval No. A340901 dated September 11, 2003

In accordance with Section 139 of the <u>Environmental Protection Act</u>, R.S.O. 1990, Chapter E-19, as amended, you may by written notice served upon me and the Environmental Review Tribunal within 15 days after receipt of this Notice, require a hearing by the Tribunal. Section 142 of the <u>Environmental Protection</u> <u>Act</u>, provides that the Notice requiring the hearing shall state:

- 1. The portions of the approval or each term or condition in the approval in respect of which the hearing is required, and:
- 2. The grounds on which you intend to rely at the hearing in relation to eachportion appealed.

The Notice should also include:

- 3. The name of the appellant;
- The address of the appellant;
- The Certificate of Approval number;
- 6. The date of the Certificate of Approval:

Page 4 - NUMBER A340901

- 7. The name of the Director;
- The monicipality within which the waste disposal site is located;

And the Notice should be signed and dated by the appellant.

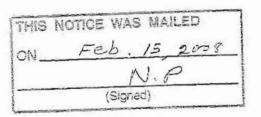
This Notice must be served upon:

	£		F
The Secretary* Environmental Review Tribunal 2300 Yonge St., Suite 1700 P.O. Box 2382	<u>AND</u>	х.	The Director Section 39, Environmental Protection Act Ministry of the Environment 2 St. Clair Avenue West, Floor 12A
Toronio, Ontario M4P 1E4			Toronto, Ontario M4V 115

* Further information on the Environmental Review Tribunal's requirements for an appeal can be obtained directly from the Tribunal at: Tel: (416) 314-4600, Fax: (416) 314-4506 or www.eri.gov.on.ca

The above noted waste disposal site is approved under Section 39 of the Environmental Protection Act.

DATED AT TORONTO this 13th day of February, 2008



les Gebrezel

Tesfaye Gebrezghi, P.Eng. Director Section 39, Environmental Protection Act

JC/ c:

District Manager, MOE Peterborough

Kelly Dechert, P. Eng., Totten Sims Hubicki Associates (1997) Limited 🗸

Page 5 - NUMBER A340901



Ministry Ministère of the de Environment l'Environnement

Issue Date: May 24, 2007

		The Corporation of the Township of Douro-Dummer - 894 South St
		Post Office Box, No. 92
		Warsaw, Ontario
		KOL 3A0
Site I	Location:	Stoney Lake Road Landfill
		Lot 21, Concession 4, Douro Ward
		Douro-Dummer Township, County of Peterborough
оп . I.	September	the hereby notified that I have amended Provisional Certificate of Approval No. A340901 issued 11, 2003 for a waste disposal site (landfill/transfer), as follows: ion (i) is hereby revoked and replaced by the following Definitions (i).1 and (i).2:
(i).1	· · · · · · · · · · · · · · · · · · ·	for "means any person, other than the Owner's employees, authorized by the Owner as the charge, management or control of any aspect of the site, and includes its successors or
(i).2	approve	" means any person that is responsible for the establishment or operation of the site being d by this <i>Certificate</i> , and includes The Corporation of the Township of Douro-Dummer, essors and assigns;

- II. The following Definitions are hereby added:
- (m) "PA" means the Pesticides Act, R.S.O. 1990, c. P-11, as amend from time to time;
- (n) "Provincial Officer " means any person designated in writing by the Minister as a provincial officer pursuant to section 5 of the OWRA or section 5 of the EPA or section 17 of PA.
- (o) "Reg. 347 " means Regulation 347, R.R.O. 1990, made under the EP.4, as amended from time to time;
- (p) "Transfer Station " means the operation and infrastructure comprising the transfer station described in Item 7 of Schedule "A".

Page 1 - NUMBER A340901

- III. The following Items are hereby added to Schedule "A":
- Application for a Provisional Certificate of Approval for a Waste Disposal Site dated February 14, 2007, and signed by David Clifford, C.A.O., including the attached report entitled "Stoney Lake Road Landfill Site Transfer Station: Design, Operations and Maintenance Report" and all supporting documentation.
- Fax dated May 8, 2007 from Mike Mundell, M & M Disposal Service, to Andrew Neill, MOE, with an alternate disposal location.
- IV. The following sub-conditions are hereby added:
- 25. (f) a detailed monthly summary of the type and quantity of all-incoming and outgoing wastes at the *Transfer Station* and the destination of all outgoing wastes;
 - (g) any environmental and operational problems, that could negatively impact the environment, encountered during the operation of the *Transfer Station* and during the facility inspections and any mitigative actions taken;
 - (h) any changes to the Emergency Response Plan, the Design and Operations Report and the Closure Plan that have been approved by the Director since the last Annual Report;
 - any recommendations to minimize environmental impacts from the operation of the *Transfer Station* and to improve *Transfer Station* operations and monitoring programs in this regard.
- V. The following Conditions are hereby added:

Transfer Station

The following conditions apply to the operation of the Transfer Station only.

Operations

25. The Transfer Station shall be designed, developed, built, operated, maintained, and the management and disposal of all waste shall be carried out, in accordance with the EPA, Regulation 347, and except as otherwise provided by this Certificate, with the application for this Certificate, dated February 14, 2007, and the supporting documentation listed in Schedule "A". At no time shall the discharge of a contaminant that causes or is likely to cause an adverse effect be permitted.

Hours of Operation

26. Waste may be accepted at the *Transfer Station* between the hours of 8:00am and 5:00pm, Monday through Friday, except statutory holidays.

. Page 2 - NUMBER A340901

27. With the prior written approval of the *District Manager*, the time periods may be extended to accommodate seasonal or unusual quantities of waste.

Service Area

 Only waste that is generated within 50 kilometres of the Site shall be accepted at the Transfer Station."

Woste Types

29. Only solid non-hazardous waste limited to construction and demolition debris shall be accepted at the *Transfer Station*.

Waste Limits

- 30. No more than 100 tonnes of waste per day shall be accepted at the Transfer Station .
- 31. No more than 100 tonnes of waste shall be stored or be present at the *Transfer Station* at any time. If for any reason waste cannot be transferred from the *Transfer Station*, the *Transfer Station* shall cease accepting waste.

Signage

- 32. A sign shall be posted and maintained at the Transfer Station in a manner that is clear and legible, and shall include the following information:
 - 2. the name of the Transfer Station and Owner ;
 - b. this Certificate number;
 - c. the name of the Operator ;
 - d. the normal hours of operation;
 - e. the allowable and prohibited waste types;
 - f. a telephone number to which complaints may be directed;
 - g. a twenty-four (24) hour emergency telephone number (if different from above); and
 - n. a warning against dumping outside the Transfer Station .

Waste Inspection

- 33. All waste shall be inspected by Trained personnel prior to being accepted at the Transfer Stationto ensure that the waste is of a type approved for acceptance under this Certificate.
- 34. In the event that any waste load is refused, a record shall be made in the daily log book of the reason the waste was refused and the origin of the waste, if known.

Incoming / Outgoing Waste

35. All incoming and outgoing wastes shall be inspected by Trained personnel prior to being

Page 3 - NUMBER A340901

received, transferred and/or shipped to ensure wastes are being managed and disposed of in accordance with the EPA and Reg. 347.

Labelling

36. All waste storage containers at the *Transfer Station* shall have a label or sign clearly identifying the contents.

Vermin, etc.

The Transfer Station shall be operated and maintained such that vernin, vectors, dust, litter,
 odour and noise do not create a nuisance.

Design and Operations Report

38. The Design and Operations Report shall consist of the Item 7 in Schedule "A", and shall be retained, kept up to date through periodic revisions, and made available for inspection by *Ministry* staff. Changes to the Design and Operations Report shall be submitted to the *Director* for approval.

Training Plan

- 39. A training plan shall be developed and maintained for all employees that operate the *Transfer* Station. Only *Trained personnel* may operate the *Transfer Station* or carry out any activity required under this *Certificate*.
- 40. The Owner shall ensure that Trained personnel are available at all times during the hours of operation of this Transfer Station. Trained personnel shall supervise all transfer or processing of waste material at the Transfer Station.

Site Security

41. The Transfer Station shall be operated and maintained in a secure manner, such that unauthorized persons cannot enter the Transfer Station.

Site Inspection

42. An inspection of the entire Transfer Station and all equipment on the Transfer Station shall be conducted each week the Transfer Station is in operation to ensure that: the Transfer Station is secure; that the operation of the Transfer Station is not causing any nuisances; that the operation of the Transfer Station is not causing any adverse effects on the environment; and that the Transfer Station is being operated in compliance with this Certificate. Any deficiencies discovered as a result of the inspection shall be remedied immediately, including temporarily ceasing operations at the Transfer Station if needed.

Page 4 - NUMBER A340901

- 43. A record of the inspections, including the following information, shall be kept in the weekly log book:
 - a. the name and signature of person that conducted the inspection;
 - b. the date and time of the inspection;
 - c. a list of any deficiencies discovered;
 - d. any recommendations for remedial action; and
 - e. the date, time and description of actions taken.

Complaint Response

- .44. If at any time, the Owner receives complaints regarding the operation of the Transfer Station, the Owner shall respond to these complaints according to the following procedure:
 - a. The Owner shall record and number each complaint, either electronically or in a separate log book, along with the following information:
 - i. the nature of the complaint,
 - ii. if the complaint is odour or nuisance related, the weather conditions and wind direction at the time of the complaint;
 - iii. the name, address and telephone number of the complainant (if provided); and
 - iv. the time and date of the complaint;
 - b. The Owner, upon notification of the complaint, shall initiate appropriate steps to determine all possible causes of the complaint, proceed to take the necessary actions to eliminate the cause of the complaint, notify the District Manager of the complaint within 48 hours of receiving the complaint, and forward a formal reply to the complainant; and
 - c. The Owner shall complete and retain on-site a report written within one (1) week of the complaint date, listing the actions taken to resolve the complaint and any recommendations for remedial measures, and managerial or operational changes to reasonably avoid the recurrence of similar incidents.

Emergency Response Plan

- 45. The Emergency Response Plan in Item 7 of Schedule "A" shall be implemented as required. The Owner shall provide copies of the Emergency Response Plan to the local Municipality and the Fire Department within thirty (30) days of the date of issuance of this Notice.
- 46. The Emergency Response Plan shall be kept up to date, and a copy shall be retained and accessible to all staff at all times. Changes to the Emergency Response Plan shall be submitted to the Director for approval.
- 47. The equipment, materials and personnel requirements outlined in the Emergency Response Plan shall be immediately available on the *Transfer Station* at all times. The equipment shall be kept

Page 5 - NUMBER A340901

in a good state of repair and in a fully operational condition.

- 48. All staff that operate *the Transfer Station* shall be fully trained in the use of the contingency and Emergency Response Plan, and in the procedures to be employed in the event of an emergency.
- 49. The Owner shall immediately take all measures necessary to contain and clean up any spill or loak which may result from the operation of this *Transfer Station* and immediately implement the emergency response plan if required.

Closure Plan

- 50. A Closure Plan shall be submitted to the *Director* for approval, with a copy to the *District* Manager, no later than six (6) months before the planned closure date of the *Transfer Station*. The Closure Plan shall include, at a minimum, a description of the work that will be done to facilitate closure of the *Transfer Station* and a schedule for completion of that work.
- 51. The Transfer Station shall be closed in accordance with the approved Closure Plan.
- 52. Within 10 days after closure of the Transfer Station, the Owner shall notify the Director, in writing, that the Transfer Station is closed and that the approved Closure Plan has been implemented.

Log Book

- 53. A log shall be maintained, either electronically or in written format, and shall include the following information as a minimum:
 - a. the date;
 - b. quantity and source of waste received;
 - c. quantity of waste at the Transfer Station at the end of the operating week;
 - c. quantities and destination of each type of waste shipped from the Transfer Station;
 - c. a record of inspections required by this Certificate;
 - f. a record of any spills or process upsets at the site, the nature of the spill or process upset and the action taken for the clean up or correction of the spill, the time and date of the spill or process upset, and for spills, the time that the *Ministry* and other persons were notified of the spill in fulfilment of the reporting requirements in the *EPA*.
 - g. a record of any waste refusals which shall include; amounts, reasons for refusal and actions taken; and
 - h. the signature of the *Trained Personnel* conducting the inspection and completing the report.

The reasons for this amendment to the Certificate of Approval are as follows:

1. The reason for Definitions (i).1, (i).2, (m), (n), (o) and (p) is to define terms used throughout this *Certificate*.

- 2. The reasons for sub-conditions 23(f), (g), (h) and (i) are to ensure that regular review of site development, operations and monitoring data is documented and any possible improvements to site design, operations or monitoring programs are identified. An annual report is an important tool used in reviewing site activities and for determining the effectiveness of site design.
- The reason for Conditions 25 and 37 is to ensure that the Transfer Station is operated in a mariner which does not result in a nuisance or a hazard to the health and safety of the environment or people.
- 4. The reasons for Conditions 26 and 27 are to specify the hours of operation for the Transfer Station and a mechanism for amendment of the hours of operation, as required.
- 5. The reasons for Conditions 28, 29, 30 and 31 are to specify the approved service area from which waste may be accepted at the Transfer Station, the types of waste that may be accepted at the Transfer Station, the amounts of waste that may be stored and processed at the Transfer Station, and the maximum rate at which the Transfer Station may receive waste based on the Company's application and supporting documentation.
- 6. The reason for Conditions 32 is to ensure that users of the Transfer Station are fully aware of important information and restrictions related to Transfer Station operations and access under this Certificate of Approval.
- 7. The reasons for Conditions 33 and 34 are to ensure that all incoming wastes are inspected to ensure compliance with this *Certificate*, and to ensure that a record is made of any waste load refusal.
- 8. The reason for Conditions 35 and 36 is to ensure that all wastes are properly classified to ensure that they are managed, processed and disposed in accordance with O. Reg. 347, R.R.O. 1990 and in a manner that protects the health and safety of people and the public.
- The reason for Condition 58 is to ensure that an up-to-date Design and Operations Report is maintained on-site at all times.
- 10. The reason for Condition 39 and 40 is to ensure that the Transfer Station is operated by properly Trained staff in a manner which does not result in a hazard or nuisance to the natural environment or any person.
- The reason for Condition 41 is to ensure the controlled access and integrity of the Transfer Station by preventing unauthorized access when the Transfer Station is closed and no site attendant is on duty.
- 12. The reasons for Conditions 42 and 43 are to ensure that routine Transfer Station inspections are completed, and that detailed records of Transfer Station inspections are recorded and maintained for inspection and information purposes.

Page 7 - NUMBER A340901

- 13. The reason for Condition 44 is to ensure that any complaints regarding Transfer Station operations at the Transfer Station are responded to in a timely manner.
- 14. The reasons for Conditions 45, 46, 47, 48 and 49 are to ensure that an Emergency Response Plan is developed and maintained at the Transfer Station and that staff are properly trained in the operation of the equipment used at the Transfer Station and emergency response procedures.
- 15. The reasons for Condition 50, 51 and 52 are to ensure that the Transfer Station is closed in accordance with Ministry standards and to protect the health and safety of the public and the environment.
- 16. The reasons for Condition 53 are to provide for the proper assessment of effectiveness and efficiency of site design and operation, their effect or relationship to any nuisance or environmental impacts, and the occurrence of any public complaints or concerns. Record keeping is necessary to determine compliance with this Certificate of Approval, the EPA and its regulations.

This Notice shall constitute part of the approval issued under Provisional Certificate of Approval No. A340901 dated September 11, 2003

In accordance with Section 139 of the <u>Environmental Protection Act</u>, R.S.O. 1990, Chapter E-19, cs amended, you may by written notice served upon me and the Environmental Review Tribunal within 15 days after receipt of this Notice, require a hearing by the Tribunal. Section 142 of the <u>Environmental Protection</u> <u>Act</u>, provides that the Notice requiring the hearing shall state:

The portions of the approval or each term or condition in the approval in respect of which the hearing is required, and;
 The grounds on which you intend to rely at the hearing in relation to <u>each</u> portion appealed.

The Notice should also include:

- The name of the appellant;
- The address of the appellant;
- 5. The Certificate of Approval number;
- 6. The date of the Certificate of Approval;
- The name of the Director;
- The municipality within which the waste disposal site is located;

And the Notice should be signed and dated by the appellant.

This Notice must be served upon:

The Secretary*		The Director
Environmental Review Tribunal		Section 39, Environmental Protection Act
2300 Yonge SL, Suite 1700		Ministry of the Environment
P.O. Box 2382	AND	2 St. Clair Avenue West, Floor 12A
Toronto, Onterio		Toronto, Ontario
M4P 1E4		M4V 1L5

* Further information on the Environmental Review Tribunal's requirements for an appeal can be obtained directly from the

Page 8 - NUMBER A340901

Ministry of the Environment Ministère de l'Environnement

Peterborough District Office 300 Water Street Peterborough ON K9J 8M5 Telephone: (705) 755-4300 Fax: (705) 755-4321 Bureau de district de Peterborough 300, rue Water Peterborough ON K9J 6M5 Téléphone: (705) 755-4300 Télécopleur: (705) 755-4321

June 21, 2006

Mr. David Clifford, CAO Clerk-Treasurer The Corporation of the Township of Douro-Dummer 894 South Street, Box 92 Warsaw, ON KOL 3A0

Dear Mr. Clifford:

1

.]

Re: Change to Schedule, "B" of the Certificate of Approval No. A340901 Stoney Lake Road Waste Disposal Site Lot 21. Concession 4. Township of Douro-Dummer. County of Peterborough

In accordance with the request of your consultant SGS Lakefield Research detailed in the annual reports for the Stoney Lake Road Waste Disposal Site. I am amending the required parameters detailed in Schedule "B" of the Certificate of Approval Numbered A340901

The authorization to make this change is detailed in Condition 20 of the above mentioned Certificate of Approval. The amendment deletes the parameters in Schedule "B" consisting of total cyanide, DO and fluorine. This amendment adds the parameter of dissolved organic carbon (DOC) to the Extended Suite Monitoring Wells.

If you have any questions or require additional information concerning the above, please do not hesitate to contact Mr. Dave Beretta, Provincial Officer at 705-755-4338, or the undersigned at 705-755-4315.

Yours truly,

Pauline Desroches

District Manager Peterborough District

c: SGS Lzkefield Research Limited P.O. Box 4300, Concession Szeet Lzkefield, ON KOL 2H0



Intario

an	
20230	And
Fload	Forward To:
Act	- Return Discard
Approve	Review with Me
L 1	T STORIG RE SECOND TONS
Notes:	

Tribunal 2:: Tel: (416) 314-4600, Fax: (416) 314-4506 or www.ert.gov.on.ca

The above noted waste disposal site is approved under Section 39 of the Environmental Protection Act.

DATED AT TORONTO this 24th day of May, 2007

THIS NOTICE WAS MAILED ON (Signed)

es Gebras

Testaye Gebrezghi, P.Eng. Director Section 39, Environmental Protection Act

AN/ c:

. مربع

> District Manager, MOE Peterborough Chris Visser, Totten Sims Hubicki Associates (1997) Limited 🗸

> > Page 9 - NUMBER A340901

Senior Environmental Officer Peterborough District Office

j

jul lun

File Storage Number: SI PB DO CO4 610 Lot 21, Concession 4, Douro Ward Mr. David Bucholtz, SGS Lakefield Research Limited, P.O. Box 4300, 185 Concession Street, Lakefield, ON KOL 2H0

6

Ministry of the Environment Eastern Region Peterborough District Office Peterborough Area Office 2nd Floor South Tower 300 Water St S Peterborough ON K9J 8M5 Fax: (705)755-4321 Telephone: (705) 755-4300 Ministère de l'Environnement Direction régionale de l'Est Bureau du district de Peterborough Dureau du secteur de Peterborough 2e étage tour sud 300 rue Water S Peterborough ON K91 8M5 Télécopieur: (705)755-4321 Téléphéne : (705) 755-4300



January 23, 2006

The Corporation of the Township of Douro-Dummer Attn: Mr. Dave Clifford, CAO PO Box 92 Warsaw, Ontario KOL 3A0

RE: Ministry of the Environment

Technical Support Section Comments - Groundwater Stoney Lake Road Waste Disposal Site Provisional Certificate of Approval Number A340901 Lot: 21, Concession: 4, Douro Ward Douro-Dummer, County of Peterborough Reference Number 6141-6LBKAA

Dear Mr. Clifford:

Staff from the Ministry of the Environment's Eastern Region Technical Support Section have completed a review of the 2004 Annual Monitoring Report for the Stoney Lake Road Waste Disposal Site, produced by SGS Lakefield Research Limited, dated March 2005. Based upon a review of this document, Eastern Region Technical Support Section staff have made several comments and recommendations with respect to hydrogeological issues at the site. Please find attached for your review and action, a copy of the Ministry's technical support section comments, dated January 17, 2006.

It is requested that a written response be provided to this office by no later than February 28, 2006, identifying when and how the Ministry's recommendations will be implemented at the Stoney Lake Road Waste Disposal Site.

Should you have any questions or concerns regarding the information provided, please do not hesitate to contact the undersigned at 705-755-4331.

Yours truly,

Malor

Gary Mulsin

- 5 -

Leachate Water Quality

TW2-II is located upgradient of the landfill in the shallow aquifer, but it is at the toe of fill area and it has been impacted by leachate. TW3-I is located within the fill area and it is screened in the deep aquifer.

Table 2 Leachate Water Quality

	Parameter	TW3-1	TW2-II
	Aquifer	Deep	Shallow
ter.	Chloride (mg/L)	48	1 7.8
	Alkalinity (mg/L)	754	732
	Hardness (mg/L as CaCO3)	526	671
	Total Dissolved Solids (TDS) (mg/L)	679	834

Except for chloride in the shallow aquifer, the concentrations of leachate parameters are elevated when compared to the background water quality. TW2-2 was also sampled for VOCs and all of the parameters were below detection limits.

Downgradient Water Quality

The downgradient water quality is measure in TW6, which is located between the lendfill and the wetland along the eastern property line.

Parameter	TW6-1	TW6-II
Aquifer	Deep	Shallow
Chloride (mg/L)	47	31
Alkalinity (mg/L)	. 689 .	712
Hardness (mg/L as CaCO3)	492	552
Total Dissolved Solids (TDS) (mg/L)	720	786

Table 3 Downgradient Water Quality

The concentrations of the typical landfill leachate parameters in TW6 are elevated. When downgradient water quality is compared to the leachate water quality in Table 2 there is little difference, which means the leachate is not being well attenuated over the 30 metre bufferlands prior to discharging to the wetland. It will be interesting to see if capping the landfill will result in the improvement of the water quality in TW6. TW6-2 was also sampled for VOCs and all of the samples were below detection limits.

Guideline B-7 and B-9

Guideline B-7 no longer applies to the site because it is closed. The water quality in TW6 is to be monitored closely for the next four (4) years to determine if capping the landfill will improve the quality of water at the downgradient property line. The consultant recommends that additional lands be acquired if the water quality does not improve in four years and I support this recommendation. Ministry of the Environment

133 Dalton Avenus P O Box 820 Kingston ON K7L 4X8 Mir ⁱvre de l'Et, connement

188 avenue Dalton C P 820 Kingston ON K7L 4X8



17 January 2006

1-613/549-4000 1-800/267-0974 Fex: 613/548-6908

MEMORANDUM

TO: G. Muloin Environmental Offices Peterborough District Office Eastern Region

FROM: S. Ryan Hydrogeologist Technical Support Section Eastern Region

RE: Stoney Lake Road Waste Disposal Site Lot 21 Concession IV Douro-Dummer Township (Douro) Certificate of Approval A340901

I have reviewed the 2004 Annual Report Stoney Lake Road Landfill dated Match 2005. The main purpose of the report and the review is to evaluate the site according to Guidelines B-7 and B-9. Based on my review I offer the following comments.

Summary

Based on my review I offer the following conclusions and recommendations.

- 1) Guideline B-7 Reasonable Use does not apply to the site because the landfill is closed.
- Survey the location of any domestic wells in the area and determine whether they should be part of the annual monitoring program.
- 3) The extent of the leachate plume is delineated and within the monitoring well network.
- 4) The primary pathway for the leachate is from the fill area through the overburden and fractured bedrock into the adjacent wetland to the southeast.
- 5) The potential exists for surface water impacts to occur to the adjacent wetland.
- 6) The proposed groundwater monitoring program is acceptable including the recommended changes to the parameter list (removing flourene, cyanide and dissolved oxygen and adding dissolved organic carbon).
- Include information on the cover and capping of the landfill in the 2005 annual report, including the restoration of monitoring wells that were buried in the cover material.
- Given that ground water discharges to surface water future reports should compare selected groundwater analytical results from key monitoring wells to PWQO.
- Future annual reports should include a more detailed description of the geology and borehole logs.



June 23, 2005

Ontario Ministry of Environment Paterborough District Office Robinson Place, South Tower 300 Water Street Peterborough, Ontario K9J 8M5

Attn: Mr. Dave Arnott Senior Environmental Officer

Re: Request for Clarification of Analytical Parameters Stoney Lake Road Waste Disposal Site, Township of Douro-Dummer Certificate of Approval No. A340901 SGS Lakefield Reference No. 10058-613

Dear Mr. Arnott:

On behalf of the Township of Douro-Dumme: (Township), SGS Lakefield requests the clarification of the parameters for laboratory analysis of groundwater samples as approved in the Certificate of Approval for the Stoney Lake Waste Disposal Site. The specific parameters in question are flourene, total cyanide, and "DO" (assumed to refer to dissolved oxygen) which are listed in the approved monitoring program detailed in Schedule "B" of the Certificate of Approval dated September 11, 2003.

As neither flourene, dissolved oxygen, nor total cyanide are typical leachate indicator parameters for the analysis of groundwater, SGS Lakefield respectfully requests clarification on the requirement of these analytical parameters, and proposes that these parameters be removed from the approved monitoring program. SGS Lakefield further recommends that the parameter dissolved organic carbon be included in the approved monitoring program in place of "DO".

Lakefield Research



If you have any questions or comments regarding this request, please do not hesitate to contact the undersigned at (705) 652-2000 ext. 2058.

Best regards,

SGS LAKEFIELD RESEARCH LIMITED

Christine M. Wolf, B.A.SC, EIT (Project Technologist

CMWInig

1

_ 1

c.c. Deve Clifford, CAO, Township of Douro-Dummer

FilProjectal 10051-10100/10058-012 Stoney Lk Rd 2005/CorrespondenceLd to MGE re GW parameters 5-20-05 dro



Ministère Ministry de Environment l'Environnement CERTIFICATE OF APPROVAL AP NUMBER 9365-5YWOFU

The Corporation of the Township of Douro-Dummer PO Box 92 Warsaw, Ontario KOL 3AO

Site Location: Stony Lake Road Landfill

of the

Lot 21, Concession 4, Douro Ward Douro-Dummer Township, County of Peterborough

You have applied in accordance with Section 9 of the Environmental Protection Act for approval of:

a passive landfill gas venting system serving a municipal landfill, consisting of four (4) vents, each having a diameter of 0.1 metre, extending 3.0 metres above grade;

all in accordance with the application for a Certificate of Approval (Air) and all supporting information dated August 21, 2003, signed by D. Clifford.

In accordance with Section 139 of the Environmental Protection Act, R.S.O. 1990, Chapter E-19, as amended, you may by written notice served upon me and the Environmental Review Tribural within 15 days after receipt of this Notice, require a hearing by the Tribunal. Section 142 of the Environmental Protection Act. provides that the Notice requiring the hearing shall state:

1. The portions of the approval or each term or condition in the approval in respect of which the hearing is required, and;

The grounds on which you intend to rely at the hearing in relation toeech portion appealed. 2.

The Notice should also include:

- 3. The name of the appellant;
- The address of the appellant; 4.
- The Certificate of Approval number; 5.
- The date of the Certificate of Approval; 6.
- 7. The name of the Director;
- The municipality within which the works are located; 2

And the Notice should be signed and dated by the appellant.

This Notice must be served upon:

Time Secretary" Environmental Review Tribunal

The Directory Section 9, Environmenici Protection Act

Page 1 - NUMBER 9365-5YWQFU

2300 Yonge St., 12th Floor P.O. Box 2382 Toronto, Ontario M4P 124

1

2

AND

Ministry of Environment and Energy 2 St. Clair Avenue West, Floor 12A Teronto, Ontario M4V 115

* Further information on the Environmental Review Tribunal's requirements for an appeal can be obtained directly from the Tribunal at: Tel: (416) 314-4600, Fax: (416) 314-4506 or www.ert.gov.on.ca

The above noted works are approved under Section 9 of the Environmenial Protection Act.

- DATED AT TORONTO this 13th day of May, 2004

Neil Parrish, P.Eng. Director Section 9, Environmental Protection Act

QN/

c: District Manager, MOE Peterborough Linda Elliott, SGS Lakefield Research Limited

Page 2 - NUMBER 9365-5YWQFU



لليلت ألتوليا ألاتين الشابة السابل تتسال ألاتيان ألإشال

Ministry Ministère of the de Environment l'Environnement AMENDED PROVISIONAL CERTIFICATE OF APPROVAL WASTE DISPOSAL SITE NUMBER A340901

The Corporation of the Township of Douro-Dummer 894 South Street, Box 92 Warsaw, Ontario KOL 3A0

Site Location: Stoney Lake Road Waste Disposal Site Lot 21, Concession 4 Douro-Dummer Township, County of Peterborough

You have applied in accordance with Section 27 of the Environmental Protection Act for approval of:

a 1.6 hectare landfill within a 4.25 hectare site

For the purpose of this Certificate of Approval and the terms and conditions specified below, the following definitions apply:

- (a) "Act" means the Environmental Protection Act, R.S.O. 1990, C.E-19, as amended;
- (b) "Buffer" means those lands between the limit of fill and the boundaries of the property owned by the Owner, that shall in no instance be less than 30 metres;
- (c) "Certificate" means this Provisional Certificate of Approval;
- "Director" means Director, Environmental Assessment and Approvals Branch, Ontario Ministry of the Environment;
- (e) "District Manager" means District Manager, Peterborough District Office, Ontario Ministry of the Environment;
- "Limit of Fill" means the area in which waste is approved for final disposal according to this Certificate;
- (g) "Ministry" and "MOE" means the Optanio Ministry of the Environment; and
- (1) "OWRA" means the Ontario Water Resources Act, R.S.O. 1990, c. O.40, as amended;
- (i) "Owner" or "Operator" means the owner of a Site or the person responsible for managing the farming operations on a Site on behalf of the Owner.

Page 1 - NUMBER A340901

- "PWQO" means the Provincial Water Quality Objectives included in the July 1994 publication entitled Water Management Policies, Guidelines, Provincial Water Quality Objectives, as amended from time to time;
- (s) "RUP" means the Reasonable Use Policy (Guideline B-7) of the Ministry of the Environment; and
- (i) "Site" means the 4.25 hectare property located at east half, lot 21, Concession 4, Township of Duoro-Dummer Township, County of Peterborough.

You are hereby notified that this approval is issued to you subject to the terms and conditions putlined below:

TERMS AND CONDITIONS

General

- This Provisional Certificate of Approval supersedes and replaces Provisional Certificate Number A340901 issued September 17, 1982.
- Except as otherwise provided by these Conditions, the Site shall be closed and maintained, and all clean-up, grading and seeding activities shall be undertaken in accordance with the Application for a Certificate of Approval for a Waste Disposal Site dated April 7, 2002, and supporting documentation, and plans and specifications listed in Schedule "A".
- The requirements specified in this Certificate are requirements under the Act. Issuance of this Certificate in no way abrogates the Owner's legal obligations to take all reasonable steps to avoid violating other applicable provisions of this legislation and other legislation and regulations.
- 4. The requirements of this Certificate are severable. If any requirements of this Certificate, or the application of any requirement of this Certificate to any circumstance, is held invalid, the application of such requirement to other circumstances and the remainder of this Certificate shall not be affected in any way.
- The Owner must ensure compliance with all terms and conditions of this Certificate. Any non-compliance constitutes a violation of the Act and is grounds for enforcement.
- (a) The Owner shall, for hwith upon request of the Director, District Manager, or Provincial Officer (as defined in the Act), furnish any information requested by such persons with respect to compliance with this Certificate, including but not limited to, any records required to be kept under this Certificate; and

Page 2 - NUNGER A340901

(b) In the event the Owner provides the Ministry with information, records, documentation or notification in accordance with this Certificate (for the purposes of this condition referred to as "Information"),

- (i) the receipt of Information by the Ministry;
- (ii) the acceptance by the Ministry of the Information's completeness or accuracy; or
- (iii) the failure of the Ministry to prosecute the Owner, or to require the Owner to
- take any action, under this Certificate or any statute or regulation in relation to the Information;

shell not be construed as an approval, excuse or justification by the Ministry of any act or emission of the Owner relating to the Information, amounting to non-compliance with this Certificate or any statute or regulation.

- The Owner shall allow Ministry personnel, or a Ministry authorized representative(s), upon presentation of credentials, to;
 - (a) carry out any and all inspections authorized by Section 156, 157 or 158 of the Act, Section 15, 16 or 17 of the OWRA, or Section 19 or 20 of the Pesticides Act, R.S.O., 1990, as amended from time to time, of any place to which this Certificate relates; and,
 - (b) without restricting the generality of the foregoing, to:
 - enter upon the premises where records required by the conditions of this Certificate are kept;
 - (ii) have access to and copy, at reasonable times, any records required by the conditions of this Certificate;
 - (iii) inspect at reasonable times any facilities, equipment (including monitoring and control equipment), practices, or operations required by the conditions of this Certificate; and
 - (iv) sample and monitor at reasonable times for the purposes of assuring compliance with the conditions of this Certificate.
- 8. Where there is a conflict between a provision of any document referred to in Schedule "A", and the conditions of this Certificate, the conditions in this Certificate shall take precedence. Where there is a conflict between the documents listed in Schedule "A", the document bearing the most recent date shall prevail.
- Any information relating to this Certificate and contained in Ministry files may be made available to the public in accordance with the provisions of the Freedom of Information and Protection of Privacy Act, R.S.O. 1990, C. F-31.
- 10. All records and monitoring data required by the conditions of this Certificate must be kept on the Owner's premises for a minimum period of five (5) years from the date of their creation.

Pege 3 - NUMBER A340901

- (a) The Owner shall notify the District Manager in writing within thirty (30) days of becoming aware of any of the following changes:
 - (i) change of Owner/Operator of the Site or both: and
 - (ii) address of the new Owner or change of address.
 - (5) In the event of any change in ownership of the Site, the Owner shall notify in writing the succeeding owner of the existence of this Provisional Certificate of Approval, and a copy of such notice shall be forwarded to the Director.

· Certificate of Probibition / Registration on Title

- 11. Pursuant to Section 197 of the Act, neither the Owner nor any person having an interest in the Site shall deal with the Site in any way without first giving a copy of this Certificate to each person acquiring an interest in the Site as a result of the dealing. The Owner shall:
 - (a) Within sixty (60) calendar days of the date of this Certificate, submit to the Director for the Director's signature two (2) copies of a completed Certificate of Prohibition containing a registerable description of the Site, in accordance with Form 1 of O. Regulation 14/92 (Document General - Form 4 - Land Registration Reform Act); and
 - (z) Within ten (10) calendar days of receiving the Certificate of Prohibition signed by the Director, register the Certificate of Prohibition in the appropriate Land Registry Office on title to the Site and submit to the Director immediately following registration the duplicate registered copy.

Site Operations

- 13. The Site shall not receive waste for landfilling.
- 14: The Owner shall close the Site by:
 - removing all remaining waste from the surface of Site, including all litter accumulated outside the Limit of Fill;
 - (b) grading of the property;
 - (c) placement of final cover, and
 - (d) seeding of the cover material with vegetation as soon as practical;

all as described in Item 2 of Schedule "A".

- 15. The Site closure shall be carried out in a manner which protects adjacent properties, nearby water courses and natural drainage paths from Site surface runoff.
- 16. (2) The Owner shall maintain the Site in a manner which ensures the health and safety of all persons and the protection of the environment through active prevention of any possible environmental adverse effects, including but not be limited to soil crossion into natural watercourses, litter, vectors and vermin.

-

(b) If at any time problems such as vectors or vermin are generated at the Site, the Owner shall take appropriate, immediate remedial action to eliminate the problem.

Inspections

Martin martin - martin - martin - martin - martin - martin - martin -

Les and and and

- 17. The Owder sizell conduct Site inspections according to the following schedule:
 - (ε) every two (2) weeks for a six (6) month period following the application of final cover and vegetation;
 - (b) meeting for the period from six (6) to twelve (12) meating following the application of final cover and vegetation;
 - (c) quarterly following one (1) year after application of final cover and vegetation; and
 - (d) at the discretion of the District Manager following two (2) years after application of final cover and vegetation.
- 18. The Site inspections shall consist of:
 - (a) a visual inspection of
 - (i) integrity of the landfill cover;
 - (ii) buffer area and adjacent properties;
 - (iii) entrance gate and perimeter fencing;
 - (iv) monitoring wells;
 - (v) storm water system
 - (b) visual scan for evidence of leachate breakout/seepage; and
 - (c) litter pick-up
- 19. The Owner shall record the following information from the site inspection in a log book:
 - (a) date of inspection;
 - (b) Site personnel conducting the inspection;
 - (c) areas inspected;
 - (d) deficiencies noted during the inspection:
 - (e) remedial action initiated as a result of noted deficiencies; and
 - (i) date that deficiencies were rectified.

Groundwater and Surface Water Monitoring

- 20. The Owner shall monitor groundwater and surface water according to the environmental monitoring program outlined in Schedule "B". Changes to Schedule "B" must be approved by the District Manager.
- The Owner shall ensure that all monitoring wells which form part of any monitoring program are protected from damage. Any groundwater monitoring wells that are damaged shall be repaired, replaced for inwith or property abandoned.

Page 5 - NUMBER A340901

22. In the event that the results of the monitoring program show an exceedance of an indicator parameter trigger level, the Owner shall notify the District Manager as soon as reasonably possibly and shall immediately conduct an investigation into the cause and the need for implementation of remedial or contingency actions in accordance with Schedule "C".

Annual Reports

. Therease

PSYMA Parts

ATRUST.

NY KANAMAT

The string of

- 23. By March 31 of each year, the Owner shall submit to the District Manager an annual monitoring report for the Landall which shall include as a minimum, the following:
 - (a) a drawing(s) of the Landfill indicating all groundwater and surface water monitoring locations;
 - (5) tables outlining monitoring locations, analytical parameters sampled and the frequency of sampling and measurements;
 - (c) an analysis and interpretation of the groundwater and surface water monitoring data, a review of the adequacy of the monitoring programs, conclusions of the monitoring data, and recommendations for any changes in monitoring programs that may be necessary;
 - (d) an assessment of surface water quality in respect to the FWQO; and
 - (e) an assessment of groundwater quality in relation to the Guideline and the Ontario Drinking Water Standard.
- 24. In the event that the results of the monitoring program are such that an off-site exceedance of the RUP, Ontario Drinking Water Standard or PWQO can reasonably be predicted to occur, the Owner shall include in the annual report:
 - (a) the details of any such predicted off-site exceedance, including the assumptions upon which the prediction is based;
 - (b) a discussion of the modifications, if any, to intended operations which would be necessary to prevent the predicted off-site exceedance;
 - (c) a discussion of the modifications, if any, which should be made to the monitoring program; and
 - (d) a discussion of other mitigation measures or contingency actions, if any, which may be necessary to prevent off-site impacts.

Schedule "A"

This Schedule "A" forms part of this Provisional Certificate of Approval.

lud

.171

. 1

- Application for a Provisional Certificate of Approval for a Weste Disposal Site signed by Mr. David Clifford, C.A.O. Clerk-Treasurer, Township of Douro-Dummer, dated April 07, 2002.
- Closure Plan, Stoney Lake Road (North) Waste Disposal Site, prepared by Lakefield Research Limited, dated September 2000.
- Township of Douro-Dummer, Report Addendum, prepared by Lakefield Research Limited, dated March 31, 2003.
- Transfer/Deed of Land for Part of Lot 21, Concession 4, designated as Parts 1 & 2, Plan 45R-10681, dated February 27, 1996.
- Memo from B.W. Metcalf, MOE, Water Resources Unit Surface Water, Technical Support Section, Eastern Region, Re: Closure Plan review comments, dated March 19, 2001.
- Memo from S. Ryan, MOE, Technical Support Section, Eastern Region, Re: Closure Plan review comments, dated June 13, 2001.

Page 7 - NUMBER A340901

Schedule "B"

Groundwater Monitoring Program

A Statistics

Villane u

The Contraction

Sampling Location	Parameters	Frequency
Short Suite Monitoring Wells: TW1-1, TW1-2, TW2-1, TW2-2, TW3-1, TW3-2, TW4-1, TW4-2, TW5-1, TW5-2	water level, pH, alkalinity, ammonia (Total), BOD, COD, calcium, chloride, conductivity, hardness, iron, magnesium, manganese, niurate, nicite, pH, potassium, socium, TDS, TKN, TOC	semi-annual basis (spring and fall)
Extended Suite Monitoring Wells: TW6-1, TW6-2, TW7-1, TW7-2, TW8-2, TW9-1, TW9-2	short suite parameters plus: arsenic, barium, boron, chromium, DO, flourene, lead, mercury, phenois, selenium, total cyanide, unionized ammonia, ninc	semi-annual basis (spring and fall)
VOC Monitoring Wells: TW2-2, TW6-2	In addition to the above noted parameters, these wells will also be analyzed for VOCs	semi-annual basis (spring and fall)

Surface Water Monitoring Program

Sampling Location	Parameters	Frequency
SW1, SW3, SW4, SW8	pH, conductivity, dissolved oxygen, temperature, velocity, alkalinity, chloride, conductivity, iron, manganese, phenols	three times per year (spring runoff, low flow period and late fall flow period)

.

Landfill Gas Monitoring

F

Sampling Location	Parameters	Frequency
TW-1, TW-2, TW-3, TW TW-5	-4. Inthese	semi-annually concurrent with groundwater sampling

Schedule "C" Contingency Plan

Tier I - "Alert"

If the downstream concentration of any of the defined trigger mechanism parameters exceeds the 75th percentile of the upstream results in a given sampling year, then the trigger is activated. If the exceedance occurs three sampling events in a row, then Tier II is activated.

Tier II - "Confirmation"

Sampling shall be conducted on a monthly basis for three (3) months. If the exceedance is confirmed, the Owner shall initiate discussion with the MOE to define the optimum course of remedial action with six (6) months of the sotivation of the Tier II trigger.

Tier II - "Compliance"

Implementation of the remedial actions as agreed upon with the MOE.

The reasons for the imposition of these terms and conditions are as follows:

The reason for Conditions 1, 3, 4, 5, 8, 9, 10 and 11 is to clarify the legal responsibilities and obligations imposed by this Provisional Certificate of Approval.

The reason for Condition 2 is to ensure that this Site is closed in accordance with the application submitted by the Owner, and not in a manner which the Director has not been asked to consider.

The reason for Conditions 6 and 7 is to ensure that appropriate Ministry staff have ready access to the Site in order to confirm that the Site is has been closed and post-closure monitoring is undertaken according to this Certificate. The condition is supplementary to the powers afforded a Provincial Officer pursuant to the Act, the OWRA; and the Pesticides Act, as amended.

The reason for the Condition 12 is to prohibit any use being made of the lands after they cease to be used for waste disposal purposes within a period of twenty-five years from the year in which such land ceased to be used unless the approval of the Minister for the proposed use has been given. The purpose of this prohibition is to protect future occupants of the Site and the environment from any hazards which might occur as a result of waste being disposed of on the site. This prohibition and potential hazard should be drawn to the attention of future awners and occupants by the Certificate being registered on title.

The reason for Condition 13 is to clarify that the Owner is prohibited from depositing any additional waste on this Site.

The reason for Conditions 14, 15, 16, 17, 18, 19, 20, 21, 22 and 23 is to ensure that the Site is operated in a manner which does not result in a nuisance or a hazard to the health and safety of the environment or people.

This Provisional Certificate of Approval revokes and replaces Certificate(s) of Approval No. A540901 issued on September 17, 1982

In accordance with Section 139 of the <u>Environmental Protection Act</u>, R.S.O. 1990, Chapter E-19, as amended, you may by written notice served upon me and the Environmental Review Tribunal within 15 days after receipt of this Notice, require a hearing by the Tribunal. Section 142 of the <u>Environmental Protection Act</u> provides that the Notice requiring the hearing shall state:

The partients of the approval or each term or condition in the approval in respect of which the hearing is required, and;
 The grounds on which you intend to rely at the hearing in relation to <u>each</u> portion appealed.

The Notice should also include:

The name of the appellant;

Schitter.

ערייטונען

- The address of the appellant;
- The Certificate of Approval number;

The date of the Certificate of Approval;
 The name of the Director;

The municipality within which the waste disposal site is located;

And the Notice should be signed and dated by the copellant.

This Notice must be served upon:

 The Secretary*
 The Director

 Environmental Review Tribunal
 Secretary

 2300 Yonge St., 12th Floor
 Ministry of Environmental Reserve

 P.O. Box 2382
 AND

 Toronio, Ontario
 Toronio, Charle

 M4P 1E4
 M4V 1L5

* Further information on the Lavironmental Review Tribunal's requirements for an appeal can be obtained directly from the Tribunal at: Tel: (416) 314-4600, Fax: (416) 314-4506 or www.eft.gov.on.ca

The above noted waste disposal site is approved under Section 39 of the Environmental Protection Act.

DATED AT TORONTO this 11th day of September, 2003

THIS CERTIFICATE WAS MAILED 3 (Signed)

Iza Perrott, P.Eag. Director Section 39, Environmental Protection Act

 \overline{VP}

c:

the sector

h

8.

District Manager, MOE Peterborough Linda Elliot, SGS Lakefield Research Limited 🗸 Ministry of the Environment and Climate Change

P.O. Box 22032 Kingston, Ontario K7M 8S5 613/549-4000 or 1-800/267-0974 Fax: 613/548-6908 Ministère de l'Environnement et de l'Action en matière de changement climatique

C.P. 22032 Kingston (Ontario) K7M 8S5 613/549-4000 ou 1-800/267-0974 Fax: 613/548-6908



MEMORANDUM

July 30, 2014

- TO: Chris Johnston Senior Environmental Officer Peterborough District Office Eastern Region
- FROM: Greg Faaren Hydrogeologist Technical Support Section Eastern Region
- RE: Stoney Lake Road Waste Disposal Site, 2013 Monitoring Report Lot 21, Concession IV, Geographic Region of Duoro Township of Duoro-Dummer, County of Peterborough, A340901

Purpose

I have reviewed the hydrogeologically pertinent sections of the document entitled "2013 Groundwater Monitoring Report, Stoney Lake Road Transfer Station, Township of Douro-Dummer, County of Peterborough, Project No. G024388 E1" dated March 2014 and prepared by Geo-Logic Inc. (GLI). This report was provided on behalf of Township of Douro-Dummer to fulfill the requirements of the Provisional Environmental Compliance Approval (ECA) for the site. I offer the following comments for your consideration.

Summary

- The Stoney Lake Road waste disposal site was closed in 2003 and final cover was applied to the waste mound in 2005. The site is currently operated as a waste transfer station.
- The Ministry applies Guideline B-7 Reasonable Use to all operating waste disposal sites, and sites that closed post 1986. Therefore Guideline B-7 is applicable to the Stoney Lake Road waste disposal site. GLI did not complete a Guideline B-7 Reasonable Use assessment as part of the 2013 annual monitoring report. A Reasonable Use assessment should be conducted as part of each annual report.
- GLI reports that several exceedances of the Ontario Drinking Water Quality Standards, Objectives and Guidelines (ODWSOG) were in the downgradient monitoring wells at the site in 2013. As such, the site is not in conformance with Guideline B-7. It is recommended that additional investigations be conducted to determine the extent of the leachate plume. Consideration should also be given to acquiring lands for a Contamination Attenuation Zone (CAZ) to the east of the landfill.

- The primary pathway for leachate migration is within the overburden and shallow bedrock to the east and southeast of the waste mound. Leachate impacted groundwater flows to the east from the waste mound, and is likely discharging to Lyon's Creek. The extent of the leachate plume is not delineated. It is recommended that additional monitoring wells be installed downgradient of the waste mound to better assess the quality of the groundwater immediately prior to discharging to Lyon's Creek. It is also recommended that groundwater in these wells be analyzed for the same suite of parameters as the surface water samples and with detection limits commensurate with the Provincial Water Quality Objectives (PWQO).
- GLI reports that methane was detected at monitoring well TW4-1. GLI reports that methane was not detected in the remaining monitoring wells. It is my understanding that passive landfill gas vents have been installed at the site; however the location of the vents were not provided in the report. It is also unknown if any landfill gas monitoring was conducted at the vents. The locations of the methane vents should be shown on the attached site plan and any monitoring data from the vents should be included as part of the annual report.
- Methane monitoring was not conducted in the on-site building. Given the concentrations of methane observed in some of the on-site monitoring wells, methane monitoring should be conducted in the on-site building.
- GLI indicates that there are some potential issues with the elevations of some of the monitoring wells. As such, GLI recommends that all of the wells at the site be surveyed by a licensed surveyor in 2014. I have no objections to this recommendation.
- GLI notes that as the background well TW8-2 has been repeatedly dry, a new background well is to be established at the site in 2014. I have no objections to this recommendation.
- It is recommended that historical groundwater sampling data and methane monitoring data be included as part of each annual report. The data should be provided in both hard copy and electronic format as well. It is also recommended that detailed trend analysis be conducted on the data as part of each annual report.
- It is recommended that additional hydrogeological information such as hydraulic conductivities and horizontal hydraulic gradients be provided as part of each annual monitoring report. Details regarding the type of material used to cap the landfill must also be provided.
- It is recommended that the figures provided in the report include the limits of the landfill site boundaries to better show the location of the site with respect to the monitoring well network and nearby site features.
- GLI recommends sampling the groundwater from all monitoring wells two (2) times per year for the parameters listed in Column 1 and 2 of Schedule 5 of the Landfill Standards Guideline (MOE, 1998) and the parameters listed in the ECA for the site. The reporting frequency is to be annual. I have no objections to this recommendation.

As per the MOE's November 2010 Monitoring and Reporting for Waste Disposal Sites Technical Guidance Document, a Monitoring and Screening checklist is to be submitted with all 2011 annual monitoring reports. In reviewing the Stoney Lake Road waste disposal site report, it is noted that the checklist was not included. It is recommended that the 2014 report, and all subsequent future reports include a completed and signed checklist.

Environmental Compliance Approval (ECA)

The Stoney Lake Road waste disposal site previously operated under Provisional ECA A341004, however, the site stopped accepting waste in 2003 and began closure activities at that time. Final capping was reportedly completed in 2005. The site is located in Lot 21, Concession IV, Geographic Region of Duoro, Township of Douro-Dummer. The site is licensed for a 1.6 ha landfill within a 4.25 ha site. A groundwater monitoring program was implemented for the site as part of the post closure plan. The site currently operates as a waste transfer station.

According to MOE's November 2010 Monitoring and Reporting for Waste Disposal Sites Technical Guidance Document, and as communicated by the ministry (through webinars and information distributed in coordination with the Ontario Waste Management Association both last year and earlier this year), a Monitoring and Screening checklist is to be submitted with all annual monitoring reports, commencing in 2011. In reviewing the Stoney Lake Road waste disposal site report, it is noted that the checklist was included but was not completed or signed.

Geology

The consultants previously described the geology of the site as:

- A sand till unit;
- A silt to clay unit; and
- A limestone bedrock unit (Trenton-Black River Group).

The depth of overburden at the site is variable but is typically less than 5 m in thickness.

Hydrogeology

GLI provides limited information regarding the physical hydrogeological characteristics of the site. GLI reports that groundwater flow occurs within the deeper overburden and shallow fractured bedrock. Groundwater flows to the east to southeast towards a local wetland. No information regarding the horizontal hydraulic gradients or hydraulic conductivities on-site was provided in the report.

GLI reports that there are currently fifteen (15) nested monitoring wells at the site, however in 2013 groundwater samples were unable to be collected from wells TW-3-2, TW-4-2, TW-8-1 and TW-8-2.

GLI indicates that there are some potential issues with the elevations of some of the monitoring wells. As such, GLI recommends that all of the wells at the site be surveyed by a licensed surveyor in 2014. GLI also notes that as the background wells TW8-2 has been repeatedly dry, a new background well is to be established at the site in 2014.

Background Water Quality

GLI has used monitoring wells TW8-1 and TW8-2 to represent background water quality for the site. These monitoring wells are located hydraulically upgradient of the waste piles and are considered representative of background conditions. GLI reports that groundwater samples were unable to be collected from wells TW8-1 and TW8-2 in 2013 as these wells were dry.

Leachate

GLI reports that monitoring wells TW2-2, TW3-1 and TW4-1 are showing elevated concentrations of several leachate indicator parameters. GLI reports that concentrations of one (1) or more of hardness, iron, manganese and dissolved organic carbon (DOC) exceeded the ODWSOG on at least one (1) occasion in 2013 from wells TW2-2, TW3-1 and TW4-1.

Downgradient Water Quality

The primary pathway for leachate migration is inferred to be within the deeper overburden and shallow bedrock in a northeasterly direction. GLI reports that concentrations of one (1) or more of alkalinity, DOC, iron, total dissolved solids (TDS) and manganese exceeded the ODWSOG on at least one (1) occasion in 2013 in monitoring wells TW5-1, TW5-2, TW6-1, TW6-2, TW7-2, TW9-1 and TW9-2. It is noted that monitoring wells TW6-1, TW6-2 and TW7-2 are located at the downgradient property boundary. The extent of the impacts beyond wells TW6-1, TW6-2, and TW7-2 is not known

It is noted that historical data and trend analysis of the historical and current data were not provided in the report. Trend analysis is required to determine if concentrations of contaminants at this site are decreasing following capping of the landfill.

The results of the volatile organic compound (VOC) analyses conducted on the samples from the monitoring wells indicated that no VOCs were observed in any downgradient monitoring wells during the 2013 sampling events. As such, GLI reports that there were no exceedances of the ODWSOG for VOC parameters.

Groundwater/Surface Water Interaction

The site plans provided by GLI indicate that Lyon's Creek is located off-site to the northeast, east and southeast of the waste mound. GLI reports that groundwater flows towards Lyon's Creek. Therefore there is the potential that shallow groundwater discharges to the creek. The downgradient monitoring wells are showing leachate impacts and therefore there is the potential for groundwater to impact nearby surface water features.

Potable Groundwater Sampling

GLI indicates that there are no potable water wells located immediately downgradient of the landfill. There are also no water supply wells located between the landfill and Lyon's Creek. Therefore no residential water wells were sampled as part of the monitoring program.

Guideline B-7 Reasonable Use

GLI has not conducted a Reasonable Use assessment as previous MOE review comments dated January 17, 2006 indicated that Guideline B-9 was applicable to this site. Current Ministry policy indicates that Guideline B-7 applies to operating waste disposal sites and to site closed post 1986. Therefore Guideline B-7 Reasonable Use is applicable to the site. The data provided by GLI shows that several downgradient monitoring wells are showing leachate impacts at concentrations above the ODWSOG. Therefore the site is not in conformance with Guideline B-7.

Trigger Mechanisms/Contingency Plans

GLI indicates that groundwater is likely discharging to Lyon's Creek located to the northeast, east and southeast of the site. As such, GLI has provided trigger mechanisms and contingency plans based on surface water issues.

Final Cover

The landfill site was closed in 2003. Final capping of the landfill was completed in 2005, however details of the materials used for the capping were not provided.

Landfill Gas Monitoring

Monitoring of the landfill gases generated at this site is conducted twice per year (i.e. spring and fall) by GLI. GLI reports that methane monitoring was conducted at the accessible monitoring wells. GLI reports that methane was detected at monitoring well TW4-2 (5 and 10 % by volume for the spring and fall monitoring events, respectively). GLI reports that methane was not detected in the remaining monitoring wells. However, it is noted that monitoring wells are not ideally suited for landfill gas monitoring.

It is my understanding that passive gas vents were previously installed at the site. However, the locations of these vents were not shown on the site plan provided. It is also unknown if methane monitoring was conducted at these vents. I also note that GLI does not indicate if methane monitoring was conducted in the on-site building.

Groundwater Monitoring

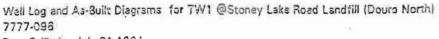
GLI recommends sampling the groundwater from all monitoring wells two (2) times per year (i.e. spring and fall) for the parameters listed in Column 1 and 2 of Schedule 5 of the Landfill Standards Guideline (MOE, 1998) and the parameters listed in the ECA for the site. The reporting frequency is to be annual.

Greg Faaren, P.Geo. GF/gl

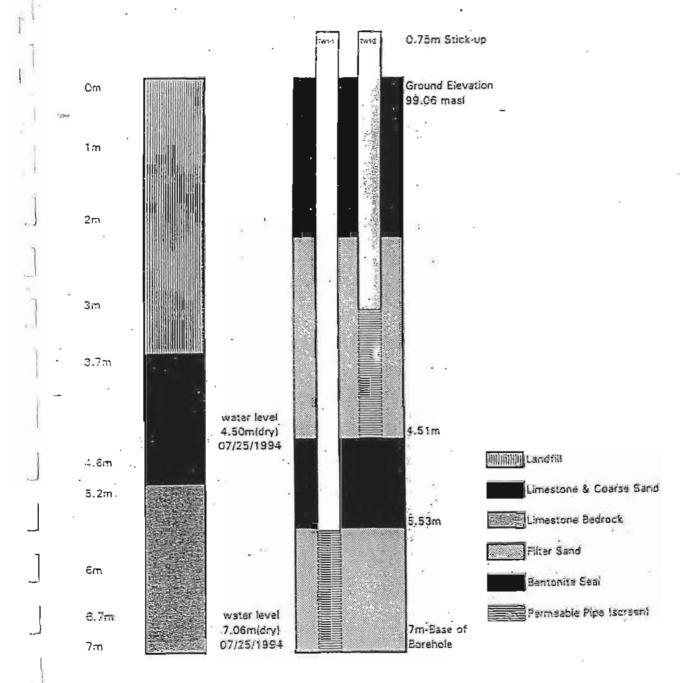
- c: Laurel Rudd File No. GW PB DD C4 01 03 (A340901) GF/IDS# 6346-9AYLHZ / 1783-9KHR4Z
- ec: Gillian Dagg-Foster Jim Martherus

Appendix B Monitoring Wells and Borehole Details

GHD | Stoney Lake Transfer Station Monitoring Report -11212878-01 (01)

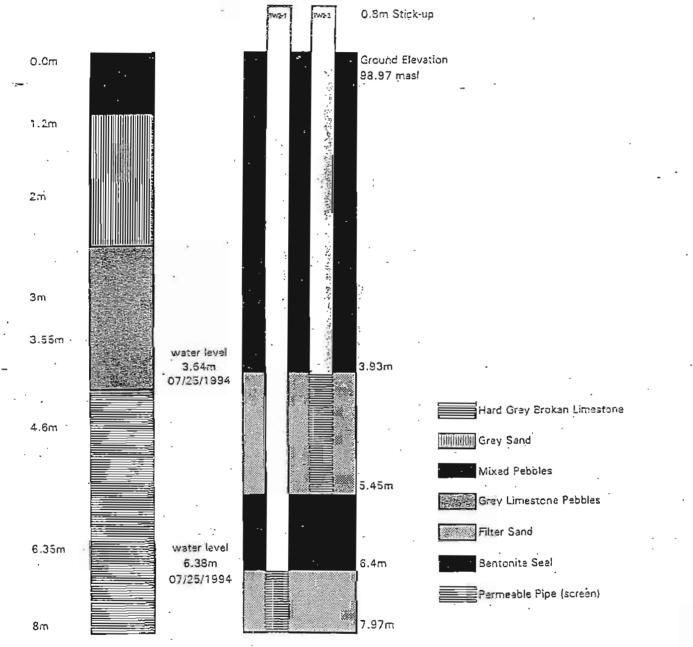


Dare Drilled: July 21 1994



Not to Scale

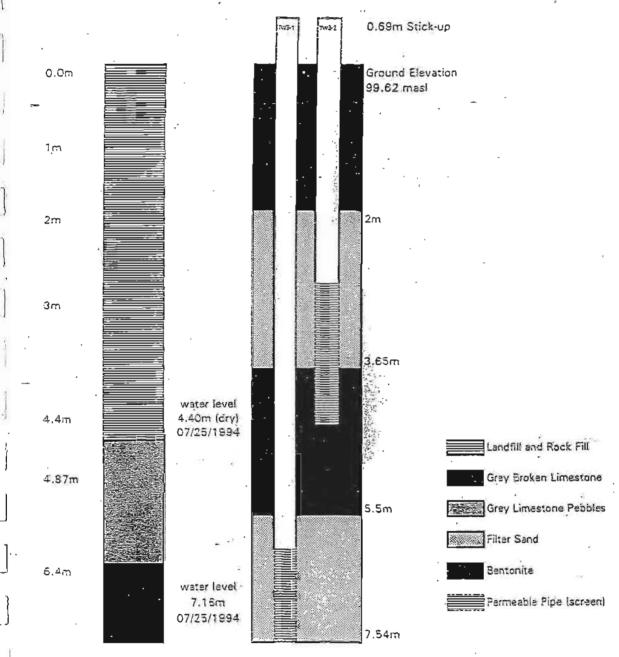
Well Log and As-Built Diagrams for TW2 @Stoney Lake Road Landfill (Douro North) 7777-096 . Date Drilled: July 21 1994



No: to Scale

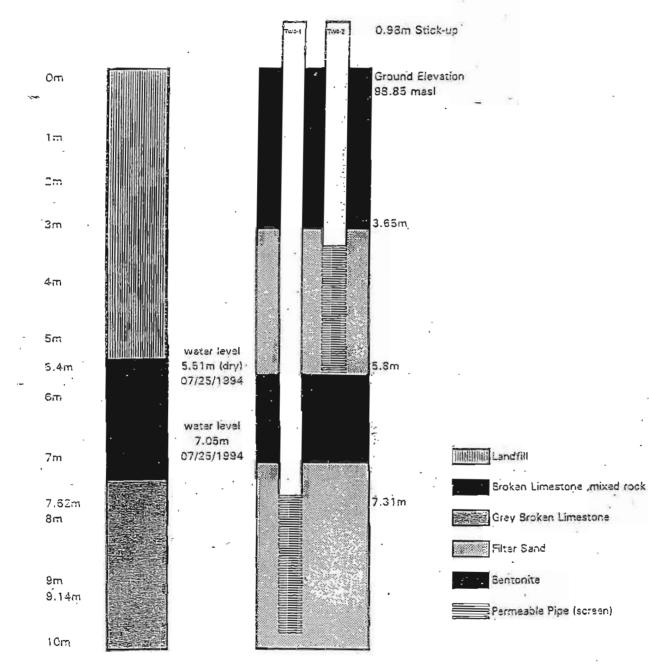
Well Log and As-Built Diagrams for TW3 @Stoney Lake Road Landfill (Douro North) 7777-096

Data Drilled: July 21 1994



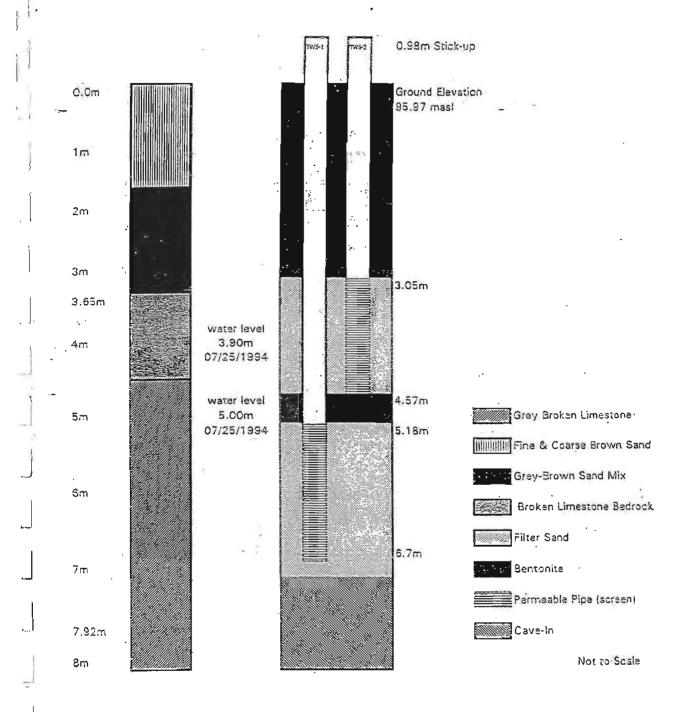
Not to Scale





Not to Scale

Well Log and As-Built Diagrams for TW5 @Steney Lake Road Landfill (Dours North) 7777-096 Date Drillad: July 21 1984



BOREHOLE LOG TW 5-1	PROJECT NAME DOURO NORTH LANDFILL SITE	LOGGED BY D. BUCHOLTZ
DRILLING METHOD	PROJECT No DATE DRILLED 7777-225 NOV 18, 1995	ELEVATION SCALE 95.258 NTS
Image: Strate of the strate		SUZUC HTS SAMPLE COMMENTS Stick-up is 0.86m Water measurement taken ofter completion of well installation Wells were dedicated at completion of drilling with Waterra tubing and foot valves. Protective casing with lock was installed and cemented in picce. 1 1/4"PVC schedule 20 pipe and screen was installed. Screen is 5" (1.52m) in length. 5.13m bottom of hole
ENVIRONMENTAL SERVICES	Ĺ 2	85 CONCESSION STREET AKEFIELD, CHTARIO, CAMADA 1, 132 AVENUE CHUMACHER, CNTARIO, CAMADA

.

.

1

•

-

۰.

. .

.

F:\prajects\7-226\dtw6-1.dwg Feb/11/97 ~ 1050

DRULING METHOD AUGERS PROJECT No DATE DRULED ELEVATION SCALE NTS 7777-223 NOV 17, 1995 9 SAMPLE NTS 8 Drating scale Protective adjust and the scale NTS 9 Drate two adjust and the scale Protective adjust and the scale NTS 9 Drate two adjust and the scale Protective adjust and the scale NTS 10 SAND loase brown Notive nit Notive nit Ntstalled and two adjust adjust adjust and two adjust and two adjust and two adjust and	BOREHOLE LOG	T₩ 62 Pi	ROJECT NAME OURO NORTH L	ANDFILL SITE	LOGGED	D. BUCHOLTZ
A A		<u> </u>				
Idekting cosing Stakup is 0.87m Image: status in the installation of	E STRAT- STRATIGRAPHIC D	ESCRIPTION				COMMENTS
1 Description Bertrante 2 SAND loose brown Indive fill 3 SEDBOCK fractured limestone Indive fill 4 SEDBOCK fractured limestone Protective analysis 5 Setting with Nuterra tubing end foot valves. 6 State of the setting with loose. Protective analysis 7 Setting with valuers. Protective analysis 6 Setting with valuers. Protective analysis 7 Setting with valuers. Protective analysis 8 Setting with valuers. Protective analysis 10 Setting with valuers. Protective analysis 11 Setting with valuers. Protective analysis 12 Setting with valuers. Protective analysis 13 Setting with valuers. Protective analysis		<i>.</i> ·	protective locking cosing			
1 at completion of		<u> </u>	cement			taken after compliation of well installation
BEDROCK tractured limestone Protective caling with lock was installed and companies in protective casing with lock was installed in place. 2* PVC schedule 20 pipe on accreme was installed. Screen is 3* (1.52m) in length. 10			notive fil			at completion of drilling with Waterra
-6 -7 <td< td=""><td>BEDROCK fractured in</td><td>mestone</td><td></td><td><u>//////€</u>//////////////////////////////</td><td></td><td>lock was installed and</td></td<>	BEDROCK fractured in	mestone		<u>//////€</u> //////////////////////////////		lock was installed and
17			 		<i>.</i>	olpe and screen was installed
1a						(1.52m) in l≥ngth.
12 13 14 14 15 15 15 15 16 16 17 185 CONCESSION STREET 18 CONCESSION STREET 185 CONCESSION STREET 19 185 CONCESSION STREET 185 CONCESSION STREET 10 185 CONCESSION STREET 185 CONCESSION STREET 10 185 CONCESSION STREET 185 CONCESSION STREET 10 185 CONCESSION STREET 185 CONCESSION STREET 11 14 110 110						
13 14 15 15 15 17 13 19 13 19 14 10 15 10 16 11 17 12 18 11 19 12 10 13 110 14 111 15 112 15 113 10 113 10 113 10 114 10 115 10 116 11 117 11 118 11 119 11 110 11 111 11 111 11 111 11 111 11 111 11 111 11 111 11 111 11 111 11 111 11 111 11 111		<u> </u>		:		
LAKEFIELD RESEARCH LAKEFIELD RESEARCH LAKEFIELD RESEARCH LAKEFIELD LAKEFIELD RESEARCH LAKEFIELD LAKEFIELD RESEARCH		`				
LAKEFIELD RESEARCH LAKEFIELD RESEARCH LAKEFIELD RESEARCH LAKEFIELD RESEARCH LAKEFIELD LAKEFIELD LAKEFIELD LAKEFIELD LAKEFIELD LAKEFIELD LAKEFIELD LAKEFIELD LAKEFIELD LAKEFIELD LAKEFIELD RESEARCH LAKEFIELD					,	
LAKEFIELD RESEARCH LIMITED 185 CONCESSION STREET LAKEFIELD, ONTARIO, CAMADA 23, 181 AVENUE						
RESEARCH LAKEFIED, CHITAFIC, CAMADA						
RESEARCH LAKEFIELD, CHITAFIC, CAMADA 21, 14 AVENUE		•			-	
ENVIRONMENTAL SERVICES	RESEARCH				LAKERED, 21, 1# AVE	, CNTAFIO, CAMADA NUE

-

~

k.

. .

]

_____.

٦

DRILLING WETHOD	ROJECT NAME DOURO NORTH LANDFILL SITE ROJECT No DATE DRILLED 7777-225 NOV 20, 1995	LOGGED BY D. BUCHOLTZ ELEVATION SCALE 94.315 NTS
E 2 STRAT- IGRAPHY STRATIGRAPHIC DESCRIPTION	CONSTRUCTION DETAILS	SAMPLE COMMENTS
0 Image: Organic SAND Cork brown with Organics 1 SAND Cork brown with Organics 3 SAND Orgy wet loose 3 SAND Orgy wet loose 4 Image: Organic Grace Gr	protective lacking casing	Stick-up is 0.92m Water measurement token after completion of well installation Wells were dedicated at completion of drilling with Waterra tubing and foot volves. Protective casing with lock was installed and cemented in place. 1 1/4"PVC schedule 80 pipe and screen was installed. Screen is S' (1.52m) in length. 9.25m bottom of hole
ENVIRONMENTAL SERVICES		195 CONCESSION STREET LAKEFIELD, ONTARIO, CANADA 21, 151 AVENUE SCHUMACHER, ONTARIO, CANADA

· ~

BOREHOLE LOG # TW 7~2 DRILLING METHOD AUGERS	PROJECT NAME DOURO NORTH LANDFILL SITE PROJECT No DATE DRILLED 7777-225 NOV 20, 1995	LOGGED BY D. BUCHOLTZ ELEVATION SCALE 94.395 NTS
STRAT- STRATIGRAPHIC DESCRIPTION	CONSTRUCTION DETAILS	SAMPLE COMMENTS
0 Grgenic 1 SAND dark brown with Organics 3 SAND gray wet loose 3 SAND gray wet loose 5 Sand gray wet loose 5 Sand gray wet loose 6 Sand gray wet loose 7 BEECROCK fractured limestone 7 BEECROCK fractured limestone 10 Sand gray wet loose 11 Sand gray wet loose 12 Sand gray wet loose 13 Sand gray wet loose 14 Sand gray wet loose 15 Sand gray wet loose 16 Sand gray wet loose 18 Sand gray wet loose 19 Sand gray wet loose 11 Sand gray wet loose 12 Sand gray wet loose 13 Sand gray wet loose 14 Sand gray wet loose 15 Sand gray wet loose 16 Sand gray wet loose 17 Sand gray wet loose 18 Sand gray wet loose 19 Sand gray wet loose 19 Sand gray wet loose	protective locking casing	Stick-up is 1.02m Water measurement taken after completion of well installation Wells were dedicated at completion of drilling with Waterro tubing and foot valves. Protective cosing with lock was installed and cemented in place. 2" PVC schedule SO pipe and screen was installed. Screen is 3' (1.52m) in length. 4.27m bottom of hole
ENVIRONMENTAL SERVICES		135 CONCESSION STREET LAKEFIELD, ONTARIO, CANADA 21, 10 AVENUE SCHUMACHER, ONTARIO, CANADA

F:\projects\7-225\dtw7-2.dwg Feb/11/97 - 1110

. -

2	HOLE LOG # TW 8-1	PROJECT NAME DOURO NORTH LANDF		D. BUCHOLTZ
	AUGERS	PROJECT No DATE D 7777-225 NOV 3		ICN SCALE 100.094 NTS
THE STRAT-	STRATIGRAPHIC DESCRIPTI	ON CONSTRUCTIO	N SAMPLE	COMMENTS
		protective locking casing		Stick-up is 1.33m
	Crganic	cament bentonite		Water measurement taken after completion of well installation
	CLAY dork brown SAND grey with GRAVEL		-	Wells were dedicated at completion of drilling with Waterra
		bentonite		tubing and foot valves Protective cosing with lock was installed and
				cemented in place. 1 1/4°PVC schedule 8 pipe and screen was
	BEDROCK inschured limestone		-	installed. Screen is 5' (1.52m) in length.
		bentonite		10.97m bottom of hole
			·	
-19			· — — · — —	· · ·
			·	
ENVIRON	LAKEFIELD RESEARCH		LAKEFTEL	ESSICH STREET D, ONTARIO, CANADA ENUE HUE

:

F:\projects\7-225\dtw8-1.dwg Fab/11/97 - 1120

-

.

BOREHOLE LOG # TW 8-2	PROJECT NAME DOURO NORTH LANDFILL SITE	D. BUCHOLTZ
DRILLING METHOD AUGERS	PROJECT No DATE DRILLED 7777-226 NOV 30, 199	ELEVATION SCALE
E 2 STRAT- STRATIGRAPHIC DESCRIPTIO	N CONSTRUCTION DETAILS	SAMPLE COMMENTS
B Crganic 1 Crganic 1 CLAY dark brown 2 SAND grey with GRAVEL 3 SAND grey with GRAVEL 1 SAND grey with GRAVEL 3 SAND grey with GRAVEL 15 SAND grey with GRAVEL 10 SAND grey with GRAVEL 11 SEDROCK fractured limestane 12 SAND grey mith GRAVEL 13 SEDROCK fractured limestane 14 SEDROCK fractured limestane 15 SEDROCK fractured limestane 16 SEDROCK fractured limestane 17 SEDROCK fractured limestane 18 SEDROCK fractured limestane 19 SEDROCK fractured limestane	DETAILS protective locking cosing Cement bentonite native fill native fill native fill niter sand niter sand notive fill	TIPE VALUE COMMENTS Stick-up is 1.33m Water measurement taken after completion of well installation Wells were dedicated at completion of dilling with Waterra tubing and foot valves. Protective casing with lock was installed and cemented in place. 2" PVC schedule 80 pipe and screen was installed. Streen is 5" (1.52m) in length. 4.32m bottom of hole
LAKEFIELD RESEARCH		135 CONCESSION STREET LAKEFIELD, ONTARIO, GANADA 21, 181 AVENUE
ENVIRONMENTAL SERVICES		SCHUMACHER, ONTARIO, CANADA

. F: \crokecis \7-225 \dtw8-2 dwn Foh /11 /07 _ 3700

11

DRILLING METHOD HOLLOW STEM AUGER	7777-371 AUGUST	DRILLED GROUND 1 F 19. 1997 N/A	ELEV. SCALE
E STRAT- STRATIGRAPHIC DESCRIPTION		DN SAMPLE	
		TYPE VALUE	COMMENTS
0 Image: CRGANIC, overburden 1 ORGANIC, overburden 2 STLT, fill, orev, wet 3 Image: CRGANIC, overburden 4 Image: CRGANIC, overburden 5 Image: CRGANIC, overburden 6 Image: CRGANIC, overburden 6 Image: CRGANIC, overburden 7 Image: CRGANIC, overburden 8 Image: CRGANIC, overburden 9 Image: CRGANIC, overburden <td< td=""><td>PROTECRVE CASING CEMENT BENTONITE BENTONITE</td><td></td><td>Drilling commenced C8: ODhrs, Aug 19/97 Welf instrumented with dedicated inertio pump upon completion. TW9-1 has 50MM PVC Schedule 40 riser pipe and 1.52m No.10 slatted screen Statted screen Statt</td></td<>	PROTECRVE CASING CEMENT BENTONITE BENTONITE		Drilling commenced C8: ODhrs, Aug 19/97 Welf instrumented with dedicated inertio pump upon completion. TW9-1 has 50MM PVC Schedule 40 riser pipe and 1.52m No.10 slatted screen Statted screen Statt

BOREHOLE	LOG BH9-2	PROJECT No D	DOURO ROAD LANDFILI ATE DRILLED IGUST 19, 1997	GROUND	FIELD RESEARCH LIMITED	
				M/7	NTS	
STRAT-	TIGRAPHIC DESCRIPTION	CONSTRU	ICTION L	SAMPLE	COMMENTS	
	INIC. overburden INIC. overburden IMI. arev. wet IM				Drilling commenced 13: 30hrs. Aug 19/97 Well instrumented with 'dedicated inertia pump upon completion. TW9-2 has 50MM PVC Schedule 40 riser pipe and 1.52m No.10 sibited screen. Water was encountered @ 1.83m (6ft) below grade. Bottom of hale at 3.51m (11.5ft) below grade.	
	KEFIELD SEARCH MITED			LAKEFIE 21, 1st A	CEBSION STREET LD, ONTARIO, CANADA VENLIE ICHER, ONTARIO, CANADA	

First Name	RelC	Dave Ol	if for d	Organizatio	wish	ip of	Drulo	- DUMME Provinge	Postal Code		Telephone	by W	Constructed ell Owner
Baqu Well Loc		inuth Sh	reet			Varsa	W	ON	Kahz	AO	11		
Address of	WellLo	cation (Street Nur	mber/Name)	06	1	ownship			Lot	-	Concessi	on	
		Tone Easting	, N	orthing	8	City/Town/Vi 966646 Janicipal Pl	ilage	7 ot Number		Provin Onta		Posta	l Code
and the second s	8 3 /	F 720	- in the second s	19 26 p		rd (see instr	uctions on the	a back of this form)	0.000000		1000	7.91	
General C	1	Most Comm	non Materia			er Materials		T	eral Description	-		Dep	oth (m/lt) To
DO-V		GRAVEL	-					læ	58.			0	2
TRA		SILT			CLA	1	_	507	7.			2	6
Gy.		EURY			5707			507	-7			6	2
pur	-	PILV						707-	7. 6	_		7	1.2
											-	_	
											-		1
Deoth S	et at (m/i	8	Annular Type of Sea	and the second		Volum	e Placed	After test of well yield,	Results of We water was:		d Testing aw Down	and a second	lecovery
From	To	·	(Material an				P/17?)	Clear and sand			Water Lev (m/lt)		Water Level (m/lt)
0	6	BENTON	atte					If pumping discontinu	ed, give reason:	Static	firmi	fermin	tunn
6	12	SAND				-				Level 1		1	
-								Pump intake set at (m/lt)	2		2	
-								Pumping rate (Vmin)	(GPM)	3		3	
Met	and all some lifes a	Construction	D Pu	iblic	Well Us	and the second se] Not used			4		4	
Rotary (Conventi	enitie (lanc	Do	vestock	Municip	at 🗌	Dewatering	Duration of pumping hrs +	min	5		5	
Boring		Digging	Imi 🗆	igation		& Air Conditi		Final water level end	of pumping (m/ll)	10		10	
Air perci	ussion	rulegh	the second se	dustrial her, <i>specify</i> _				If flowing give rate (i/	min / GPM)	15		15	
	1	Construction R		1	()		s of Well			20		20	
Inside Diameter (cm/in)	(Galva	Hole OR Material mized, Fibreglass, ete, Plastic, Steel)	Wall Thickness (cm/in)	From	(<i>m/ll</i>) To		ement Well	Recommended purn	ip depth <i>(m/it)</i>	25		. 25	
fermiñ	_	WETTC	Contraction	+3	1	- Test H		Recommended pure (Vmin / GPM)	ip rate	30		30	
-	1	91/11-		10	7	- Dewal	ering Wall ation and/or		10010	40		40	
	-						ning Hole	Well production (I/mi	n / GPM)	50		50	
	1						ruction)	Disinfected?		60		60	
		Construction R	ecord - Scri	een		Insuffic	cient Supply oned, Poor		Map of W	ell Loc	ation	1200	
Outside Diameter	Disetie	Material Galvanized, Steel)	Slot No.	1.	n (<i>m/i</i> t)	Water	Quality oned, other,	Please provide a map	p below following	instruct	ions on the	back.	
(cm/in)	A	MSTIC.	12	From	To 12	specify			SEE M	170	Arch	P	
1	1/0	0000	10	7	10	Other,	specify		M	n/	2		
	1	Water Det	alla			lole Diame		1	1	16)			
		pth Kind of Water Sas Other, spe	r: 🗌 Fresh	Untested		th (<i>m/l</i>)	Diameter (cm/in)		(plus	6)			
the state of the s		pth Kind of Water		Untested	D	12	6	(]					
		Bas Other, spe pth Kind of Water		Untested									
		Sas Other, spe											
Rusiness N	lame of	Well Contractor	or and Well	Technicia		tion all Contractor's	s Licance No.						
stat	71 5	iil Sum	pline	1		71719	71/						
Business A	ddress (Street Number/Na	(efm	1	M	MCK M	am	Comments:					
Province	01	Postal Code	Busines	s E-mail Ado	Iress	WIIIII	MIN						
Bus. Teleph	one No.	Inc. area code No	me of Well	Technician (Last Name.	Firet-Name)	1	Well owner's Date information package	Package Deliver	bd	Min Audit No.		
90500	110	+7919	Maun?	aller	gere	e		delivered	Work Completed			20	0302
Well Teshnik	ZH /	nce No. Signature	of Technicia	an and/or-Or	Date of Da	b15 h	103		114/12	1P	Received		
0506E (2007)	112) © (Juson's Printer Jop Off	01072007		12	Minlet	ry's Conv	1P	11 11 11 11		a resource of the second		

0.000

Well Ow	ner's Infe	ormation	100		1.	20192			04415107				1.1.0
First Name	acic.	Dave A	ast Name (unshi	nof	Douro	- Dumn	Idress		[Constructed /ell Owner
Mailing Ad	dress (Stre	Number/Nar	ne) 2+	(D)	Or DAU	Municipali	San	Province	N WOU3		Telephone		area code)
Well Loc											0		he had a she
Address of	I Well Local	tion (Street Nyr Y AD 6	nber/Name)			Township			Lot		Concessio	in .	
County/Dis	strict/Munic	pality				City/Town		_		Provir		Posta	al Code
UTM Coord	finates Zon	e, Easting	, N	odhing .		Municipal	Plan and Sub	C - lot Number		Ont			
	18/3 11		706 4	1926	628								
	Contract of the local diversion of the	the second se				Constanting of Consta	and the second second second second	e back of this for	and so a to see the second sec		3823	De	ath (m.81
General C	Colour	Most Comr	ion Material		-	ther Mater	ials	General Description				From	pth (<i>m/ii</i>) To
122		Fic.				ZEL		Loose. 1				0	1
DIN		SILT			CLU	ty		10	075 T-			1	6
Gfy		CLARY			2.75	7		50	77.			6	7
MAC	-	FILL										F	21
_													
			Annular	Space			-	1	Results of W	all Vial	d Tostino	_	
	et at (m/it)		Type of Sea	alant Used		Volu	ume Placed		elt yield, water was:	Dr	aw Down	F	Recovery
From	To		(Material ar	nd Type)			(m²/カᢪ)	Clear and Other, sp		Time (min)	Water Lev (m/ll)	el Time (min)	Water Level (m/ft)
1000	en le	2				_		If pumping dis	continued, give reason:	Static			
0	5	BENZON	are .			_				1		1	
5	(1	spans				_		Pump intake	set at (m/lt)	2		2	
						_		Pumping rate	Manin / GDAB	3		3	
		onstruction	D Pu	1.0.	Well U		Not used	- Unipergrate	(Primit / GPW)	4		4	-
	Conventions		Do	mestic	Munici	ipal	Dewatering	Duration of p hrs +		5		5	
Boring	Reverse)	Driving		estock gation	Coolin	lole g & Air Con	Monitoring		vel end of pumping (mill)	-		1.000	
Air perc		MEER	1 Inc	lustrial her, specify	front of the second					10		10	
L partier, s	promy	onstruction R				Stat	tus of Well	If flowing give	rate (I/min / GPM)	15		15	
Inside	Open Ho	e OR Material	Wali		h (<i>m/īt</i>)	U Wat	er Supply	Recommende	ed pump depth (m/ft)	20		20	
Diameter (cm/in)		zed, Fibreglass, n, Plastic, Steel)	Thickness (cm/in)	From	To	- Pres	lacement Well t Hole	0	ad assess sale	25		25	
	Put	STIL		103	6		sharge Well	Recommend (I/min / GPM)	ad pump rate	30		30	
	1					Pobs	vatering Well ervation and/or	Well producti	on (Vmin / GPM)	40		40	
			1			Mor Alte	atoring Hole ration			50		50	
-	-			1	-		nstruction) indoned,	Disinfected?		60		60	
	0	Construction R	ecord - Scr	en	-	- Insu	ifficient Supply indoned, Poor	1000000	Map of W	fell Loo	cation		27-11-10
Outside Diameter		Vaterial	Slot No.		h (<i>m/ll</i>)	Wat	ler Quality indoned, other,	Please provid	e a msp below following			back.	
(cm/in)	10	alvanized, Steel)		From	To	spe		1	SEE ATO	an	UTER		
F	pu	FOTIL	10	6	11	Oth	er, specify		SEE ATTO MAR (MUS)				
	1								194				
Water four	nd at Depti	Water Det	and the second se	Untested		Hole Dian pth (m/ll)	Diameter		Coust)			
		Other, spe			From	To	(can/in)		(1000)				
		h Kind of Wate		Untested	0	11	6						
		s Other, spe h Kind of Water		Untested	ī								
(1	<i>n/ît)</i> □Gas	s Other, spe	cify										
Business N		Vell Contracto	r and Well	Technicia	the second state of the se	and some the state of the state	lor's Licence No.						
Stra.	ta so	sil San		101		717	1411						
Business A	Address (Str	ceet Number/Na	(me)	1	N	funicipality	13 I	Comments:					
Province	Sult	Postal Code	Busines	s E-mail Ade	dress	MUI	Kham						
ON) 1	131R190	2					Well owner's information	Date Package Deliver	bed	Mini	stry Us	e Only
Bus.Teleph	one No. (inc	2 Gi L G	/ /			First Nan		peckage delivered	alat le min	10	Audit No.7	-20	0301
WalkTechnik	dan's Licency	e No. Signature	of Technicia	an and/or Co		Q		Yes	Date Work Completed				
27	4/4	7	-	-	- 5	tots	01 2B	No No	201412	12	Received		
0506E (2007/	(12) © Que	en's Printer for Ont	00,2007			Mini	stry's Con	1					

Well Ow	ner's Inf	ormation				1-14-11-1-1-1-1-1-1-1-1-1-1-1-1-1-1-1-1						
First Name		Vile A	ast Name / (in of Day	E-mail Address	126		C		Constructed
Mailing Add	dress (Stre	et Number/Nan	Stree 1	<u>A ((</u>	iwnsi	Na (Saw)	Province	Postal Code		Telephone N		ell Owner
Well Loc	ation	-11.1	Siller			TOMISTIC		NUM	14			
0 1		tion (Street Nun	nber/Name)		1	ownship		Lot		Concession	ii.	
County/Dis	strict/Munic				(City/Town/Village			Provin	ice	Posta	I Code
						You USS Pourte Aunicipal Plan and Subl			Ont	ario	1	
NAD		7 7201		1917 Leli	6651	Aunicipal Plan and Subl	ol Number		Other			
	International In	and the second s	and the second se	nment Se	aling Reco	rd (see instructions on the	back of this form)	12.57.57	340	S. 16.	615	1960.000
General C	olour	Most Comm	ion Material		Oth	er Materials	Gen	aral Description			Deg From	oth (m/ll)
BAN	/	TEP 5	EIL				1005	E			C	2
BRN		Flu					1009	Ē-	_		2	9
CRY	1	MESTONE				BEDAC	1009 1009			1	2	20
											_	
												1
			Annular					Results of W	and the second second	and the second	3065	2. 10.5
Depth S From	et at (<i>m/ll</i>) To		Type of Sea (Material an			Volume Placed (m ² /fl ⁰)	After test of well yield Clear and sand			aw Down Water Leve		Recovery Water Level
0	9	Renter	NEE .				Other, specify		(min) Static	(m/ll)	(min)	(m/lt)
9	20	SAND					If pumping discontinu	ed, give reason:	Level		-	
						1			1		1	
-							Pump Intake set at (m/lt)	2		2	
	had all of	and so all an	1		Well Us		Pumping rate (I/min	(GPM)	3		3	
Cable T		Diamond	D Pu	blic	Comme		Desting of supplice		4		4	
	Convention			mestic estock	Municip		Duration of pumping hrs +		5		5	
Boring	Reverse)	Driving			turne .	& Air Conditioning	Final water level end	of pumping (m/ll)	10		10	
Other, a				lustriai her, <i>specily</i> _			If flowing give rate (I		15		15	
		onstruction Re	acord - Cas	sing		Status of Well] In nowing give rate (i	min / GPM)	20		20	
Inside Diameter		de OR Material ced, Fibreglass,	Wall Thickness	Depti	n (m/ll)	Water Supply	Recommended pump depth (m/ft) Recommended pump rate					
(cm/in)	Concrete	, Plastic, Steel)	(cm/in)	From	To	Test Hole			25		25	
	pul	STIC		+3	16	Recharge Well Dewatering Well	(Vinin / GPM)	-p. Tarree	30		30	
	1					Observation and/or	Well production (Vm	n / GPM)	40		40	
				1		Monitoring Hole	Disinfected?		50		50	
						(Construction)	Yes No		60		60	
	0	Construction Re	ecord - Scre	Nen .		Abandoned, Poor	1.12.11.12.1	Map of W		the second de la second de la second de la second	213	
Outside Diameter		Vaterial	Slot No.		n (<i>m/l</i> t)	Water Quality Abandoned, other,	Please provide a map	p below following	instruct	ions on the b	ack.	
(cm/in)	(Plasac, G	alvanized, Steel)		From	To	specify		TEENT	ZA.	TUTE,	0	
a	flu	STIC	10	10	20	Other, specify						
								MAY (mury	1			
		Water Det				tole Diameter th (m/ft) Diameter		(mul)	-)			
		Kind of Water		Untested	From	To (cm/n)			/			
		Kind of Water		Untested	0	9 5						
		Contract Spe		Hotostad	9	20 3.5						
		Other, spe		Unested	-							
		lell Contracto		Technicia			il.					
Business N	lame of We	Il Contractor	WAN.	00	We	all Contractor's Licence No.						
Business A	Iddress (St	neet Nymber/Na	(WIDI)	1 leg		inicipality	Comments:					
65	Shi	elos	Celli-	5		Jarkham						
Province	N	Postal Code	Business	; E-mail Add	irêss.			Package Deliver	d 1	Minis	try Us	e Only
Bus. Teleph	ope No. (inc	area code) Na					package 1	11111	i.	Audit No.Z	20	0200
4051)	449-	1111111	NECUP?		~		delivered	Work Completed	-		20	0200
Weitreathic	LA MAN	No. Signature	set ecrimicia	in anougr Co	Allactor Da	DISMIDE	INO LA	1114/12	12	Received		
0506E (2007)	121 000	en's Printer for Onte	ario, 2007		10	Ministry's Com	L	11 17 17 Jan		Neceving		

Well Ow	ner's Inf	ormation	1112	1.221	101	10816-5-1					1.1		
First Name			ast Name /				N	E-mail Address	25				Constructed
tout	616-	THE C	14Ford	1 ()	ownst	110 01	Dour						/ell Owner
Mailing Add	dress (Stre	et Number/Na	me)-Luna	L		Municipality	i i	Province	Postal Code	1.	Telephone	a Na. (inc	. area code)
099	2	outh	STILL	1		Nars	Saw	ON	KIOHJ	HQ			
Well Loca		tion (Street Nu	mber/Name			Township	<u></u>	0	Lot		Concessi	on	1.11.11.11
	COUNT		moonriamo,	62		romanp						011	
County/Dis						City/Town/Vill	lage 4/	5		Provin	ice	Posta	al Code
						Your	is Xt	é		Ont	ario		LIF
UTM Coord	inates Zor	ne Easting	TODIN	orthing		Manicipal Pla	an and Suble	ot Number		Other			
NAD		7120	ECCY	170-16	1725								
And the second designed as	Contraction of the local division of the loc		and the state of the	and the second se				back of this form)				De	pth (<i>m/it</i>)
General C	olour	Most Com	mon Materia	1	O	her Materials			ral Description			From	To
Ber		TOP	50.6					Loc.				0	2
Ban		Sicr			CCA	ty		SOFT. BEDROC				2	3
asi		LIMESTER	E		Bor	ty loca		BEDROC	E.			3	10
1314	-	amone	-										
													-
													_
													-
													_
			Annula	rSpace	0.00		1.197.00.000		Results of We	ell Yiel	d Testin	a	1000
Depth S	et at (<i>m/11</i>)	1	Type of Se	and the second se		Volume	Placed	After test of well yield,			aw Down	the second s	Recovery
From	To		(Material a	nd Type)		(m	3/ft ²]	Clear and sand	free	Time (min)	Water Le		Water Level
0	4	PENTER	UTE -					Other, specify		Static	(m/ll)	(min)	(m/lt)
11	10	SANT						If pumping discontinu	ed, give reason:	Level			
4	10	2110-5								1		1	
								Pump intake set at (m/ft)	2		2	
										-	1	2	
		and the second state	-		MAN 11 11			Pumping rate (Vmin /	GPM)	3		3	
		onstruction	d DPu	dalla	Well U	and the second se	Not used			4		4	
Cable Te		al) Jetting		omestic	Munici		Dewatering	Duration of pumping	Sec. 1	<u> </u>		-	
Rotary (Driving		vestock	Test		Monitoring	hrs +	min	5		5	
Boring		Digging		igalion	Cooling	g & Air Conditio	oning	Final water level end	of pumping (m/tt)	10		10	
Other, s				dustrial ther, <i>specil</i> /						15		40	-
C Carine, of						Distance	-110-11	If flowing give rate (/	min / GPM}	15		15	
Inside		onstruction F ole OR Material	Wall		oth (m/R)	Water Status	of Well	Recommended pum	o danth (m/lt)	20		20	
Diameter	(Galvani	ized, Fibreglass,	Thickness	From	TO		ement Well	I Cocommenced point	h gabar (www	25		25	
(cavin)		e, Plastic, Šteel)	(cm/in)	1.101877	10	- Test Ho		Recommended pum	p rate			-	
	Plo	ISTIC		+3	5	Rechar		(I/min / GPM)		30		30	
	1					- Dewate	ation and/or	Well production (I/mi	10048	40		40	
				-		Monitori	ing Hole	weit production (ente	17 GPNay	50		50	
						 Alteration (Construction) 		Disinfected?		- 50		50	
	-				3	Abando		Yes No		60		60	
		Construction F	Record - Scn	een			ient Supply	La state and some	Map of W	ell Loo	cation	14.5	2450.707
Outside	T	Material		1	oth (<i>m/R</i>)	Abando Water (Please provide a map	the second se		the second s	back.	
Diameter (cm/in)		Salvanized, Steel)	Slot No.	From	To		oned, other,	150	ATHER	-1100	2		
7	0		10	C	15	specify		570	North	49			
0	YCR	STIC	10	5	6.9	Other, a	enació		MAD				
	/						spacay		11				
2		Water De	talls	1	1	Hole Diamet	ter		403)			
Water four	nd at Depli	h Kind of Wate		Unteste		pth (m/lt)	Diameter	(prus	/			
		s Other, sp	CONTRACTOR OF CONTRACTOR		From	To	(cm/in)						
		h Kind of Wate		Unteste	d C	3	5	11					
(11	n/11) 🗌 Ga	s Other, sp	ecily		2	10	9.9						
Water four	nd at Depti	h Kind of Wate	er: 🗌 Fresh	Unteste	b	10	1.1.						
(n	n/fi) 🗌 Ga	s Other, sp	ecily		-								
	V	Vell Contract	or and Well	Technic	lan Informa	ation	1000	1					
Business N	lame of We	ell Contractor	- 1		W	ell Contractor's	Licence No.						
Strat	as	2.1.1	mplir	14		1217	r r						
Business A		reet Number/N	0.51	1	M	unicipality,		Comments:					
65	She		rui t			Mark	nam	11					
Province		Postal Code	Busines	s E-mail A	adress			Well owner's Date f	ackage Deliver	1	B.EL-	latry 11-	a Only
ON	ann bla d		ACA MANNE	Technicles	/Last Mame	, First Name)		information	ackage Dervere	~	Audit No.	Istry Us	
CICK IF	TUD-	- area code) Na	Veret a					delivered	1 4 4	1		-20	0300
Well-Technic	in Plants	e-No. Signature	1		-			Yes Date	Nork Completed			1000	
2	4/6	6 -			1	TUIS 1	311.02	1 No 240	10/12	02	Rendered		
0506E (2007/	12) 00-	Non PPrintly Jot On	Lante 2007		6	Minist	ry's Copy		TIM		Contraction of the		
Partell	and a setting		and the second second			18111121	y a copy						

1120 8 1 10

Well Ow	ner's l	nformation	Sizh is		12.00	1.59.5					_		
First Name	1	Noue of	ast Name /			in al Du	E-mail Address	C		0		Constructed	
nes los	Ste 1	Dave CI	tora		OWNSP	Municipality Province Postal Cov				by Well Owr te Telephone No. (inc. area o			
Mailing Address (Street Number/Name) AGY SMTH SNCCT						Municipality	Postal Code		Telephone	No. (inc.	area code)		
	and the second se	N SHOC.	1			Narsaw	ON	KIOL3	AID		11		
Well Loca		cation (Street Nur	nhor/blame)			Toumebio		Lot		Concessio	0		
0		/	nben/Name)			Township Lot			Concession				
Dyc Dis	Caul drict/Mu	ry r-c C		_		City/Town/Village			Province Postal Code				
County/District/Municipality						11	UT.		Ont		Postal Gode		
JTM Coord	inates [2	Zone , Easting	, N	orthing	22	Municipal Plan and S			Other				
	83	17 7201			788								
		and the second se				ord (see instructions of	the back of this form)	NO. NO. CONTRACTOR	1667	100 100	1942	13667.53	
Overburden and Bedrock Materials/Abandonment Sealing R General Colour Most Common Material						her Materials	Gene		Depth (m/lt)				
2							From To						
BQN TO		20 9.50	OP. SUL				LOOSE.				0	8.02	
mar		Sich			CL	AY	SOFT		2	8			
22.V		LIMESTON	16		Ber	Reck	BEDROC	BERKOCK			8	85	
/	-	011-036810			1.00	1- 40							
	-												
											_		
												_	
			Annula			I MA	and the second s	Results of We		d Testing aw Down	1 .	00000000	
Depth S From	et at (m/ To		Type of Se (Material ai		1	Volume Placed (m ³ /ft ³)	After test of well yield,			Water Leve		Recovery Water Level	
5	-			13 1 1 100		(interior)	Other, specify		(min)	(m/ll)	(min)	(m/fi)	
0	24	TENTON	ale.				If pumping discontinu	ed, give reason:	Static				
14	35	SAND					in party of an include		Level		-		
-/	100	14 4 5.4							1		1		
							Pump intake set at (m/11)	2		2		
											-		
			1		147-11-11		Pumping rate (Umin /	(GPM)	3		3		
		Construction			Well U				4		-4		
Cable Tool Diamond Public Comm Rotary (Conventional) Jetting Domestic Munic							Duration of number		-				
				vestock	TestH			min	5		5		
Rotary (Revers Boring		Digging		igation		g & Air Conditioning	Final water level end	of pumping (m/ll)	10		10		
AT DOCO			1 In	dustrial					10		10		
GOUNER, S	pecny		0	her, specil	Y		If flowing give rate (l/	min / GPM)	15		15		
		Construction R	ecord - Ca	sing		Status of Wel			20		20		
Inside		Hole OR Material			pth (m/17)	Water Supply	Recommended pum	p depth (m/tt)					
Diameter (cmilit)		anized, Fibreglass, rete, Flastic, Steel]	Thickness (cm/in/	From	To	Replacement W Test Hole	l lle		25		25		
1	1			17	25	Recharge Well	Recommended pum	p rate	30		30		
				+3	de)	- Dewatering Web	(I/min / GPM)				1000		
						-Observation and	Well production (Vmi	n / GPM)	40		40		
	-			1		Monitoring Hole			50		50		
						(Construction)	Disinfected?				-		
						Abandoned,	Yes No		60		60		
1	1	Construction R	ecord - Scn	een		Insufficient Supp Abandoned, Por		Map of W	ell Loc	ation		11-12	
Outside Material Depth (m/ll)						Water Quality	Please provide a map below following instructions on the back.						
Diameter	(Plastic	, Galvanized, Steel)	Slot No.	From	To	Abandoned, oth	8r.	- 1-		11/	7		
(cm/in)	-			100000		specify	20	EAZ	ME	Care/			
1			10	25	35	Other, specify	-	1100					
	0					C Other, specify		PIP					
	1						=						
	1.10	Water Det		[]]]		Hole Diameter pth (m/ii) Diame	-	The Or	1				
		pth Kind of Wate		Untest	From	To (cm/i		(10-8D)				
		Gas Other, spe				8 5			1				
		pth Kind of Wate		Clouese	60 0	0 0	-						
		Sas Other, spe		Ulatest	5	35 3.5							
		pth Kind of Wate		Clottest	ou								
(1		Gas Other, spe		-	-1								
humle and a	lance of	Well Contracto	or and Wel	Technic		ation /ell:Contractor's Licence	No						
Charless A	ame of	Well Contractor	ALIA		N	2-1/1	-						
mat	40	WINC I TOX	pine	1-		lunicipality	Comments:						
11	2	(Street Number/Na	1. 6	<u>.</u>	h	104/10010	Lonments.						
65	SN	1PICK C	eurt	E mill	ddman	Jarkinawi	-						
rovince	1	LIBIRI RN		s E-mail A	odress.		Well owner's Date I	Package Deliver	nd 1	Miria	stry Us	e Only	
01	U	ing, area code) Na	X and and	Technicia	a (I get Marro	First Name)	information	Juniga Darvar		Audit No.7	00	0001	
US. Teleph	100	+ LG 1G	11 .	10	Russ Name	Mile -	delivered	N 1 1 1 15	10		20	0305	
TICU	Inv	TI LIT	F DC	an and/or	Cantractor	atesSubmitted .	Yes Date	Nork Completed		1			
2-1-1	11500	16 Signature	or recrinici	an and/or	-ornactor D	ANTE KILD	BINO PO	11121	11				
1+	11	Ct	1000		6	ALD OUT	14	A CL	10	Received			
1506E (2007)	12) 01	Queen's Printer for Ont	1990, 2007			Ministry's Co	DV						

Well Ow First Name	(11) (1) (1) (1) (1) (1) (1) (1) (1) (1)	Infor	and the second sec	est Name / 0	Organizatio	1	0		E-mail Address			L.				
Giola	TCL	al	C Cliff	Ford		Iship					Well Constructed by Well Owner					
894 Well Loc		Sin		street				Saw	ON	KIOL 3	AU					
Address o	Well L		n (Street Nur	mber/Name)			Fownship			Lot			Concession			
HB County/District/Municipality							City/Town/Vi					rovince Postal Code				
UTM Coordinates Zone Easting							Vunicipal Pl	and Suble	ot Number			ario				
	8 3 len and	17 1 Bed	rock Materi	ABJ 4	nment Se	aling Reco	ord (see instr	uctions on the	back of this form)	Regist	26.75	40.085	2012.5.5	Real and		
General Colour Most Common Material C							ner Materials	6	General Description				Depth (m/ft) From To			
TRA	-	TOP SOIL						_	Locst .				2 8			
GRY		TOP SOIL SILT LINESTONE				BEDK			SOFT.				8	15		
														-		
				Annular	Space		-			Results of We	ll Yiel	d Testino	0215	10000 700		
Depth S From	Annular Space Set at (m/ll) Type of Sealant Used To (Matarial and Type)						e Placed	After test of well yield,	water was:	Draw Down Time Water Le		F	Recovery Water Level			
0	9		BENTON						Other, specify		(min) Static	(m/lt)	(min)			
9	15		SPAND						n pomping docoming	of Bine terrorit	Level 1	1				
_	-								Pump intake set at (n	2	2					
Mot	hod o	f Con	struction			Well Us			Pumping rate (Ilmin /	Pumping rate (Vmin / GPM)			3			
Cable Tool Diamond Dublic Comm							ercial 🗌 Not used		Duration of pumping		4		4			
Rotary (Reverse) Driving Livestock D-7est 1						Municip Host Ho Cooling			hrs + n	nin Foumping (m/it)	5		5			
						L			If flowing give rate (I/r		10		10			
			struction R		sing	1	Status of Wel				20		20			
Inside Diameter (cm/in)	(Gah	Open Hole OR Material (Galvanized, Fibreglass, Concrete, Plastic, Steel)			From	n (<i>m/lt</i>) To	Replacem Test Hole	ement Well	Recommended pump	o depth (m/it)	25		25			
	4	PUNSTIC			+3	10	Recha	rge Well	Recommended pump (limin / GPM)	nate	30	30				
/							Dewatering Well Observation and/o Monitoring Hole		Well production (I/min	/ GPM)	40	-	40			
							Alterati (Const	ion ruction)	Disinfected?		50 60		50 60			
Construction Record - Screen							 Abandoned, Insufficient Supply Abandoned, Poor 		Yes No	Map of W		ation	1497010			
Outside Diameter	(Plasti	Ma	torial /anized, Steel)	Slot No.	1	(<i>m/fl</i>)	Water Quality		Please provide a map below following instructions on the back.							
(cm/in)			15	specify		SEE ATTATCHE										
1 martine per inter						Other,	specilly		11049 Tu-8)							
Water fou	nd at D	epth	Water Det Kind of Wate	and the providence of the second	Untested		lole Diame th (m/ft)	Diameter	1	()						
(m/R) 🗌	Gas	Other, spe	cily		From	To	(cmlin)	(1000						
Water found at Depth Kind of Water: Fresh Untested Image: Control of Contro of Control of Control of Control of Control of																
			Other, spe		Untested											
Bupiness /	lame of		II Contracto Contractor	or and Well	Technicia	and the second se	tion all Contractor's	s Licence No.								
Strata SUL Sampling 2124									Comments:							
65	Sh	NR	Ids	Celli .	F mail Adv	1	lark	ham								
Province ON Postal Code Business E-mail Address									Well owner's Date P	ackage Delivere	d	Minin	stry Us	e Only		
Bus, Talephone No. (inc. area code) Name of Well Technician (Last Name, First Name)									delivered	Vork Completed	15	Paulit No.7	20	0304		
Well Techni 3	And S Lie	Cence	vo. Signature			gtractor De	te Submitted	OHB	Yes.	1412	ev	Received				
0506E (2007	/12) ©	Queen	'n Printer for Ont	ario, 2007		0	Minist	ry's Copy	- PP				-			

Appendix C Established Monitoring and Sampling Protocol

GHD | Stoney Lake Transfer Station Monitoring Report -11212878-01 (01)

SECTION 1: GROUNDWATER MONITORING AND SAMPLING PROTOCOL

1.0 WATER LEVEL MEASUREMENTS

- Prior to purging/sampling, water levels shall be measured by the wetted-taped method or with an electric depth gauge to the nearest 0.01 metres (or 0.01 feet).
- MEASUREMENTS SHALL BE TAKEN WITHOUT THE REMOVAL OF THE DEDICATED SAMPLING DEVICE. (tubing and foot-valve arrangements).
- 3. MEASUREMENTS SHALL BE TAKEN FROM TOP OF THE MONITORED WELL. IN MOST CASES, THE MEASUREMENT WILL BE TAKEN FROM TOP OF THE PVC CASING AND NOT THE TOP OF THE PROTECTIVE CASING.
- Measurements shall be recorded on FORM 1 for each specific monitor in the log book, indicating MEASURING POINT.
- Rinse tip of measuring device with distilled water after taking measurement in each monitor.

2.C PURGING PROCEDURE

- 1. Prior to sampling, each well shall be purged to remove the stagnant water within the casing.
- 2. THREE CASING VOLUMES SHALL BE REMOVED BY THE DEDICATED SAMPLERS OR BY BAILER FROM THE WELLS WITH MODERATE INFLOW. THE PURGED WATER SHALL BE MEASURED INTO A CALIBRATED CONTAINER AND THE VOLUME REMOVED SHALL BE RECORDED ON FORM 2 FOR THE SPECIFIC MONITOR IN THE LOG BOOK.
- 3. SLOW INFLOW MONITORS SHALL BE PURGED ENTIRELY DRY. THE VOLUME OF PURGED WATER SHALL BE RECORDED IN FORM 2 FOR THE SPECIFIC MONITOR ON THE LOG BOOK.

Geo-Logic Inc. Plate C-1 SECTION I: GROUNDWATER MONITORING AND SAMPLING PROTOCOL

2.0 PURGING PROCEDURE (cont'd)

- 4. The volume of standing water in each monitor shall be calculated from the highest recorded static level and the total well depth and recorded on FORM 2. This volume will not appreciably change with seasonal fluctuations and may be used as the uniform standard in determining the purged volume during each sampling survey.
- 5. Conductivity, temperature and pH values shall be recorded after the removal of each casing volume to confirm stabilized quality conditions. When this field-measurement program is initiated, these quality results may be utilized to determine if the purged volume may be reduced to two casing volumes. Field monitoring equipment shall be calibrated each day prior to use, and results noted on FORM 6.

3.0 SAMPLING/SUBMISSION PROCEDURE

- Suitable sample bottles (containing premeasured preservatives, as required) and QA/QC blanks shall be obtained from the analyzing laboratory in advance of the sampling program. The number and type of field and spiked blanks shall be determined by prior consultation with the laboratory representative.
- Samples shall be collected the day following the purging exercise (to permit water-level recovery in the slower responding monitors) by means of the dedicated samplers in all monitor wells.
- Sample collection shall be undertaken in the following sequence, as necessary:
 - Volatile organics

. --

- Pesticides/herbicides
- Phenolics
- Heavy metals
- General chemistry

Geo-

Logic Inc. Plate C-2 SECTION I: GROUNDWATER MONITORING AND SAMPLING PROTOCOL

3.0 SAMPLING/SUBMISSION PROCEDURE (cont'd)

- 4. Samples collected for heavy-metal determinations (which include iron and manganese) shall be field filtered before placement into sample bottle containing the acid preservative. If appreciable sediment occurs in the sample and filtering cannot be undertaken, a sample shall be collected in a bottle without preservative, and the sediment shall be allowed to settle before a sample is decanted into a bottle without preservative for subsequent filtration and analysis by the laboratory.
- 5. Sample collected for volatile organics shall completely fill the sample bottle, with no air space permitted.
- PLACE SAMPLES INTO A COOLER WITH PRE-FROZEN ICE PACKS AND DELIVER TO LABORATORY WITHIN 24 HOURS AFTER COMPLETION OF PROGRAM.
- 7. Sampling information shall be recorded on FORM 3 of the log book.
- Each sample bottle shall be labelled to indicate the project name, well designation, time of sample collection, preservatives added and analysies to be performed.
- If submitted to other than the MOE, a chain of custody form shall be completed and submitted together with the samples to the laboratory.

Geo-Logic Inc.

Plate C-3

SECTION II: SURFACE WATER MONITORING AND SAMPLING PROTOCOL

- 1. Water samples shall be collected upstream, opposite and downstream from the landfill side of the watercourse.
- Sampling shall be preferably undertaken under baseflow conditions (to observe maximum quality impact). Thus, there shall be several days without precipitation antecedent to the sampling survey.
- Sampling shall be preferably undertaken when the stream has a discernable flow. Sampling of pondings shall be discouraged unless representative of the local conditions.
- 4. Samples shall be collected at mid-depth in the stream (to prevent the uptake of bottom sediments) and preferably from the middle of the stream. Remove bottle cap when sampling point reached and point bottle opening opposite direction of flow.
- Samples shall be directly collected into the sample bottles (with or without preservatives, as required) WITHOUT filtering.
- 6. Field measurements shall be taken of the temperature, conductivity, and pH at each sampling station when samples are collected for chemical analysis. Additionally, the stream and weather conditions shall be noted and the prevailing flow shall be determined by estimation of the stream depth, width and the current velocity.
- Pertiment information on the stream conditions shall be recorded for each station during each site visit on FORM 4 of the log book.
- Any digitally-metered instrument used to obtain field measurements (other than temperature) shall be calibrated before and after the sampling survey to ensure reliable
- results.

Geo-

Logic Inc. Plate C-4

SECTION III: COMBUSTIBLE GAS MONITORING PROTOCOL

 Prior to the field survey, the combustible gas detector shall be calibrated to ensure acceptable gas measurements.

 When measuring the gas concentration in any probe, a specific sequence shall be followed:

- Thoroughly purge by aspirating atmospheric air through instrument.
- ii) Zero high-level (0-100 percent) and low-level (0-5 percent) detection scales.
- iii) Aspirate gas from probe initially USING THE HIGH SCALE (0-100 percent) until a steady reading is observed on the scale.
- iv) If a gas concentration below 5 percent is indicated, set to low-level scale (0-5 percent) and aspirate until a steady reading is observed on the scale.
- v) Conclude test by purging instrument with atmospheric air.
- Combustible gas presence/absence and concentrations shall be recorded on FORM 5 of the log book.

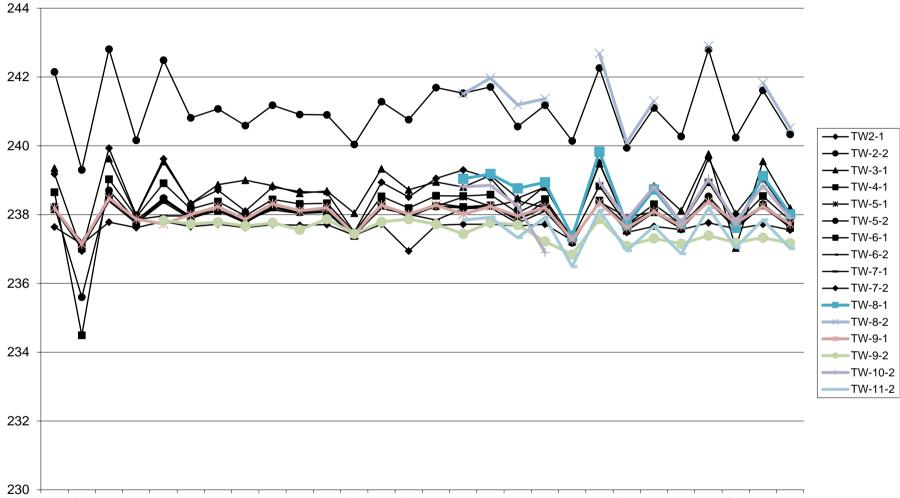
Geo-

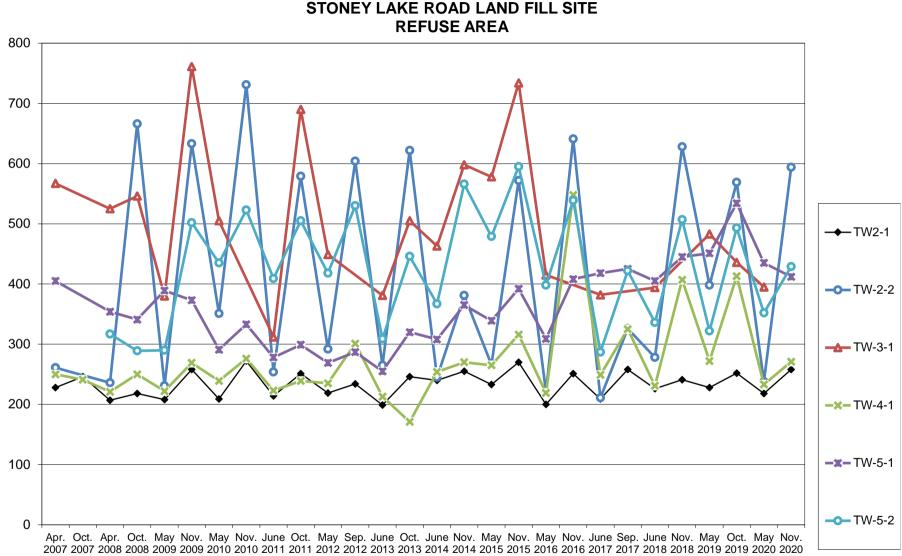
Logic Inc. Plate C-5

Appendix D Water Levels, Alkalinity, Iron and Chloride Graphs

GHD | Stoney Lake Landfill | 11212878-01 (01)

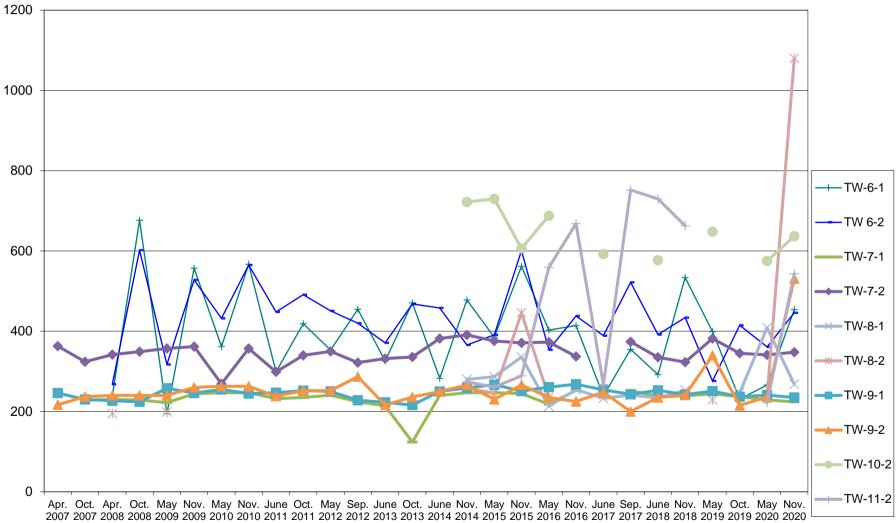
WATER LEVELS - STONEY LAKE LAND FILL SITE



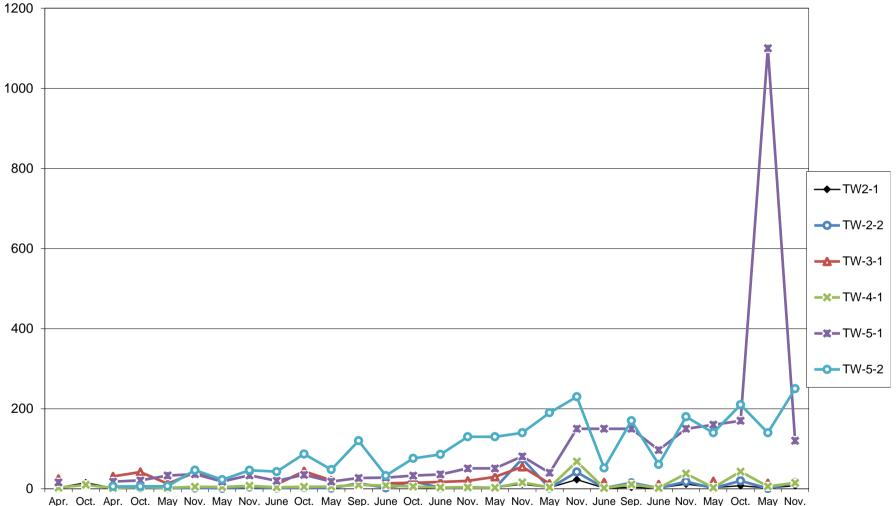


ALKALINITY LEVELS STONEY LAKE ROAD LAND FILL SITE

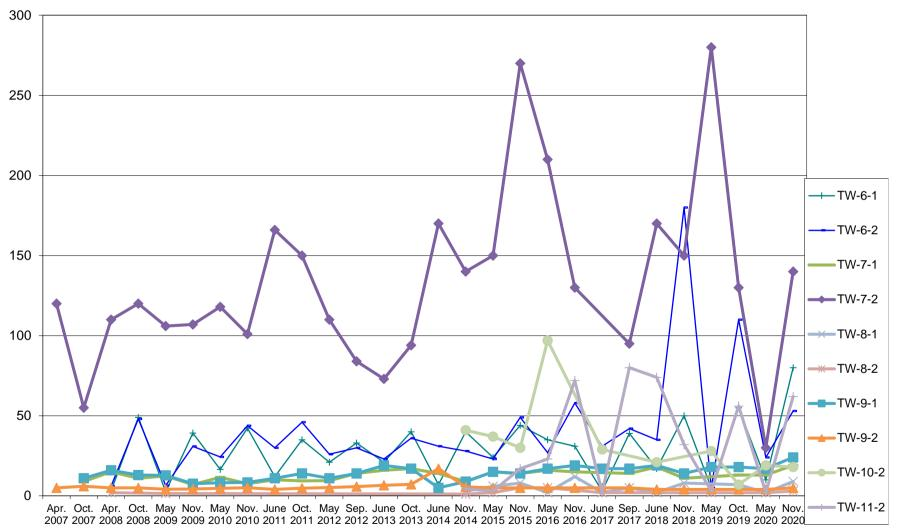
ALKALINITY LEVELS STONEY LAKE ROAD LAND FILL SITE DOWNGRADIENT and BACKGROUND MONITORS



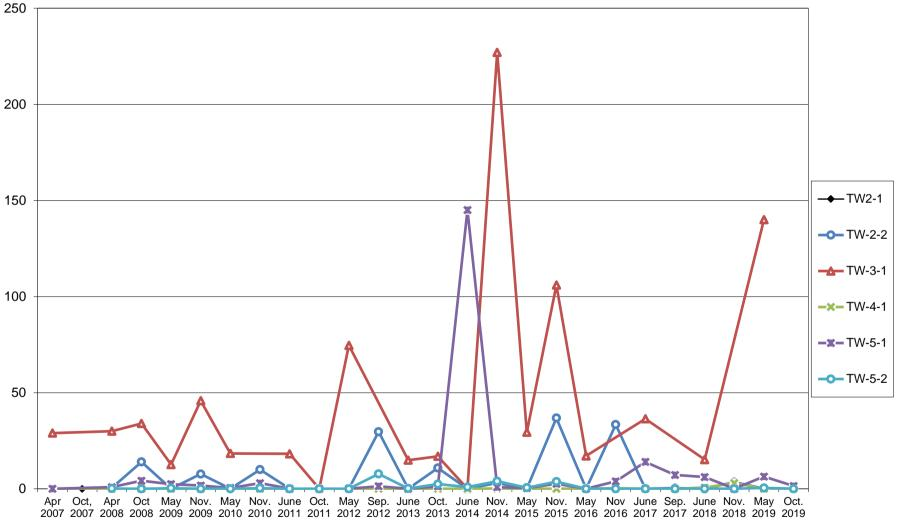
CHLORIDE LEVELS STONEY LAKE LAND FILL SITE REFUSE AREA



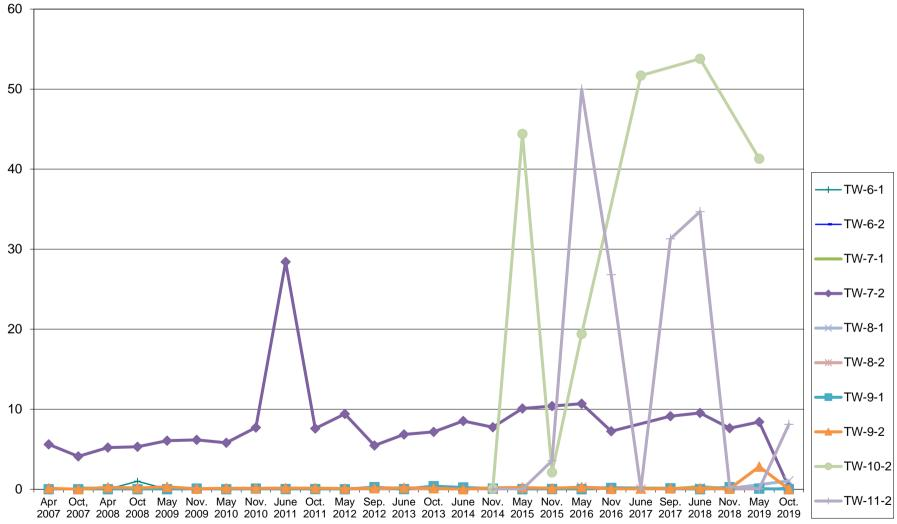
CHLORIDE LEVELS STONEY LAKE LAND FILL SITE DOWNGRADIENT and BACKGROUND MONITORS



IRON LEVELS STONEY LAKE LAND FILL SITE LANDFILL MONITORS



IRON LEVELS STONEY LAKE LAND FILL SITE DOWNGRADIENT and BACKGROUND MONITORS



Appendix E 2019 Water Quality Data

GHD | Stoney Lake Landfill | 11212878-01 (01)



GHD Limited - 735

Attn : Steve Gagne

347 Pido Rd., Unit #29 Peterborough, ON K9J 6Z8, Canada

Phone: 705-749-3317 Fax: Schedule 5 Column 1 with VOC short list

Project : 11212878-01 Stoney Lake Landfill

03-June-2020

Date Rec. :	26 May 2020
LR Report:	CA14879-MAY20
Reference:	PO:73519804, 11212878-01, Steve Gagne

Copy:

1

CERTIFICATE OF ANALYSIS Final Report

Analysis	1: Analysis Start Date	2: Analysis Start Time	3: Analysis Completed Date	4: Analysis Completed Time	5: TW-6-1	6: TW-7-1	7: TW-8-1	8: TW-8-2	9: TW-9-1
Sample Date & Time					25-May-20	25-May-20	25-May-20	25-May-20	25-May-20
Temp Upon Receipt [°C]					5.0	5.0	5.0	5.0	5.0
Alkalinity [mg/L as CaCO3]	29-May-20	12:41	02-Jun-20	11:47	266	229	409	236	241
pH [no unit]	29-May-20	12:41	02-Jun-20	11:47	7.85	8.02	8.02	8.00	8.10
Conductivity [uS/cm]	29-May-20	12:41	02-Jun-20	11:47	530	501	455	424	564
TDS [mg/L]	27-May-20	19:55	31-May-20	19:45	300	240	254	234	343
COD [mg/L]	28-May-20	07:22	29-May-20	07:58	< 8	< 8	8	< 8	12
Total P [mg/L]	27-May-20	19:20	28-May-20	15:16	0.03	0.04	0.80	0.22	0.10
TKN [as N mg/L]	27-May-20	18:14	28-May-20	15:52	< 0.5	< 0.5	< 0.5	< 0.5	< 0.5
NH3+NH4 [as N mg/L]	28-May-20	19:15	29-May-20	12:45	< 0.1	< 0.1	< 0.1	< 0.1	< 0.1
4AAP-Phenolics [mg/L]	28-May-20	07:14	01-Jun-20	14:44	< 0.002	< 0.002	< 0.002	< 0.002	0.004
SO4 [mg/L]	29-May-20	16:07	30-May-20	10:10	10	11	4	4	22
CI [mg/L]	29-May-20	15:57	30-May-20	10:10	5	13	2	2	17
NO2 [as N mg/L]	28-May-20	22:09	01-Jun-20	14:35	< 0.03	< 0.03	< 0.03	< 0.03	< 0.03
NO3 [as N mg/L]	28-May-20	22:09	01-Jun-20	14:35	3.43	< 0.06	0.71	1.08	< 0.06

0002137238

Page 1 of 3

Data reported represents the sample submitted to SGS. Reproduction of this analytical report in full or in part is prohibited without prior written approval. Please refer to SGS General Conditions of Services located at https://www.sgs.ca/en/terms-and-conditions (Printed copies are available upon request.)



Project :	11212878-01 Stoney Lake Landfill
LR Report :	CA14879-MAY20

Analysis	1: Analysis Start Date	2: Analysis Start Time	3: Analysis Completed	4: Analysis Completed	5: TW-6-1	6: TW-7-1	7: TW-8-1	8: TW-8-2	9: TW-9-1
DOC [mg/L]	28-May-20	07:00	Date 28-May-20	Time 14:57	2	2	1	1	2
	28-May-20 28-May-20	10:00	01-Jun-20	14.57	< 0.01	< 0.01	< 0.01	< 0.01	< 0.01
Hg (tot) [µg/L]	02-Jun-20	11:08	01-Jun-20 03-Jun-20	14:28	< 0.0002	< 0.0002	< 0.0002	< 0.0002	< 0.002
As (diss) [mg/L]									
Ba (diss) [mg/L]	02-Jun-20	11:08	03-Jun-20	14:28	0.103	0.158	0.0372	0.0219	0.112
B (diss) [mg/L]	02-Jun-20	11:08	03-Jun-20	14:28	0.029	0.024	0.008	0.006	0.020
Ca (diss) [mg/L]	02-Jun-20	11:08	03-Jun-20	14:28	105	91.4	86.8	85.3	102
Cd (diss) [mg/L]	02-Jun-20	11:08	03-Jun-20	14:28	< 0.00003	0.000026	< 0.000003	< 0.000003	< 0.000003
Cr (diss) [mg/L]	02-Jun-20	11:08	03-Jun-20	14:28	0.00017	0.00019	0.00016	0.00019	0.00015
Cu (diss) [mg/L]	02-Jun-20	11:08	03-Jun-20	14:28	0.0009	0.0017	0.0008	0.0005	0.0005
Fe (diss) [mg/L]	02-Jun-20	11:08	03-Jun-20	14:28	0.013	< 0.007	< 0.007	< 0.007	< 0.007
K (diss) [mg/L]	02-Jun-20	11:08	03-Jun-20	14:28	2.28	1.24	0.616	0.400	1.04
Mg (diss) [mg/L]	02-Jun-20	11:08	03-Jun-20	14:28	3.68	4.60	2.16	2.05	4.87
Mn (diss) [mg/L]	02-Jun-20	11:08	03-Jun-20	14:28	0.00371	0.00028	0.00067	0.00013	0.00005
Na (diss) [mg/L]	02-Jun-20	11:08	03-Jun-20	14:28	5.74	9.33	1.77	1.61	8.16
Pb (diss) [mg/L]	02-Jun-20	11:08	03-Jun-20	14:28	0.00005	0.00001	0.00001	< 0.00001	< 0.00001
Zn (diss) [mg/L]	02-Jun-20	11:08	03-Jun-20	14:28	0.005	0.005	0.039	0.002	< 0.002
Benzene [ug/L]	01-Jun-20	06:43	02-Jun-20	12:30	< 0.5	< 0.5	< 0.5	< 0.5	< 0.5
1,4-Dichlorobenzene [µg/L]	01-Jun-20	06:43	02-Jun-20	12:30	< 0.5	< 0.5	< 0.5	< 0.5	< 0.5
Dichloromethane [µg/L]	01-Jun-20	06:43	02-Jun-20	12:30	< 0.5	< 0.5	< 0.5	< 0.5	< 0.5
Toluene [ug/L]	01-Jun-20	06:43	02-Jun-20	12:30	< 0.5	< 0.5	< 0.5	1.3	< 0.5
Vinyl Chloride [µg/L]	01-Jun-20	06:43	02-Jun-20	12:30	< 0.2	< 0.2	< 0.2	< 0.2	< 0.2

Temperature of Sample upon Receipt: 5 degrees C Cooling Agent Present: Yes Custody Seal Present: No

Chain of Custody Number: NA

Page 2 of 3

Data reported represents the sample submitted to SGS. Reproduction of this analytical report in full or in part is prohibited without prior written approval. Please refer to SGS General Conditions of Services located at https://www.sgs.ca/en/terms-and-conditions (Printed copies are available upon request.)



Schedule 5 Column 1 with VOC short list

Project : 11212878-01 Stoney Lake Landfill LR Report : CA14879-MAY20

Jill Cumpbell

Jill Campbell, B.Sc.,GISAS Project Specialist, Environment, Health & Safety

0002137238

Page 3 of 3

Data reported represents the sample submitted to SGS. Reproduction of this analytical report in full or in part is prohibited without prior written approval. Please refer to SGS General Conditions of Services located at https://www.sgs.ca/en/terms-and-conditions (Printed copies are available upon request.)







CA14878-MAY20 R1

11212878-01, Stoney Lake Landfill

Prepared for

GHD Limited - 735



First Page

CLIENT DETAILS		LABORATORY DETAILS	
Client	GHD Limited - 735	Project Specialist	Brad Moore Hon. B.Sc
		Laboratory	SGS Canada Inc.
Address	347 Pido Rd., Unit #29	Address	185 Concession St., Lakefield ON, K0L 2H0
	Peterborough, ON		
	K9J 6Z8. Canada		
Contact	Steve Gagne	Telephone	705-652-2143
Telephone	705-749-3317	Facsimile	705-652-6365
Facsimile		Email	brad.moore@sgs.com
Email	steve.gagne@ghd.com;gus.bolin@ghd.com;pascal.renella@gh	SGS Reference	CA14878-MAY20
Project	11212878-01, Stoney Lake Landfill	Received	05/26/2020
Order Number		Approved	06/02/2020
Samples	Ground Water (4)	Report Number	CA14878-MAY20 R1
		Date Reported	06/02/2020

COMMENTS

Temperature of Sample upon Receipt: 5 degrees C Cooling Agent Present:Yes Custody Seal Present:No

Chain of Custody Number:NA

SIGNATORIES



TABLE OF CONTENTS

First Page	1
Index	2
Results	3-4
Exceedance Summary	5
QC Summary	6-11
Legend	12
Annexes	13



CA14878-MAY20 R1

Client: GHD Limited - 735

Project: 11212878-01, Stoney Lake Landfill

Project Manager: Steve Gagne

			-		-	0	_	2
PACKAGE: General Chemistry (WAT	ER)			nple Number	5	6	7	8
				ample Name	TW-2-1	TW-3-1	TW-4-1	TW-5-1
L1 = ODWS_AO_OG / WATER / Table 4 - Drinking Wate	-			ample Matrix	Ground Water	Ground Water	Ground Water	Ground Water
L2 = ODWS_MAC / WATER / Table 1,2 and 3 - Drinking				Sample Date	25/05/2020	25/05/2020	25/05/2020	25/05/2020
Parameter	Units	RL	L1	L2	Result	Result	Result	Result
General Chemistry								
Alkalinity	mg/L as	2	500		218	395	233	435
	CaCO3				429	771	459	2620
Conductivity	uS/cm	2			-			
Total Dissolved Solids	mg/L	30	500		254	366	257	2350
Chemical Oxygen Demand	mg/L	8			< 8	104	< 8	43
Ammonia+Ammonium (N)	as N mg/L	0.1			< 0.1	18.3	< 0.1	1.0
Dissolved Organic Carbon	mg/L	1	5		1	7	1	16
Metals and Inorganics								
Sulphate	mg/L	2	500		3	4	6	1100
Nitrate (as N)	as N mg/L	0.06		10	0.57	0.06	4.40	< 0.06
Phosphorus (total)	mg/L	0.03			< 0.03	0.66	0.04	< 0.03
Arsenic (dissolved)	mg/L	0.0002		0.01	< 0.0002	0.0005	< 0.0002	0.0003
Barium (dissolved)	mg/L	0.00002		1	0.0158	0.142	0.0162	0.0428
Boron (dissolved)	mg/L	0.002		5	0.036	0.171	0.013	2.33
Calcium (dissolved)	mg/L	0.01			82.9	114	93.1	533
Cadmium (dissolved)	mg/L	0.00000		0.005	< 0.000003	< 0.000003	< 0.000003	< 0.000003
		3						
Chromium (dissolved)	mg/L	0.00008		0.05	0.00028	0.00041	0.00022	0.00033
Copper (dissolved)	mg/L	0.0002	1		0.0006	0.0005	0.0006	0.0028
Iron (dissolved)	mg/L	0.007	0.3		< 0.007	0.923	< 0.007	4.16
Potassium (dissolved)	mg/L	0.009			0.628	13.9	0.765	6.23
Magnesium (dissolved)	mg/L	0.001			1.85	10.3	1.62	77.8
Manganese (dissolved)	mg/L	0.00001	0.05		0.00002	0.525	0.00057	1.18



CA14878-MAY20 R1

Client: GHD Limited - 735

Project: 11212878-01, Stoney Lake Landfill

Project Manager: Steve Gagne

RACKACE: Notels and Instruction (MAT			San	nple Number	5	6	7	8
PACKAGE: Metals and Inorganics (WAT				ample Name	TW-2-1	TW-3-1	TW-4-1	TW-5-1
L1 = ODWS_AO_OG / WATER / Table 4 - Drinking Water - R	Reg 0.169_03			ample Matrix		Ground Water	Ground Water	Ground Water
L2 = ODWS_MAC / WATER / Table 1,2 and 3 - Drinking Wat	ter - Reg O.169_03		:	Sample Date	25/05/2020	25/05/2020	25/05/2020	25/05/2020
Parameter	Units	RL	L1	L2	Result	Result	Result	Result
Metals and Inorganics (continued)								
Sodium (dissolved)	mg/L	0.01	200	20	2.02	15.7	2.42	251
Lead (dissolved)	mg/L	0.00001		0.01	0.00002	0.00005	0.00003	0.00007
Zinc (dissolved)	mg/L	0.002	5		0.002	0.002	0.002	0.002
Other (ORP)								
рН	no unit	0.05	8.5		7.95	7.50	7.80	7.18
Chloride	mg/L	1	250		2	14	2	230



EXCEEDANCE SUMMARY

				ODWS_AO_OG / WATER / Table 4 - Drinking Water - Reg O.169_03	ODWS_MAC / WATER / Tab 1,2 and 3 - Drinking Water Reg 0.169_03
Parameter	Method	Units	Result	L1	L2
V-3-1					
Iron (dissolved)	SM 3030/EPA 200.8	mg/L	0.923	0.3	
Manganese (dissolved)	SM 3030/EPA 200.8	mg/L	0.525	0.05	
Dissolved Organic Carbon	SM 5310	mg/L	7	5	
N-5-1					
Total Dissolved Solids	SM 2540C	mg/L	2350	500	
Iron (dissolved)	SM 3030/EPA 200.8	mg/L	4.16	0.3	
Manganese (dissolved)	SM 3030/EPA 200.8	mg/L	1.18	0.05	
Sodium (dissolved)	SM 3030/EPA 200.8	mg/L	251	200	20
Dissolved Organic Carbon	SM 5310	mg/L	16	5	
Sulphate	US EPA 375.4	mg/L	1100	500	



QC SUMMARY

Alkalinity

Method: SM 2320 | Internal ref.: ME-CA-[ENVIEWL-LAK-AN-006

Parameter	QC batch	Units	RL	Method	Duplicate		LC	S/Spike Blank		Matrix Spike / Ref.		
	Reference			Blank	RPD	AC	Spike	Recovery Limits (%)		Spike Recovery	Recovery Limit: (%)	
						(%)	Recovery (%)	Low	High	(%)	Low	High
Alkalinity	EWL0419-MAY20	mg/L as CaCO3	2	< 2	0	20	104	80	120	NA		

Ammonia by SFA

Method: SM 4500 | Internal ref.: ME-CA-IENVISFA-LAK-AN-007

Parameter	QC batch	Units	RL	Method	Duj	olicate	LC	S/Spike Blank		Matrix Spike / Ref.		
Reference	Reference			Blank	RPD	AC (%)	Spike	Recovery Limits (%)		Spike Recovery		ry Limits %)
							Recovery (%)	Low	High	(%)	Low	High
Ammonia+Ammonium (N)	SKA0217-MAY20	as N mg/L	0.1	<0.1	0	10	99	90	110	105	75	125



QC SUMMARY

Anions by discrete analyzer

Method: US EPA 375.4 | Internal ref.: ME-CA-[ENV]EWL-LAK-AN-026

Parameter	QC batch Units Reference			Method	Duplicate		LC	S/Spike Blank		Matrix Spike / Ref.		
				Blank	RPD	AC	Spike	Recovery Limits (%)		Spike Recovery	Recovery Limits (%)	
						(%)	Recovery (%)	Low	High	(%)	Low	High
Sulphate	DIO0001-JUN20	mg/L	2	<2	1	20	100	80	120	96	75	125
Chloride	DIO0546-MAY20	mg/L	1	<1	0	20	108	80	120	89	75	125
Sulphate	DIO0546-MAY20	mg/L	2	<2	2	20	99	80	120	101	75	125

Anions by IC

Method: EPA300/MA300-Ions1.3 | Internal ref.: ME-CA-IENVIIC-LAK-AN-001

Parameter	QC batch	Units	RL	Method	Dup	olicate	LCS/Spike Blank			Matrix Spike / Ref.		
	Reference			Blank	RPD	AC	Spike		ry Limits %)	Spike Recovery		ry Limits %)
						(%)	Recovery (%)	Low	High	(%)	Low	High
Nitrate (as N)	DIO0467-MAY20	mg/L	0.06	<0.06	NV	20	102	80	120	NV	75	125



QC SUMMARY

Carbon by SFA

Method: SM 5310 | Internal ref.: ME-CA-[ENVISFA-LAK-AN-009

Parameter	QC batch	Units	RL	Method	Dup	olicate	LCS/Spike Blank			Matrix Spike / Ref.		
	Reference			Blank	RPD	AC	Spike		ry Limits %)	Spike Recovery		ry Limits %)
						(%)	Recovery (%)	Low	High	(%)	Low	High
Dissolved Organic Carbon	SKA0218-MAY20	mg/L	1	<1	0	20	107	90	110	91	75	125

Chemical Oxygen Demand

Method: HACH 8000 | Internal ref.: ME-CA-IENVIEWL-LAK-AN-009

Parameter	QC batch	Units	RL	Method	Duj	olicate	LCS/Spike Blank			Matrix Spike / Ref.		
	Reference			Blank	RPD	AC (%)	Spike	Recovery Limits (%)		Spike Recovery	Recove	ry Limits %)
						(%)	Recovery (%)	Low	High	(%)	Low	High
Chemical Oxygen Demand	EWL0439-MAY20	mg/L	8	<8	17	20	100	80	120	98	75	125

Conductivity

Method: SM 2510 | Internal ref.: ME-CA-IENVIEWL-LAK-AN-006

Parameter	QC batch	Units	RL	Method	Dup	olicate	LCS/Spike Blank			Matrix Spike / Ref.		f.
	Reference			Blank	RPD	AC	Spike		ry Limits %)	Spike Recovery		ery Limits %)
						(%)	Recovery (%)	Low	High	(%)	Low	High
Conductivity	EWL0419-MAY20	uS/cm	2	< 2	0	20	99	90	110	NA		



QC SUMMARY

Metals in aqueous samples - ICP-MS

Method: SM 3030/EPA 200.8 | Internal ref.: ME-CA-IENVISPE-LAK-AN-006

Parameter	QC batch	Units	RL Method		Dup	licate	LC	S/Spike Blank		Ma	atrix Spike / Ref	i.
	Reference			Blank	RPD	AC (%)	Spike Recovery	Recover	-	Spike Recovery		ry Limits %)
						,	(%)	Low	High	(%)	Low	High
Arsenic (dissolved)	EMS0130-MAY20	mg/L	0.0002	<0.0002	18	20	103	90	110	99	70	130
Barium (dissolved)	EMS0130-MAY20	mg/L	0.00002	<0.00002	4	20	98	90	110	93	70	130
Boron (dissolved)	EMS0130-MAY20	mg/L	0.002	<0.002	4	20	91	90	110	91	70	130
Calcium (dissolved)	EMS0130-MAY20	mg/L	0.01	<0.01	2	20	96	90	110	98	70	130
Cadmium (dissolved)	EMS0130-MAY20	mg/L	0.000003	<0.000003	ND	20	100	90	110	104	70	130
Chromium (dissolved)	EMS0130-MAY20	mg/L	0.00008	<0.0008	ND	20	99	90	110	93	70	130
Copper (dissolved)	EMS0130-MAY20	mg/L	0.0002	<0.0002	1	20	102	90	110	97	70	130
Iron (dissolved)	EMS0130-MAY20	mg/L	0.007	<0.007	ND	20	99	90	110	75	70	130
Potassium (dissolved)	EMS0130-MAY20	mg/L	0.009	<0.009	1	20	97	90	110	96	70	130
Magnesium (dissolved)	EMS0130-MAY20	mg/L	0.001	<0.001	1	20	100	90	110	101	70	130
Manganese (dissolved)	EMS0130-MAY20	mg/L	0.00001	<0.00001	8	20	102	90	110	98	70	130
Sodium (dissolved)	EMS0130-MAY20	mg/L	0.01	<0.01	1	20	100	90	110	101	70	130
Lead (dissolved)	EMS0130-MAY20	mg/L	0.00001	<0.00001	5	20	103	90	110	99	70	130
Zinc (dissolved)	EMS0130-MAY20	mg/L	0.002	<0.002	8	20	106	90	110	102	70	130
Boron (dissolved)	EMS0137-MAY20	mg/L	0.002	<0.002	5	20	99	90	110	99	70	130
Boron (dissolved)	EMS0150-MAY20	mg/L	0.002	<0.002	4	20	97	90	110	92	70	130



QC SUMMARY

pН

Method: SM 4500 | Internal ref.: ME-CA-[ENV]EWL-LAK-AN-006

Parameter	QC batch	Units	RL	Method	Dup	olicate	LC	LCS/Spike Blank			Matrix Spike / Ref.		
	Reference			Blank	RPD	AC	Spike	Recovery Limits (%)		Spike Recovery	Recove	ry Limits 6)	
						(%)	Recovery (%)	Low	High	(%)	Low	High	
рН	EWL0419-MAY20	no unit	0.05	NA	0		101			NA			

Phosphorus by SFA

Method: SM 4500-P J | Internal ref.: ME-CA-IENVISFA-LAK-AN-003

Parameter	QC batch	Units	RL	Method	Dup	olicate	LCS/Spike Blank			Matrix Spike / Ref.		
	Reference			Blank	RPD	AC	Spike		ry Limits %)	Spike Recovery	Recover	-
						(%)	Recovery (%)	Low	High	(%)	Low	High
Phosphorus (total)	SKA0249-MAY20	mg/L	0.03	<0.03	2	10	100	90	110	92	75	125

Solids Analysis

Method: SM 2540C | Internal ref.: ME-CA-IENVIEWL-LAK-AN-005

Parameter	QC batch	Units	RL	Method	Dup	olicate	LC	S/Spike Blank		Matrix Spike / Re		f.
	Reference			Blank	RPD	AC	Spike		ry Limits %)	Spike Recovery		ery Limits %)
						(%)	Recovery (%)	Low	High	(%)	Low	High
Total Dissolved Solids	EWL0414-MAY20	mg/L	30	<30	2	20	99	90	110	NA		



QC SUMMARY

Method Blank: a blank matrix that is carried through the entire analytical procedure. Used to assess laboratory contamination.

Duplicate: Paired analysis of a separate portion of the same sample that is carried through the entire analytical procedure. Used to evaluate measurement precision.

LCS/Spike Blank: Laboratory control sample or spike blank refer to a blank matrix to which a known amount of analyte has been added. Used to evaluate analyte recovery and laboratory accuracy without sample matrix effects.

Matrix Spike: A sample to which a known amount of the analyte of interest has been added. Used to evaluate laboratory accuracy with sample matrix effects.

Reference Material: a material or substance matrix matched to the samples that contains a known amount of the analyte of interest. A reference material may be used in place of a matrix spike.

RL: Reporting limit

RPD: Relative percent difference

AC: Acceptance criteria

Multielement Scan Qualifier: as the number of analytes in a scan increases, so does the chance of a limit exceedance by random chance as opposed to a real method problem. Thus, in multielement scans, for the LCS and matrix spike, up to 10% of the analytes may exceed the quoted limits by up to 10% absolute and the spike is considered acceptable.

Duplicate Qualifier: for duplicates as the measured result approaches the RL, the uncertainty associated with the value increases dramatically, thus duplicate acceptance limits apply only where the average of the two duplicates is greater than five times the RL. Matrix Spike Qualifier: for matrix spikes, as the concentration of the native analyte increases, the uncertainty of the matrix spike recovery increases. Thus, the matrix spike acceptance limits apply only when the concentration of the matrix spike is greater than or equal to the concentration of the native analyte.

LEGEND

FOOTNOTES

NSS Insufficient sample for analysis.

- RL Reporting Limit.
- ↑ Reporting limit raised.
- ↓ Reporting limit lowered.
- NA The sample was not analysed for this analyte
- ND Non Detect

Samples analysed as received. Solid samples expressed on a dry weight basis. "Temperature Upon Receipt" is representative of the whole shipment and may not reflect the temperature of individual samples.

Analysis conducted on samples submitted pursuant to or as part of Reg. 153/04, are in accordance to the Protocol for Analytical Methods Used in the Assessment of Properties under Part XV.1 of the Environmental Protection Act" published by the Ministry and dated March 9, 2004 as amended.

SGS provides criteria information (such as regulatory or guideline limits and summary of limit exceedances) as a service. Every attempt is made to ensure the criteria information in this report is accurate and current, however, it is not guaranteed. Comparison to the most current criteria is the responsibility of the client and SGS assumes no responsibility for the accuracy of the criteria levels indicated. This document is issued, on the Client's behalf, by the Company under its General Conditions of Service available on request and accessible at http://www.sgs.com/terms_and_conditions.htm. The Client's attention is drawn to the limitation of liability, indemnification and jurisdiction issues defined therein. Any other holder of this document is advised that information contained hereon reflects the Company's findings at the time of its intervention only and within the limits of Client's instructions, if any. The Company's sole responsibility is to its Client and this document does not exonerate parties to a transaction from exercising all their rights and obligations under the transaction documents.

This report must not be reproduced, except in full. This report supersedes all previous versions.

-- End of Analytical Report --



GHD Limited - 735

Attn : Steve Gagne

347 Pido Rd., Unit #29 Peterborough, ON K9J 6Z8, Canada

Phone: 705-749-3317 Fax: Schedule 5 Column 3, Column 1 metals

1

Project : 11212878-01Stoney Lake Landfill

04-June-2020

Date Rec. :	26 May 2020
LR Report:	CA14880-MAY20
Reference:	73519804, 11212878-01Stoney Lake Landfill, Steve Gagne

Copy:

CERTIFICATE OF ANALYSIS Final Report

Analysis	3: Analysis Completed Date	4: Analysis Completed Time	5: TW-2-2	6: TW-5-2	7: TW-6-2	8: TW-7-2	9: TW-9-2	10: TW-10-2	11: TW-11-2
Sample Date & Time			25-May-20	25-May-20	25-May-20	25-May-20	25-May-20	25-May-20	25-May-20
Temp Upon Receipt [°C]			5.0	5.0	5.0	5.0	5.0	5.0	5.0
BOD5 [mg/L]	01-Jun-20	15:25	< 4	< 4	< 4	< 4	4	6	6
TSS [mg/L]	01-Jun-20	08:14	25	246	15	254	3200	508	854
Alkalinity [mg/L as CaCO3]	02-Jun-20	11:47	238	352	361	341	237	575	222
pH [no unit]	02-Jun-20	11:47	7.91	7.79	7.97	7.53	8.02	7.02	7.80
Conductivity [uS/cm]	02-Jun-20	11:47	447	2880	783	1560	472	989	439
TDS [mg/L]	31-May-20	19:45	226	3100	454	1230	243	563	246
COD [mg/L]	01-Jun-20	15:25	< 8	25	16	20	14	31	< 8
Total P [mg/L]	28-May-20	15:16	< 0.03	< 0.03	0.04	0.25	0.30	0.11	0.27
TKN [as N mg/L]	28-May-20	15:52	< 0.5	0.9	1.6	< 0.5	< 0.5	21.6	< 0.5
NH3+NH4 [as N mg/L]	01-Jun-20	11:34	< 0.1	< 0.1	1.3	0.1	0.1	21.8	< 0.1
4AAP-Phenolics [mg/L]	01-Jun-20	14:44	< 0.001	0.004	0.001	0.005	< 0.001	0.005	0.002
SO4 [mg/L]	30-May-20	10:11	5	1600	49	470	15	13	5
CI [mg/L]	30-May-20	10:11	1	140	24	130	4	19	2

0002138333

Page 1 of 4

Data reported represents the sample submitted to SGS. Reproduction of this analytical report in full or in part is prohibited without prior written approval. Please refer to SGS General Conditions of Services located at https://www.sgs.ca/en/terms-and-conditions (Printed copies are available upon request.)



Project :	11212878-01Stoney Lake Landfill
LR Report :	CA14880-MAY20

Analysis	3: Analysis	4: Analysis	5: TW-2-2	6: TW-5-2	7: TW-6-2	8: TW-7-2	9: TW-9-2	10: TW-10-2	11: TW-11-2
	Completed Date	Completed Time	111 2 2	111 0 2	111 0 2		111 5 2	100 10 2	
NO2 [as N mg/L]	01-Jun-20	14:36	< 0.03	< 0.03	< 0.03	< 0.03	< 0.03	< 0.03	< 0.03
NO3 [as N mg/L]	01-Jun-20	14:36	0.69	5.76	0.17	< 0.06	0.07	< 0.06	2.38
Hg (tot) [µg/L]	02-Jun-20	15:24	< 0.01	< 0.01	< 0.01	< 0.01	< 0.01	< 0.01	< 0.01
As (diss) [mg/L]	01-Jun-20	16:43	< 0.0002	0.0002	< 0.0002	0.0003	< 0.0002	0.0003	< 0.0002
Ba (diss) [mg/L]	01-Jun-20	16:43	0.0255	0.0246	0.157	0.0553	0.205	0.193	0.0784
B (diss) [mg/L]	04-Jun-20	11:07	0.013	6.11	0.217	1.25	0.008	0.328	0.035
Ca (diss) [mg/L]	01-Jun-20	16:43	76.4	353	140	257	88.3	179	100
Cd (diss) [mg/L]	01-Jun-20	16:43	< 0.000003	0.000007	0.000004	< 0.000003	0.000005	0.000009	< 0.000003
Cr (diss) [mg/L]	01-Jun-20	16:43	< 0.00008	0.00030	0.00011	< 0.00008	0.00010	0.00030	< 0.00008
Cu (diss) [mg/L]	01-Jun-20	16:43	0.0006	0.0056	0.0012	0.0012	0.0009	0.0005	0.0008
Fe (diss) [mg/L]	01-Jun-20	16:43	< 0.007	< 0.007	< 0.007	0.093	< 0.007	1.38	< 0.007
K (diss) [mg/L]	01-Jun-20	16:43	0.488	1.47	9.65	2.43	0.757	16.7	1.20
Mg (diss) [mg/L]	01-Jun-20	16:43	1.90	122	12.0	30.5	2.99	13.0	1.98
Mn (diss) [mg/L]	01-Jun-20	16:43	0.00016	0.0160	0.0747	0.754	0.00032	2.96	0.00143
Na (diss) [mg/L]	01-Jun-20	16:43	1.58	120	20.6	108	3.01	22.2	3.10
Pb (diss) [mg/L]	01-Jun-20	16:43	< 0.00001	0.00003	< 0.00001	< 0.00001	0.00002	0.00002	0.00002
Zn (diss) [mg/L]	01-Jun-20	16:43	< 0.002	0.002	0.002	< 0.002	0.004	0.007	< 0.002
Benzene [ug/L]	01-Jun-20	11:34	< 0.5		< 0.5				
Bromodichloromethane [µg/L]	01-Jun-20	11:34	< 0.5		< 0.5				
Bromoform [µg/L]	01-Jun-20	11:34	< 0.5		< 0.5				
Bromomethane [µg/L]	01-Jun-20	11:34	< 0.5		< 0.5				
Carbon tetrachloride [µg/L]	01-Jun-20	11:34	< 0.2		< 0.2				
Chloroethane [µg/L]	01-Jun-20	11:34	< 5		< 5				
Chloroform [µg/L]	01-Jun-20	11:34	< 0.5		< 0.5				
Chloromethane [µg/L]	01-Jun-20	11:34	< 5		< 5				
Dibromochloromethane [µg/L]	01-Jun-20	11:34	< 0.5		< 0.5				
1,2-Dichlorobenzene [µg/L]	01-Jun-20	11:34	< 0.5		< 0.5				
1,3-Dichlorobenzene [µg/L]	01-Jun-20	11:34	< 0.5		< 0.5				
1,4-Dichlorobenzene [µg/L]	01-Jun-20	11:34	< 0.5		< 0.5				

0002138333

Page 2 of 4

Data reported represents the sample submitted to SGS. Reproduction of this analytical report in full or in part is prohibited without prior written approval. Please refer to SGS General Conditions of Services located at https://www.sgs.ca/en/terms-and-conditions (Printed copies are available upon request.)
Test method information available upon request. "Temperature Upon Receipt" is representative of the whole shipment and may not reflect the temperature of individual samples.

SGS Canada Inc. Environment-Health & Safety statement of conformity decision rule does not consider uncertainty when analytical results are compared to a specified standard or regulation.



Schedule 5 Column 3, Column 1 metals

Project :	11212878-01Stoney Lake Landfill
LR Report :	CA14880-MAY20

Analysis	3: Analysis Completed Date	4: Analysis Completed Time	5: TW-2-2	6: TW-5-2	7: TW-6-2	8: TW-7-2	9: TW-9-2	10: TW-10-2	11: TW-11-2
1,1-Dichloroethane [µg/L]	01-Jun-20	11:34	< 0.5		< 0.5				
1,2-Dichloroethane [µg/L]	01-Jun-20	11:34	< 0.5		< 0.5				
1,1-Dichloroethylene [µg/L]	01-Jun-20	11:34	< 0.5		< 0.5				
1,2-Dichloropropane [µg/L]	01-Jun-20	11:34	< 0.5		< 0.5				
trans-1,2-Dichloroet [µg/L]	02-Jun-20	15:24	< 0.5		< 0.5				
cis-1,2-Dichloroethe [µg/L]	02-Jun-20	15:24	< 0.5		< 0.5				
cis-1,3-Dichloroprop [µg/L]	01-Jun-20	11:34	< 0.5		< 0.5				
trans-1,3-Dichloropr [µg/L]	01-Jun-20	11:34	< 0.5		< 0.5				
Ethylbenzene [ug/L]	01-Jun-20	11:34	< 0.5		< 0.5				
Ethylenedibromide [µg/L]	01-Jun-20	11:34	< 0.2		< 0.2				
Dichloromethane [µg/L]	01-Jun-20	11:34	< 0.5		< 0.5				
Monochlorobenzene [µg/L]	01-Jun-20	11:34	< 0.5		< 0.5				
Styrene [µg/L]	01-Jun-20	11:34	< 0.5		< 0.5				
1,1,2,2-Tetrachloroe [µg/L]	01-Jun-20	11:34	< 0.5		< 0.5				
Tetrachloroethene [µg/L]	01-Jun-20	11:34	< 0.5		< 0.5				
Toluene [ug/L]	01-Jun-20	11:34	< 0.5		< 0.5				
Trichloroethylene [µg/L]	01-Jun-20	11:34	< 0.5		< 0.5				
Vinyl Chloride [µg/L]	01-Jun-20	11:34	< 0.2		< 0.2				
Trichlorofluorometha [µg/L]	01-Jun-20	11:34	< 5		< 5				
1,1,1-Trichloroethan [µg/L]	01-Jun-20	11:34	< 0.5		< 0.5				
1,1,2-Trichloroethan [µg/L]	01-Jun-20	11:34	< 0.5		< 0.5				
Xylene (total) [ug/L]	01-Jun-20	11:34	< 0.5		< 0.5				
o-xylene [ug/L]	01-Jun-20	11:34	< 0.5		< 0.5				
m-p-xylene [ug/L]	01-Jun-20	11:34	< 0.5		< 0.5				
1,1,1,2-Tetrachloroe [µg/L]	01-Jun-20	11:34	< 0.5		< 0.5				

Temperature of Sample upon Receipt: 5 degrees C Cooling Agent Present: Yes Custody Seal Present: No

Chain of Custody Number: NA

Page 3 of 4

Data reported represents the sample submitted to SGS. Reproduction of this analytical report in full or in part is prohibited without prior written approval. Please refer to SGS General Conditions of Services located at https://www.sgs.ca/en/terms-and-conditions (Printed copies are available upon request.)



Schedule 5 Column 3, Column 1 metals

 Project :
 11212878-01Stoney Lake Landfill

 LR Report :
 CA14880-MAY20

Jill Cumpbell

Jill Campbell, B.Sc.,GISAS Project Specialist, Environment, Health & Safety

0002138333

Page 4 of 4

Data reported represents the sample submitted to SGS. Reproduction of this analytical report in full or in part is prohibited without prior written approval. Please refer to SGS General Conditions of Services located at https://www.sgs.ca/en/terms-and-conditions (Printed copies are available upon request.)



SGS Canada Inc. P.O. Box 4300 - 185 Concession St. Lakefield - Ontario - KOL 2HO Phone: 705-652-2000 FAX: 705-652-6365

GHD Limited - 735

Attn : Steve Gagne

347 Pido Rd., Unit #29 Peterborough, ON K9J 6Z8, Canada

Phone: 705-749-3317 Fax:

Schedule 5 Column 3, Column 1 metals

Project: 11212878-01, Stoney Lake Landfill

13-July-2020

Date Rec.: 07 July 2020 LR Report: CA14189-JUL20 Reference: 73519804, 11212878-01, Stoney Lake Landfill

0002180816

1

Copy:

CERTIFICATE OF ANALYSIS **Final Report**

Analysis	3: Analysis Completed Date	4: Analysis Completed Time	5: SW-1	6: SW-8
Sample Date & Time			07-Jul-20	07-Jul-20
Temp Upon Receipt [°C]			29.0	29.0
BOD5 [mg/L]	13-Jul-20	15:40	4	< 4
TSS [mg/L]	13-Jul-20	12:21	7	137
Alkalinity [mg/L as CaCO3]	09-Jul-20	08:59	295	256
pH [No unit]	09-Jul-20	08:59	7.66	7.94
Conductivity [uS/cm]	09-Jul-20	08:59	529	424
TDS [mg/L]	08-Jul-20	15:38	363	306
COD [mg/L]	13-Jul-20	15:40	38	40
TKN [as N mg/L]	08-Jul-20	12:51	0.8	< 0.5
NH3+NH4 [as N mg/L]	08-Jul-20	13:13	< 0.1	< 0.1
4AAP-Phenolics [mg/L]	08-Jul-20	14:25	< 0.001	< 0.001
SO4 [mg/L]	10-Jul-20	16:39	< 2	< 2
CI [mg/L]	10-Jul-20	16:39	9	3
NO2 [as N mg/L]	10-Jul-20	12:41	< 0.03	< 0.03
NO3 [as N mg/L]	10-Jul-20	12:41	< 0.06	0.13
Hg (tot) [µg/L]	09-Jul-20	16:13	< 0.01	< 0.01
As (tot) [mg/L]	09-Jul-20	13:19	0.0011	0.0012
Ba (tot) [mg/L]	09-Jul-20	13:19	0.119	0.109
B (tot) [mg/L]	09-Jul-20	13:19	0.026	0.015
Ca (tot) [mg/L]	09-Jul-20	13:19	132	105
Cd (tot) [mg/L]	09-Jul-20	13:19	< 0.000003	< 0.000003
Cr (tot) [mg/L]	09-Jul-20	13:19	< 0.00008	< 0.00008
Cu (tot) [mg/L]	09-Jul-20	13:19	0.0007	0.0005
Fe (tot) [mg/L]	09-Jul-20	13:19	0.934*	0.345*
K (tot) [mg/L]	09-Jul-20	13:19	0.688	0.202
Mg (tot) [mg/L]	09-Jul-20	13:19	3.39	2.96

Page 1 of 2

Data reported represents the sample submitted to SGS. Reproduction of this analytical report in full or in part is prohibited without prior written approval. Please refer to SGS General Conditions of Services located at https://www.sgs.ca/en/terms-and-conditions (Printed copies are available upon request.) Test method information available upon request. "Temperature Upon Receipt" is representative of the whole shipment and may not reflect the temperature of individual samples.

SGS Canada Inc. Environment-Health & Safety statement of conformity decision rule does not consider uncertainty when analytical results are compared to a specified standard or



SGS Canada Inc. P.O. Box 4300 - 185 Concession St. Lakefield - Ontario - KOL 2HO Phone: 705-652-2000 FAX: 705-652-6365 Schedule 5 Column 3, Column 1 metals

Project : 11212878-01, Stoney Lake LR Report : Landfill CA14189-JUL20

Analysis	3: Analysis Completed Date	4: Analysis Completed Time	5: SW-1	6: SW-8
Mn (tot) [mg/L]	09-Jul-20	13:19	0.826	0.236
Na (tot) [mg/L]	09-Jul-20	13:19	8.41	3.50
P (tot) [mg/L]	09-Jul-20	13:19	0.061*	0.038*
Pb (tot) [mg/L]	09-Jul-20	13:19	< 0.00001	0.00006
Zn (tot) [mg/L]	09-Jul-20	13:19	< 0.002	0.004

Temperature of Sample upon Receipt: 29 degrees C Cooling Agent Present: Yes Custody Seal Present: Yes

Chain of Custody Number: NA


Jill Cumpbell

Jill Campbell, B.Sc., GISAS Project Specialist, Environment, Health & Safety

0002180816

Page 2 of 2 Data reported represents the sample submitted to SGS. Reproduction of this analytical report in full or in part is prohibited without prior written approval. Please refer to SGS General Conditions of Services located at https://www.sgs.ca/en/terms-and-conditions (Printed copies are available upon request.) Test method information available upon request. "Temperature Upon Receipt" is representative of the whole shipment and may not reflect the temperature of individual samples. SGS Canada Inc. Environment-Health & Safety statement of conformity decision rule does not consider uncertainty when analytical results are compared to a specified standard or





CA14337-NOV20 R

11212878-01, Stoney Lake Landfill

Prepared for

GHD Limited - 735



First Page

CLIENT DETAILS		LABORATORY DETAIL	s
Client	GHD Limited - 735	Project Specialist	Brad Moore Hon. B.Sc
		Laboratory	SGS Canada Inc.
Address	347 Pido Rd., Unit #29	Address	185 Concession St., Lakefield ON, K0L 2H0
	Peterborough, ON		
	K9J 6Z8. Canada		
Contact	Gus Bolin	Telephone	705-652-2143
Telephone	705-749-3317	Facsimile	705-652-6365
Facsimile		Email	brad.moore@sgs.com
Email	gus.bolin@ghd.com	SGS Reference	CA14337-NOV20
Project	11212878-01, Stoney Lake Landfill	Received	11/12/2020
Order Number		Approved	11/27/2020
Samples	Ground Water (4)	Report Number	CA14337-NOV20 R
<		Date Reported	11/27/2020

COMMENTS

Temperature of Sample upon Receipt: 8 degrees C Cooling Agent Present:Yes Custody Seal Present:Yes

Chain of Custody Number:NA

CI Duplicate: RPD for this parameter is outside control limits. The average of the two duplicates is less than five times the RL therefore a greater uncertainty is expected.

SIGNATORIES





TABLE OF CONTENTS

First Page	
Index	2
Results	3-5
Exceedance Summary	6
QC Summary	7-15
Legend	16
Annexes	17



CA14337-NOV20 R

Client: GHD Limited - 735

Project: 11212878-01, Stoney Lake Landfill

Project Manager: Gus Bolin

			0		F	0	7	0
PACKAGE: BTEX (WATER)				nple Number	5	6		8
				ample Name	TW-6-1	TW-7-1	TW-8-1	TW-9-1
L1 = ODWS_AO_OG / WATER / Table 4 - Drinking Water - I	-			ample Matrix	Ground Water	Ground Water	Ground Water	Ground Water
L2 = ODWS_MAC / WATER / Table 1,2 and 3 - Drinking Wa	-			Sample Date	12/11/2020	12/11/2020	12/11/2020	12/11/2020
Parameter	Units	RL	L1	L2	Result	Result	Result	Result
BTEX								
Benzene	ug/L	0.5			< 0.5	< 0.5	< 0.5	< 0.5
Toluene	ug/L	0.5			< 0.5	< 0.5	< 0.5	< 0.5
General Chemistry								
Alkalinity	mg/L as	2	500		454	224	268	235
	CaCO3							
Conductivity	uS/cm	2			977	487	483	511
Total Dissolved Solids	mg/L	30	500		609	283	283	300
Chemical Oxygen Demand	mg/L	8			14	< 8	< 8	< 8
Total Kjeldahl Nitrogen	as N mg/L	0.5			5.4	< 0.5	< 0.5	< 0.5
Ammonia+Ammonium (N)	as N mg/L	0.1			4.5	< 0.1	< 0.1	< 0.1
Dissolved Organic Carbon	mg/L	1	5		5	2	1	2
Metals and Inorganics								
Phosphorus (total)	mg/L	0.03			< 0.03	< 0.03	0.23	< 0.03
Sulphate	mg/L	2	500		80	19	9	24
Nitrite (as N)	as N mg/L	0.03		1	0.44	< 0.03	< 0.03	< 0.03
Nitrate (as N)	as N mg/L	0.06		10	0.98	0.10	2.00	0.14
Arsenic (dissolved)	mg/L	0.0002		0.01	< 0.0002	< 0.0002	< 0.0002	< 0.0002
Barium (dissolved)	mg/L	0.00002		1	0.279	0.165	0.0603	0.118
Boron (dissolved)	mg/L	0.002		5	0.091	0.009	< 0.002	0.013
Calcium (dissolved)	mg/L	0.01			178	97.3	106	104
Cadmium (dissolved)	mg/L	0.00000		0.005	0.000026	< 0.000003	< 0.000003	0.000004
		3						
Chromium (dissolved)	mg/L	0.00008		0.05	0.00017	0.00008	0.00014	0.00014



CA14337-NOV20 R

Client: GHD Limited - 735

Project: 11212878-01, Stoney Lake Landfill

Project Manager: Gus Bolin

			0		5	6	7	8
PACKAGE: Metals and Inorganics (WAT	ACKAGE: Metals and Inorganics (WATER)		Sa	mple Number	5	0	7	8
			S	ample Name	TW-6-1	TW-7-1	TW-8-1	TW-9-1
L1 = ODWS_AO_OG / WATER / Table 4 - Drinking Water - R	Reg O.169_03		s	ample Matrix	Ground Water	Ground Water	Ground Water	Ground Water
L2 = ODWS_MAC / WATER / Table 1,2 and 3 - Drinking Wate	er - Reg O.169_03			Sample Date	12/11/2020	12/11/2020	12/11/2020	12/11/2020
Parameter	Units	RL	L1	L2	Result	Result	Result	Result
Metals and Inorganics (continued)								
Copper (dissolved)	mg/L	0.0002	1		0.0009	0.0016	0.0008	0.0010
Iron (dissolved)	mg/L	0.007	0.3		0.132	0.024	0.010	0.044
Potassium (dissolved)	mg/L	0.009			7.72	1.27	1.70	1.22
Magnesium (dissolved)	mg/L	0.001			9.08	4.07	2.36	4.56
Manganese (dissolved)	mg/L	0.00001	0.05		1.21	0.00584	0.00357	0.0275
Sodium (dissolved)	mg/L	0.01	200	20	21.0	7.34	3.06	7.42
Phosphorus (dissolved)	mg/L	0.003			< 0.003	< 0.003	< 0.003	< 0.003
Lead (dissolved)	mg/L	0.00001		0.01	0.00010	0.00011	0.00006	0.00005
Zinc (dissolved)	mg/L	0.002	5		< 0.002	0.004	0.004	0.002
Other (ORP)								
рН	No unit	0.05	8.5		7.47	7.82	7.85	7.77
Chloride	mg/L	1	250		34	12	7	17
Mercury (total)	µg/L	0.01			< 0.01	< 0.01	< 0.01	< 0.01



CA14337-NOV20 R

Client: GHD Limited - 735

Project: 11212878-01, Stoney Lake Landfill

Project Manager: Gus Bolin

PACKAGE: Phenols (WATER)			S	ample Number	5	6	7	8
				Sample Name	TW-6-1	TW-7-1	TW-8-1	TW-9-1
L1 = ODWS_AO_OG / WATER / Table 4 - Drinking Water	- Reg O.169_03			Sample Matrix	Ground Water	Ground Water	Ground Water	Ground Water
L2 = ODWS_MAC / WATER / Table 1,2 and 3 - Drinking W	Vater - Reg 0.169_03			Sample Date	12/11/2020	12/11/2020	12/11/2020	12/11/2020
Parameter	Units	RL	L1	L2	Result	Result	Result	Result
Phenols								
4AAP-Phenolics	mg/L	0.002			< 0.002	< 0.002	< 0.002	< 0.002
VOCs								
1,4-Dichlorobenzene	µg/L	0.5			< 0.5	< 0.5	< 0.5	< 0.5
Dichloromethane	µg/L	0.5			< 0.5	< 0.5	< 0.5	< 0.5
Vinyl Chloride	µg/L	0.2			< 0.2	< 0.2	< 0.2	< 0.2



EXCEEDANCE SUMMARY

Parameter	Method	Units	Result	ODWS_AO_OG / WATER / Table 4 - Drinking Water - Reg O.169_03	ODWS_MAC / WATER / Table 1,2 and 3 - Drinking Water - Reg 0.169_03 L2
TW-6-1					
Total Dissolved Solids	SM 2540C	mg/L	609	500	
Manganese (dissolved)	SM 3030/EPA 200.8	mg/L	1.21	0.05	
Sodium (dissolved)	SM 3030/EPA 200.8	mg/L	21.0		20



QC SUMMARY

Alkalinity

Method: SM 2320 | Internal ref.: ME-CA-[ENVIEWL-LAK-AN-006

Parameter	QC batch	Units	RL	Method	Duplicate		LC	S/Spike Blank		M	atrix Spike / Ref	
	Reference		Blank RPD AC Spike (%) Recover	-		ry Limits %)	Spike Recovery	Recover	-			
						(%)	(%)	Low	High	(%)	Low	High
Alkalinity	EWL0225-NOV20	mg/L as CaCO3	2	< 2	ND	20	96	80	120	NA		

Ammonia by SFA

Method: SM 4500 | Internal ref.: ME-CA-IENVISFA-LAK-AN-007

Parameter	QC batch	Units	RL	Method	Duj	olicate	LC	S/Spike Blank		M	atrix Spike / Re	f.
	Reference			Blank	RPD	AC	Spike		əry Limits (%)	Spike Recovery		ery Limits %)
						(%)	Recovery (%)	Low	High	(%)	Low	High
Ammonia+Ammonium (N)	SKA0156-NOV20	as N mg/L	0.1	<0.1	ND	10	104	90	110	97	75	125



Anions by discrete analyzer

Method: US EPA 325.2 | Internal ref.: ME-CA-IENVIEWL-LAK-AN-026

Parameter	QC batch	Units	RL	Method	Duplicate		LC	S/Spike Blank		N	latrix Spike / Re	əf.
	Reference			Blank	RPD	(%) Recovery	Recover (%	-	Spike Recovery		ery Limits (%)	
						(%)	(%)	Low	High	(%)	Low	High
Chloride	DIO5102-NOV20	mg/L	1	4	22	20	104	80	120	94	75	125
Sulphate	DIO5102-NOV20	mg/L	2	<2	5	20	103	80	120	114	75	125

Anions by IC

Method: EPA300/MA300-Ions1.3 | Internal ref.: ME-CA-[ENV]IC-LAK-AN-001

Parameter	QC batch	Units	RL	Method	Duplicate		LC	S/Spike Blank		м	atrix Spike / Ref	i.
	Reference			Blank RPD AC Spike	Spike	Recove (%	-	Spike Recovery		ry Limits %)		
						(%)	(%)	Low	High	(%)	Low	High
Nitrite (as N)	DIO0348-NOV20	mg/L	0.03	<0.03	3	20	106	80	120	110	75	125
Nitrate (as N)	DIO0348-NOV20	mg/L	0.06	<0.06	2	20	103	80	120	105	75	125



QC SUMMARY

Carbon by SFA

Method: SM 5310 | Internal ref.: ME-CA-[ENVISFA-LAK-AN-009

Parameter	QC batch	Units	RL	Method	•		LC	S/Spike Blank		м	atrix Spike / Rei	
	Reference			Blank	RPD	AC	Spike		ery Limits %)	Spike Recovery	Recove	ry Limits 6)
						(%)	Recovery (%)	Low	High	(%)	Low	High
Dissolved Organic Carbon	SKA0179-NOV20	mg/L	1	<1	2	20	91	90	110	99	75	125

Chemical Oxygen Demand

Method: HACH 8000 | Internal ref.: ME-CA-IENVIEWL-LAK-AN-009

Parameter	QC batch	Units	RL	Method	•		LC	S/Spike Blank		M	latrix Spike / Ref	f.
	Reference		RPD	AC	Spike	Recove	•	Spike Recovery		ery Limits %)		
						(%)	Recovery (%)	Low	High	(%)	Low	High
Chemical Oxygen Demand	EWL0226-NOV20	mg/L	8	<8	7	20	104	80	120	104	75	125
Chemical Oxygen Demand	EWL0227-NOV20	mg/L	8	<8	11	20	98	80	120	103	75	125

Conductivity

Method: SM 2510 | Internal ref.: ME-CA-[ENV]EWL-LAK-AN-006

Parameter	QC batch	Units	RL	Method	Duplicate LCS/S		S/Spike Blank		м	atrix Spike / Ref		
	Reference			Blank	RPD	AC	Spike		ry Limits	Spike	Recover	y Limits
						(%)	Recovery	('	%)	Recovery	(%	6)
						(,	(%)	Low	High	(%)	Low	High
Conductivity	EWL0225-NOV20	uS/cm	2	< 2	0	20	99	90	110	NA		



Mercury by CVAAS

Method: SM 3112/SM 3112B | Internal ref.: ME-CA-IENVISPE-LAK-AN-004

Parameter	QC batch	Units	RL	Method	Dup	Duplicate		S/Spike Blank		м	atrix Spike / Ref	
	Reference	Reference		Blank	RPD	AC	Spike		ry Limits %)	Spike Recovery	Recover (9	-
						(%)	Recovery (%)	Low	High	(%)	Low	High
Mercury (total)	EHG0019-NOV20	ug/L	0.01	-0.00	ND	20	82	80	120	82	70	130



QC SUMMARY

Metals in aqueous samples - ICP-MS

Method: SM 3030/EPA 200.8 | Internal ref.: ME-CA-[ENV]SPE-LAK-AN-006

Parameter	QC batch	Units RL		Method	Dup	licate	LC	S/Spike Blank		Ma	atrix Spike / Ret	
	Reference			Blank	RPD	AC (%)	Spike Recovery	Recover (%	-	Spike Recovery	Recove	ry Limits %)
							(%)	Low	High	(%)	Low	High
Arsenic (dissolved)	EMS0083-NOV20	mg/L	0.0002	<0.0002	6	20	99	90	110	101	70	130
Barium (dissolved)	EMS0083-NOV20	mg/L	0.00002	<0.00002	5	20	102	90	110	103	70	130
Boron (dissolved)	EMS0083-NOV20	mg/L	0.002	<0.002	19	20	90	90	110	NV	70	130
Calcium (dissolved)	EMS0083-NOV20	mg/L	0.01	<0.01	3	20	101	90	110	100	70	130
Cadmium (dissolved)	EMS0083-NOV20	mg/L	0.000003	<0.00003	0	20	99	90	110	100	70	130
Chromium (dissolved)	EMS0083-NOV20	mg/L	0.00008	<0.00008	7	20	98	90	110	100	70	130
Copper (dissolved)	EMS0083-NOV20	mg/L	0.0002	<0.0002	3	20	99	90	110	99	70	130
Iron (dissolved)	EMS0083-NOV20	mg/L	0.007	<0.007	0	20	99	90	110	NV	70	130
Potassium (dissolved)	EMS0083-NOV20	mg/L	0.009	<0.009	3	20	107	90	110	98	70	130
Magnesium (dissolved)	EMS0083-NOV20	mg/L	0.001	<0.001	1	20	102	90	110	98	70	130
Manganese (dissolved)	EMS0083-NOV20	mg/L	0.00001	<0.00001	4	20	99	90	110	101	70	130
Sodium (dissolved)	EMS0083-NOV20	mg/L	0.01	<0.01	1	20	101	90	110	98	70	130
Lead (dissolved)	EMS0083-NOV20	mg/L	0.00001	<0.00001	0	20	100	90	110	97	70	130
Phosphorus (dissolved)	EMS0083-NOV20	mg/L	0.003	<0.003	1	20	105	90	110	NV	70	130
Zinc (dissolved)	EMS0083-NOV20	mg/L	0.002	<0.002	3	20	101	90	110	107	70	130



pН

Method: SM 4500 | Internal ref.: ME-CA-[ENV]EWL-LAK-AN-006

Parameter	QC batch	Units	RL	Method	Duplicate LCS/		S/Spike Blank		м	latrix Spike / Ref	:	
	Reference			Blank	RPD	AC	Spike		əry Limits %)	Spike Recovery	Recove	ry Limits 6)
					(%)	Recovery (%)	Low	High	(%)	Low	High	
рН	EWL0225-NOV20	No unit	0.05	NA	0		101			NA		

Phenols by SFA

Method: SM 5530B-D | Internal ref.: ME-CA-IENVISFA-LAK-AN-006

Parameter	QC batch	Units	RL	Method	Dup	olicate	LC	S/Spike Blank		м	latrix Spike / Ref	:
	Reference		Blank	RPD	AC	Spike		ry Limits %)	Spike Recovery	Recover	-	
					(%)	Recovery (%)	Low	High	(%)	Low	High	
4AAP-Phenolics	SKA0146-NOV20	mg/L	0.002	<0.002	ND	10	100	80	120	100	75	125

Phosphorus by SFA

Method: SM 4500-P J | Internal ref.: ME-CA-IENVISFA-LAK-AN-003

Parameter	QC batch	Units	RL	Method	Dup	Duplicate		LCS/Spike Blank			Matrix Spike / Ref.		
	Reference			Blank	RPD	AC	Spike		ry Limits %)	Spike Recovery		ry Limits %)	
						(%)	Recovery (%)	Low	High	(%)	Low	High	
Phosphorus (total)	SKA0157-NOV20	mg/L	0.03	<0.03	1	10	98	90	110	89	75	125	



QC SUMMARY

Solids Analysis

Method: SM 2540C | Internal ref.: ME-CA-[ENV]EWL-LAK-AN-005

Parameter	QC batch Reference			LC	S/Spike Blank		Matrix Spike / Ref.					
				Blank	RPD	AC	Spike	Recovery Limits (%)		Spike Recovery	Recovery Limits (%)	
						(%)	Recovery (%)	Low	High	(%)	Low	High
Total Dissolved Solids	EWL0219-NOV20	mg/L	30	<30	1	20	101	90	110	NA		

Total Nitrogen

Method: SM 4500-N C/4500-NO3- F | Internal ref.: ME-CA-IENVISFA-LAK-AN-002

Parameter	QC batch Units		Units RL	Method	Duplicate		LCS/Spike Blank			Matrix Spike / Ref.			
	Reference			Blank	RPD	AC	Spike	Recovery Limits (%)		Spike Recovery	Recovery Limits (%)		
						(%)	Recovery (%)	Low	High	(%)	Low	High	
Total Kjeldahl Nitrogen	SKA0159-NOV20	as N mg/L	0.5	<0.5	1	10	100	90	110	112	75	125	



Volatile Organics

Method: EPA 5030B/8260C | Internal ref.: ME-CA-[ENV]GC-LAK-AN-004

Parameter	QC batch	Units	RL	Method	Duplicate		LC	S/Spike Blank		Matrix Spike / Ref.		
	Reference			Blank	RPD	AC	Spike	Recovery Limits (%)		Spike Recovery	Recover (%	-
						(%)	Recovery (%)	Low	High	(%)	Low	High
1,4-Dichlorobenzene	GCM0269-NOV20	ug/L	0.5	<0.5	ND	30	95	60	130	97	50	140
Benzene	GCM0269-NOV20	ug/L	0.5	<0.5	ND	30	99	60	130	100	50	140
Dichloromethane	GCM0269-NOV20	ug/L	0.5	<0.5	ND	30	98	60	130	98	50	140
Toluene	GCM0269-NOV20	ug/L	0.5	<0.5	ND	30	99	60	130	100	50	140
Vinyl Chloride	GCM0269-NOV20	ug/L	0.2	<0.2	ND	30	103	60	130	101	50	140

Method Blank: a blank matrix that is carried through the entire analytical procedure. Used to assess laboratory contamination.

Duplicate: Paired analysis of a separate portion of the same sample that is carried through the entire analytical procedure. Used to evaluate measurement precision.

LCS/Spike Blank: Laboratory control sample or spike blank refer to a blank matrix to which a known amount of analyte has been added. Used to evaluate analyte recovery and laboratory accuracy without sample matrix effects.

Matrix Spike: A sample to which a known amount of the analyte of interest has been added. Used to evaluate laboratory accuracy with sample matrix effects.

Reference Material: a material or substance matrix matched to the samples that contains a known amount of the analyte of interest. A reference material may be used in place of a matrix spike.

RL: Reporting limit

RPD: Relative percent difference

AC: Acceptance criteria

Multielement Scan Qualifier: as the number of analytes in a scan increases, so does the chance of a limit exceedance by random chance as opposed to a real method problem. Thus, in multielement scans, for the LCS and matrix spike, up to 10% of the analytes may exceed the quoted limits by up to 10% absolute and the spike is considered acceptable.

Duplicate Qualifier: for duplicates as the measured result approaches the RL, the uncertainty associated with the value increases dramatically, thus duplicate acceptance limits apply only where the average of the two duplicates is greater than five times the RL. Matrix Spike Qualifier: for matrix spikes, as the concentration of the native analyte increases, the uncertainty of the matrix spike recovery increases. Thus, the matrix spike acceptance limits apply only when the concentration of the matrix spike is greater than or equal to the concentration of the native analyte.



CA14337-NOV20 R

QC SUMMARY

LEGEND

FOOTNOTES

NSS Insufficient sample for analysis.

- RL Reporting Limit.
- ↑ Reporting limit raised.
- ↓ Reporting limit lowered.
- NA The sample was not analysed for this analyte
- ND Non Detect

Samples analysed as received. Solid samples expressed on a dry weight basis. "Temperature Upon Receipt" is representative of the whole shipment and may not reflect the temperature of individual samples.

Analysis conducted on samples submitted pursuant to or as part of Reg. 153/04, are in accordance to the Protocol for Analytical Methods Used in the Assessment of Properties under Part XV.1 of the Environmental Protection Act" published by the Ministry and dated March 9, 2004 as amended.

SGS provides criteria information (such as regulatory or guideline limits and summary of limit exceedances) as a service. Every attempt is made to ensure the criteria information in this report is accurate and current, however, it is not guaranteed. Comparison to the most current criteria is the responsibility of the client and SGS assumes no responsibility for the accuracy of the criteria levels indicated. This document is issued, on the Client's behalf, by the Company under its General Conditions of Service available on request and accessible at http://www.sgs.com/terms_and_conditions.htm. The Client's attention is drawn to the limitation of liability, indemnification and jurisdiction issues defined therein. Any other holder of this document is advised that information contained hereon reflects the Company's findings at the time of its intervention only and within the limits of Client's instructions, if any. The Company's sole responsibility is to its Client and this document does not exonerate parties to a transaction from exercising all their rights and obligations under the transaction documents.

This report must not be reproduced, except in full. This report supersedes all previous versions.

-- End of Analytical Report --







CA14338-NOV20 R

11212878-01, Stoney Lake Landfill

Prepared for

GHD Limited - 735



First Page

CLIENT DETAILS		LABORATORY DETAIL	s
Client	GHD Limited - 735	Project Specialist	Brad Moore Hon. B.Sc
		Laboratory	SGS Canada Inc.
Address	347 Pido Rd., Unit #29	Address	185 Concession St., Lakefield ON, K0L 2H0
	Peterborough, ON		
	K9J 6Z8. Canada		
Contact	Gus Bolin	Telephone	705-652-2143
Telephone	705-749-3317	Facsimile	705-652-6365
Facsimile		Email	brad.moore@sgs.com
Email	gus.bolin@ghd.com	SGS Reference	CA14338-NOV20
Project	11212878-01, Stoney Lake Landfill	Received	11/12/2020
Order Number		Approved	11/27/2020
Samples	Ground Water (3)	Report Number	CA14338-NOV20 R
_		Date Reported	11/27/2020

COMMENTS

Temperature of Sample upon Receipt: 8 degrees C Cooling Agent Present:Yes Custody Seal Present:No

Chain of Custody Number:NA

CI Duplicate: RPD for this parameter is outside control limits. The average of the two duplicates is less than five times the RL therefore a greater uncertainty is expected.

SIGNATORIES





TABLE OF CONTENTS

First Page	1
Index	2
Results	3-4
Exceedance Summary	5
QC Summary	6-11
Legend	12
Annexes	13



CA14338-NOV20 R

Client: GHD Limited - 735

Project: 11212878-01, Stoney Lake Landfill

Project Manager: Gus Bolin

PACKAGE: General Chemistry (WATE	ER)		Sar	mple Number	5	6	7
				Sample Name	TW-2-1	TW-4-1	TW-5-1
L1 = ODWS_AO_OG / WATER / Table 4 - Drinking Wate	∍r - Reg O.169_03			Sample Matrix		Ground Water	Ground Water
L2 = ODWS_MAC / WATER / Table 1,2 and 3 - Drinking	Water - Reg 0.169_03			Sample Date	12/11/2020	12/11/2020	12/11/2020
Parameter	Units	RL	L1	L2	Result	Result	Result
General Chemistry							
Alkalinity	mg/L as	2	500		258	271	412
	CaCO3		<u> </u>				
Conductivity	uS/cm	2	<u> </u>		499	559	2780
Total Dissolved Solids	mg/L	30	500		300	380	2560
Chemical Oxygen Demand	mg/L	8	<u> </u>		< 8	< 8	39
Ammonia+Ammonium (N)	as N mg/L	0.1			< 0.1	< 0.1	0.8
Dissolved Organic Carbon	mg/L	1	5		2	2	12
Metals and Inorganics							
Sulphate	mg/L	2	500		8	15	1200
Nitrate (as N)	as N mg/L	0.06	<u> </u>	10	2.68	3.89	< 0.06
Barium (dissolved)	mg/L	0.00002		1	0.0283	0.0300	0.0302
Boron (dissolved)	mg/L	0.002	<u> </u>	5	0.023	< 0.002	1.57
Calcium (dissolved)	mg/L	0.01			105	114	482
Iron (dissolved)	mg/L	0.007	0.3		0.017	0.021	3.48
Magnesium (dissolved)	mg/L	0.001			1.76	2.49	52.1
Sodium (dissolved)	mg/L	0.01	200	20	4.60	3.20	85.4
Arsenic (dissolved)	mg/L	0.0002	1	0.01	< 0.0002	< 0.0002	0.0004
Cadmium (dissolved)	mg/L	0.00000		0.005	< 0.000003	< 0.00003	< 0.000003
		3					
Chromium (dissolved)	mg/L	0.00008	1	0.05	0.00021	0.00014	0.00025
Copper (dissolved)	mg/L	0.0002	1		0.0008	0.0008	0.0006
Lead (dissolved)	mg/L	0.00001		0.01	0.00005	0.00007	0.00006
Manganese (dissolved)	mg/L	0.00001	0.05		0.00026	0.00183	0.547



CA14338-NOV20 R

Client: GHD Limited - 735

Project: 11212878-01, Stoney Lake Landfill

Project Manager: Gus Bolin

PACK	AGE: Metals and Inorganics	(WATER)		Sa	mple Number	5	6	7
	-			s	Sample Name	TW-2-1	TW-4-1	TW-5-1
L1 = OD\	WS_AO_OG / WATER / Table 4 - Drinking \	Water - Reg 0.169_03		s	ample Matrix	Ground Water	Ground Water	Ground Water
L2 = ODV	WS_MAC / WATER / Table 1,2 and 3 - Drin	king Water - Reg O.169_03			Sample Date	12/11/2020	12/11/2020	12/11/2020
Par	ameter	Units	RL	L1	L2	Result	Result	Result
Metals	s and Inorganics (continued)							
Pot	assium (dissolved)	mg/L	0.009			0.851	1.36	5.71
Zino	c (dissolved)	mg/L	0.002	5		< 0.002	< 0.002	< 0.002
Other	(ORP)							
pН		No unit	0.05	8.5		7.72	7.67	7.21
Chl	oride	mg/L	1	250		7	7	190



EXCEEDANCE SUMMARY

				ODWS_AO_OG / WATER / Table 4 - Drinking Water -	ODWS_MAC / WATER / Tabl 1,2 and 3 -
				Reg O.169_03	Drinking Water
					Reg O.169_03
Parameter	Method	Units	Result	L1	L2
Total Dissolved Solids	SM 2540C	mg/L	2560	500	
Iron (dissolved)	SM 3030/EPA 200.8	mg/L	3.48	0.3	
Manganese (dissolved)	SM 3030/EPA 200.8	mg/L	0.547	0.05	
Sodium (dissolved)	SM 3030/EPA 200.8	mg/L	85.4		20
Dissolved Organic Carbon	SM 5310	mg/L	12	5	
Sulphate	US EPA 375.4	mg/L	1200	500	



QC SUMMARY

Alkalinity

Method: SM 2320 | Internal ref.: ME-CA-[ENVIEWL-LAK-AN-006

Parameter	QC batch	Units	RL	Method	Dup	licate	LC	S/Spike Blank		м	atrix Spike / R	x Spike / Ref.	
	Reference	Reference		Blank	RPD	AC (%)	Spike Recovery	Recovery Limits (%)		Spike Recovery		very Limits (%)	
						(%)	(%)	Low	High	(%)	Low	High	
Alkalinity	EWL0233-NOV20	mg/L as CaCO3	2	< 2	3	20	100	80	120	NA			

Ammonia by SFA

Method: SM 4500 | Internal ref.: ME-CA-IENVISFA-LAK-AN-007

Parameter	QC batch	Units	RL	Method	Duj	Duplicate		S/Spike Blank		Matrix Spike / Ref.		
Refe	Reference			Blank	RPD	AC	Spike Recovery (%)	Recovery Limits (%)		Spike Recovery	Recovery Limits (%)	
						(%)		Low	High	(%)	Low	High
Ammonia+Ammonium (N)	SKA0156-NOV20	as N mg/L	0.1	<0.1	ND	10	104	90	110	97	75	125



Anions by discrete analyzer

Method: US EPA 325.2 | Internal ref.: ME-CA-[ENV]EWL-LAK-AN-026

Parameter	QC batch	Units	RL	Method	Duplicate		LCS/Spike Blank			Matrix Spike / Ref.		
	Reference			Blank	RPD	AC (%)	Spike Recovery	Recover (%	•	Spike Recovery	Recove	ry Limits 6)
						(10)	(%)	Low	High	(%)	Low	High
Chloride	DIO5102-NOV20	mg/L	1	4	22	20	104	80	120	94	75	125
Sulphate	DIO5102-NOV20	mg/L	2	<2	5	20	103	80	120	114	75	125
Sulphate	DIO5106-NOV20	mg/L	2	<2	1	20	99	80	120	102	75	125

Anions by IC

Method: EPA300/MA300-Ions1.3 | Internal ref.: ME-CA-IENVIIC-LAK-AN-001

Parameter	QC batch	Units	RL	Method	Dup	olicate	LC	S/Spike Blank		м	latrix Spike / Ref	i.
	Reference			Blank	RPD	AC	Spike		ery Limits %)	Spike Recovery		ry Limits %)
						(%)	Recovery (%)	Low	High	(%)	Low	High
Nitrate (as N)	DIO0348-NOV20	mg/L	0.06	<0.06	2	20	103	80	120	105	75	125



QC SUMMARY

Carbon by SFA

Method: SM 5310 | Internal ref.: ME-CA-[ENVISFA-LAK-AN-009

Parameter	QC batch	Units	RL	Method	Duplicate LCS/Spike Blank Recovery Limits			м	atrix Spike / Ret			
	Reference			Blank	RPD	AC	Spike		ry Limits %)	Spike Recovery	Recove	ry Limits %)
						(%)	Recovery (%)	Low	High	(%)	Low	High
Dissolved Organic Carbon	SKA0179-NOV20	mg/L	1	<1	2	20	91	90	110	99	75	125

Chemical Oxygen Demand

Method: HACH 8000 | Internal ref.: ME-CA-IENVIEWL-LAK-AN-009

Parameter	QC batch	Units	RL	Method	Dup	olicate	LC	S/Spike Blank		м	latrix Spike / Ref	
	Reference			Blank	RPD	AC	Spike		ery Limits %)	Spike Recovery	Recover	-
						(%)	Recovery (%)	Low	High	(%)	Low	High
Chemical Oxygen Demand	EWL0226-NOV20	mg/L	8	<8	7	20	104	80	120	104	75	125

Conductivity

Method: SM 2510 | Internal ref.: ME-CA-IENVIEWL-LAK-AN-006

Parameter	QC batch	Units	RL	Method	Dup	olicate	LC	S/Spike Blank		M	atrix Spike / Re	f.
	Reference			Blank	RPD	AC	Spike		ry Limits %)	Spike Recovery		ry Limits %)
						(%)	Recovery (%)	Low	High	(%)	Low	High
Conductivity	EWL0233-NOV20	uS/cm	2	< 2	3	20	99	90	110	NA		



QC SUMMARY

Metals in aqueous samples - ICP-MS

Method: SM 3030/EPA 200.8 | Internal ref.: ME-CA-[ENV]SPE-LAK-AN-006

Parameter	QC batch	Units	RL	Method	Dup	olicate	LC	S/Spike Blank		Ma	atrix Spike / Ref	,
	Reference			Blank	RPD	AC (%)	Spike Recovery	Recover (%	•	Spike Recovery	Recover (9	
						(70)	(%)	Low	High	(%)	Low	High
Arsenic (dissolved)	EMS0083-NOV20	mg/L	0.0002	<0.0002	6	20	99	90	110	101	70	130
Barium (dissolved)	EMS0083-NOV20	mg/L	0.00002	<0.00002	5	20	102	90	110	103	70	130
Boron (dissolved)	EMS0083-NOV20	mg/L	0.002	<0.002	19	20	90	90	110	NV	70	130
Calcium (dissolved)	EMS0083-NOV20	mg/L	0.01	<0.01	3	20	101	90	110	100	70	130
Cadmium (dissolved)	EMS0083-NOV20	mg/L	0.000003	<0.000003	0	20	99	90	110	100	70	130
Chromium (dissolved)	EMS0083-NOV20	mg/L	0.00008	<0.00008	7	20	98	90	110	100	70	130
Copper (dissolved)	EMS0083-NOV20	mg/L	0.0002	<0.0002	3	20	99	90	110	99	70	130
Iron (dissolved)	EMS0083-NOV20	mg/L	0.007	<0.007	0	20	99	90	110	NV	70	130
Potassium (dissolved)	EMS0083-NOV20	mg/L	0.009	<0.009	3	20	107	90	110	98	70	130
Magnesium (dissolved)	EMS0083-NOV20	mg/L	0.001	<0.001	1	20	102	90	110	98	70	130
Manganese (dissolved)	EMS0083-NOV20	mg/L	0.00001	<0.00001	4	20	99	90	110	101	70	130
Sodium (dissolved)	EMS0083-NOV20	mg/L	0.01	<0.01	1	20	101	90	110	98	70	130
Lead (dissolved)	EMS0083-NOV20	mg/L	0.00001	<0.00001	0	20	100	90	110	97	70	130
Zinc (dissolved)	EMS0083-NOV20	mg/L	0.002	<0.002	3	20	101	90	110	107	70	130



pН

Method: SM 4500 | Internal ref.: ME-CA-IENVIEWL-LAK-AN-006

Parameter	QC batch	Units	RL	Method	Dup	licate	LC	S/Spike Blank		M	atrix Spike / Ref	
	Reference			Blank	RPD	AC	Spike		ery Limits %)	Spike Recovery	Recover (%	ry Limits 6)
						(%)	Recovery (%)	Low	High	(%)	Low	High
рН	EWL0233-NOV20	No unit	0.05	NA	1		101			NA		

Solids Analysis

Method: SM 2540C | Internal ref.: ME-CA-IENVIEWL-LAK-AN-005

Parameter	QC batch	Units	RL	Method	Dup	licate	LC	S/Spike Blank		м	atrix Spike / Re	f.
	Reference			Blank	RPD	AC	Spike		ery Limits %)	Spike Recovery		ery Limits %)
						(%)	Recovery (%)	Low	High	(%)	Low	High
Total Dissolved Solids	EWL0216-NOV20	mg/L	30	<30	1	20	94	90	110	NA		



QC SUMMARY

Method Blank: a blank matrix that is carried through the entire analytical procedure. Used to assess laboratory contamination.

Duplicate: Paired analysis of a separate portion of the same sample that is carried through the entire analytical procedure. Used to evaluate measurement precision.

LCS/Spike Blank: Laboratory control sample or spike blank refer to a blank matrix to which a known amount of analyte has been added. Used to evaluate analyte recovery and laboratory accuracy without sample matrix effects.

Matrix Spike: A sample to which a known amount of the analyte of interest has been added. Used to evaluate laboratory accuracy with sample matrix effects.

Reference Material: a material or substance matrix matched to the samples that contains a known amount of the analyte of interest. A reference material may be used in place of a matrix spike.

RL: Reporting limit

RPD: Relative percent difference

AC: Acceptance criteria

Multielement Scan Qualifier: as the number of analytes in a scan increases, so does the chance of a limit exceedance by random chance as opposed to a real method problem. Thus, in multielement scans, for the LCS and matrix spike, up to 10% of the analytes may exceed the quoted limits by up to 10% absolute and the spike is considered acceptable.

Duplicate Qualifier: for duplicates as the measured result approaches the RL, the uncertainty associated with the value increases dramatically, thus duplicate acceptance limits apply only where the average of the two duplicates is greater than five times the RL. **Matrix Spike Qualifier**: for matrix spikes, as the concentration of the native analyte increases, the uncertainty of the matrix spike recovery increases. Thus, the matrix spike acceptance limits apply only when the concentration of the matrix spike is greater than or equal to the concentration of the native analyte.

LEGEND

FOOTNOTES

NSS Insufficient sample for analysis.

- RL Reporting Limit.
- ↑ Reporting limit raised.
- ↓ Reporting limit lowered.
- NA The sample was not analysed for this analyte
- ND Non Detect

Samples analysed as received. Solid samples expressed on a dry weight basis. "Temperature Upon Receipt" is representative of the whole shipment and may not reflect the temperature of individual samples.

Analysis conducted on samples submitted pursuant to or as part of Reg. 153/04, are in accordance to the Protocol for Analytical Methods Used in the Assessment of Properties under Part XV.1 of the Environmental Protection Act" published by the Ministry and dated March 9, 2004 as amended.

SGS provides criteria information (such as regulatory or guideline limits and summary of limit exceedances) as a service. Every attempt is made to ensure the criteria information in this report is accurate and current, however, it is not guaranteed. Comparison to the most current criteria is the responsibility of the client and SGS assumes no responsibility for the accuracy of the criteria levels indicated. This document is issued, on the Client's behalf, by the Company under its General Conditions of Service available on request and accessible at http://www.sgs.com/terms_and_conditions.htm. The Client's attention is drawn to the limitation of liability, indemnification and jurisdiction issues defined therein. Any other holder of this document is advised that information contained hereon reflects the Company's findings at the time of its intervention only and within the limits of Client's instructions, if any. The Company's sole responsibility is to its Client and this document does not exonerate parties to a transaction from exercising all their rights and obligations under the transaction documents.

This report must not be reproduced, except in full. This report supersedes all previous versions.

-- End of Analytical Report --





CA14339-NOV20 R

11212878-01, Stoney Lake Landfill

Prepared for

GHD Limited - 735



First Page

CLIENT DETAILS	S	LABORATORY DETAIL	.S
Client	GHD Limited - 735	Project Specialist	Jill Campbell, B.Sc.,GISAS
		Laboratory	SGS Canada Inc.
Address	347 Pido Rd., Unit #29	Address	185 Concession St., Lakefield ON, K0L 2H0
	Peterborough, ON		
	K9J 6Z8. Canada		
Contact	Gus Bolin	Telephone	2165
Telephone	705-749-3317	Facsimile	705-652-6365
Facsimile		Email	jill.campbell@sgs.com
Email	gus.bolin@ghd.com	SGS Reference	CA14339-NOV20
Project	11212878-01, Stoney Lake Landfill	Received	11/12/2020
Order Number		Approved	11/27/2020
Samples	Ground Water (8)	Report Number	CA14339-NOV20 R
<		Date Reported	11/27/2020

COMMENTS

Temperature of Sample upon Receipt: 8 degrees C Cooling Agent Present:Yes Custody Seal Present:YEs

Chain of Custody Number:NA

CI Duplicate: RPD for this parameter is outside control limits. The average of the two duplicates is less than five times the RL therefore a greater uncertainty is expected.

SIGNATORIES

Jill Campbell, B.Sc.,GISAS

Jill Cumpbell

TABLE OF CONTENTS

First Page	1-2
Index	3
Results	4-8
Exceedance Summary	9
QC Summary	10-20
Legend	21
Annexes	22



CA14339-NOV20 R

Client: GHD Limited - 735

Project: 11212878-01, Stoney Lake Landfill

Project Manager: Gus Bolin

ACKAGE: PWQO - BTEX (WATER)			Sample Number	5	7						
			Sample Name	TW-2-2	TW-6-2						
= PWQO / WATER / Table 2 - General - July 1999 PIB	S 3303E		Sample Matrix	Ground Water	Ground Water						
			Sample Date	12/11/2020	12/11/2020						
Parameter	Units	RL	L1	Result	Result						
TEX											
Benzene	ug/L	0.5	100	< 0.5	< 0.5						
Toluene	ug/L	0.5	0.8	< 0.5	< 0.5						
Ethylbenzene	ug/L	0.5	8	< 0.5	< 0.5						
Xylene (total)	ug/L	0.5		< 0.5	< 0.5						
o-xylene	ug/L	0.5	40	< 0.5	< 0.5						
m/p-xylene	ug/L	0.5	2	< 0.5	< 0.5						
= PWQO / WATER / Table 2 - General - July 1999 PIB	S 3303E		Sample Name Sample Matrix	TW-2-2 Ground Water	TW-5-2 Ground Water	TW-6-2 Ground Water	TW-7-2 Ground Water	TW-8-2 Ground Water	TW-9-2 Ground Water	TW-10-2 Ground Water	TW-11-2 Ground Wate
			Sample Date	12/11/2020	12/11/2020	12/11/2020	12/11/2020	12/11/2020	12/11/2020	12/11/2020	12/11/2020
Parameter	Units	RL	L1	Result	Result						
eneral Chemistry											
Biochemical Oxygen Demand (BOD5)	mg/L	2		8	5	< 4↑	< 4↑	< 4↑	< 4↑	11	12
Total Suspended Solids	mg/L	2		17	83	20	200	1350	341	802	654
Alkalinity	mg/L as	2		594	429	446	348	1080	531	637	543
	CaCO3										
Conductivity	uS/cm	2		1380	4180	1110	1610	523	478	1190	1280
Total Dissolved Solids	mg/L	30		1040	4070	757	1200	397	303	694	746
Chemical Oxygen Demand	mg/L	8		48	47	14	14	9	13	44	39
Total Kjeldahl Nitrogen	as N mg/L	0.5		< 0.5	1.4	1.8	0.7	< 0.5	< 0.5	19.9	23.6



CA14339-NOV20 R

Client: GHD Limited - 735

Project: 11212878-01, Stoney Lake Landfill

Project Manager: Gus Bolin

								Samplers: Gus E	Bolin		
PACKAGE: PWQO - Metals and Inor g (WATER)	ganics		Sample Number	5	6	7	8	9	10	11	12
_1 = PWQO / WATER / Table 2 - General - July 1999 Pi	PIBS 3303E		Sample Name Sample Matrix Sample Date	TW-2-2 Ground Water 12/11/2020	TW-5-2 Ground Water 12/11/2020	TW-6-2 Ground Water 12/11/2020	TW-7-2 Ground Water 12/11/2020	TW-8-2 Ground Water 12/11/2020	TW-9-2 Ground Water 12/11/2020	TW-10-2 Ground Water 12/11/2020	TW-11-2 Ground Water 12/11/2020
Parameter	Units	RL	L1	Result	Result						
Metals and Inorganics											
Phosphorus (total)	mg/L	0.03		< 0.03	0.04	< 0.03	0.15	0.77	0.29	0.19	0.14
Sulphate	mg/L	2		220	2300	98	410	7	24	83	69
Nitrite (as N)	as N mg/L	0.03		< 0.03	< 0.03	0.07	< 0.03	< 0.03	0.03	0.25	0.04
Nitrate (as N)	as N mg/L	0.06		< 0.06	7.25	0.08	< 0.06	1.18	0.21	3.41	1.06
Arsenic (dissolved)	mg/L	0.0002		0.0017	0.0008	0.0004	0.0010	0.0003	0.0002	0.0004	0.0006
Barium (dissolved)	mg/L	0.00002		0.116	0.0335	0.241	0.0962	0.0436	0.205	0.279	0.272
Boron (dissolved)	mg/L	0.002		0.389	8.95	0.361	1.39	0.093	0.058	0.393	0.336
Calcium (dissolved)	mg/L	0.01		334	618	218	244	128	108	241	176
Cadmium (dissolved)	mg/L	0.00000 3		0.000012	0.000009	0.000014	0.000003	< 0.000003	< 0.000003	0.000038	0.000005
Chromium (dissolved)	mg/L	0.00008		0.00010	0.00021	< 0.00008	0.00014	< 0.00008	< 0.00008	0.00016	0.00022
Copper (dissolved)	mg/L	0.0002		0.0009	0.0105	0.0024	0.0007	0.0013	0.0005	0.0028	0.0008
Iron (dissolved)	mg/L	0.007		3.36	0.021	0.018	1.52	< 0.007	0.023	0.840	5.23
Potassium (dissolved)	mg/L	0.009		1.48	2.60	5.99	2.80	1.18	0.941	19.0	20.5
Magnesium (dissolved)	mg/L	0.001		16.1	230	12.6	26.8	3.05	3.67	13.4	19.1
Manganese (dissolved)	mg/L	0.00001		2.14	0.0228	0.781	1.66	0.00167	0.0258	1.25	0.652
Sodium (dissolved)	mg/L	0.01		18.9	213	37.8	114	2.39	3.38	24.2	39.0
Lead (dissolved)	mg/L	0.00001		0.00002	0.00009	0.00003	0.00006	0.00002	0.00001	0.00002	0.00001
Zinc (dissolved)	mg/L	0.002		0.003	0.003	< 0.002	0.003	0.004	< 0.002	0.005	< 0.002



CA14339-NOV20 R

Client: GHD Limited - 735

Project: 11212878-01, Stoney Lake Landfill

Project Manager: Gus Bolin

PACKAGE: PWQO - Other (ORP) (WATER)			Sample Number	5	6	7	8	9	10	11	12
			Sample Name	TW-2-2	TW-5-2	TW-6-2	TW-7-2	TW-8-2	TW-9-2	TW-10-2	TW-11-2
1 = PWQO / WATER / Table 2 - General - July 1999 PIBS 3303E			Sample Matrix	Ground Water							
			Sample Date	12/11/2020	12/11/2020	12/11/2020	12/11/2020	12/11/2020	12/11/2020	12/11/2020	12/11/2020
Parameter	Units	RL	L1	Result							
Other (ORP)											
рН	No unit	0.05	8.5	7.23	7.53	7.74	7.61	7.69	7.86	7.55	7.42
Chloride	mg/L	1		16	250	53	140	3	5	18	62
Mercury (total)	µg/L	0.01	0.2	< 0.01	< 0.01	< 0.01	< 0.01	< 0.01	< 0.01	< 0.01	< 0.01
PACKAGE: PWQO - Phenols (WATER)			Sample Number	5	6	7	8	9	10	11	12
			Sample Name	TW-2-2	TW-5-2	TW-6-2	TW-7-2	TW-8-2	TW-9-2	TW-10-2	TW-11-2
.1 = PWQO / WATER / Table 2 - General - July 1999 PIBS 3303E			Sample Matrix	Ground Water							
			Sample Date	12/11/2020	12/11/2020	12/11/2020	12/11/2020	12/11/2020	12/11/2020	12/11/2020	12/11/2020
Parameter	Units	RL	L1	Result							
Phenols											
4AAP-Phenolics	mg/L	0.001	0.001	< 0.001	< 0.001	< 0.001	< 0.001	< 0.001	< 0.001	0.001	< 0.001
PACKAGE: PWQO - THMs (VOC) (WATER)			Sample Number	5	7						
			Sample Name	TW-2-2	TW-6-2						
1 = PWQO / WATER / Table 2 - General - July 1999 PIBS 3303E			Sample Matrix	Ground Water	Ground Water						
			Sample Date	12/11/2020	12/11/2020						
Parameter	Units	RL	L1	Result	Result						
THMs (VOC)											
Bromodichloromethane	µg/L	0.5	200	< 0.5	< 0.5						
Bromoform	µg/L	0.5	60	< 0.5	< 0.5						
Dibromochloromethane	µg/L	0.5	40	< 0.5	< 0.5						



CA14339-NOV20 R

Client: GHD Limited - 735

Project: 11212878-01, Stoney Lake Landfill

Project Manager: Gus Bolin

		_	e.	_
				7
		Sample Name	TW-2-2	TW-6-2
3303E		Sample Matrix		Ground Water
		Sample Date	12/11/2020	12/11/2020
Units	RL	L1	Result	Result
µg/L	0.5	4	< 0.5	< 0.5
µg/L	0.5		< 0.5	< 0.5
µg/L	0.2	600	< 0.2	< 0.2
µg/L	0.5	0.9	< 0.5	< 0.5
µg/L	0.2		< 0.2	< 0.2
µg/L	5.0		< 5	< 5
μg/L	0.5		< 0.5	< 0.5
μg/L	5.0		< 5	< 5
μg/L	0.5	2.5	< 0.5	< 0.5
μg/L	0.5	2.5	< 0.5	< 0.5
μg/L	0.5	200	< 0.5	< 0.5
μg/L	0.5	100	< 0.5	< 0.5
μg/L	0.5	40	< 0.5	< 0.5
μg/L	0.5	0.7	< 0.5	< 0.5
μg/L	0.5	200	< 0.5	< 0.5
μg/L	0.5	200	< 0.5	< 0.5
µg/L	0.5		< 0.5	< 0.5
μg/L	0.5	7	< 0.5	< 0.5
μg/L	0.2	5	< 0.2	< 0.2
μg/L	0.5		< 0.5	< 0.5
μg/L	0.5	4	< 0.5	< 0.5
	0.5	70	< 0.5	< 0.5
	0.5		< 0.5	< 0.5
	Units μg/L μg/L	Units RL μg/L 0.5 μg/L 0.5 μg/L 0.2 μg/L 0.2 μg/L 0.2 μg/L 0.2 μg/L 0.2 μg/L 0.5 μg/L 0.5 <td>ЗЗОЗЕ Sample Matrix Sample Date Units RL L1 µg/L 0.5 4 µg/L 0.5 4 µg/L 0.5 0.9 µg/L 0.2 600 µg/L 0.2 600 µg/L 0.5 0.9 µg/L 0.5 0.9 µg/L 0.5 0.9 µg/L 0.5 100 µg/L 0.5 2.5 µg/L 0.5 2.5 µg/L 0.5 2.00 µg/L 0.5 100 µg/L 0.5 2.00 µg/L 0.5 2.00 µg/L 0.5 2.00 µg/L 0.5 2.00 µg/L 0.5 7 µg/L 0.5 7 µg/L 0.5 7 µg/L 0.5 4 µg/L 0.5 4 µg/L 0.5 70<!--</td--><td>Sample Name TW-2-2 Sample Matrx Ground Water Junits RL L1 Result µg/L 0.5 4 < 0.5</td> µg/L 0.5 4 < 0.5</td> µg/L 0.5 600 < 0.2	ЗЗОЗЕ Sample Matrix Sample Date Units RL L1 µg/L 0.5 4 µg/L 0.5 4 µg/L 0.5 0.9 µg/L 0.2 600 µg/L 0.2 600 µg/L 0.5 0.9 µg/L 0.5 0.9 µg/L 0.5 0.9 µg/L 0.5 100 µg/L 0.5 2.5 µg/L 0.5 2.5 µg/L 0.5 2.00 µg/L 0.5 100 µg/L 0.5 2.00 µg/L 0.5 2.00 µg/L 0.5 2.00 µg/L 0.5 2.00 µg/L 0.5 7 µg/L 0.5 7 µg/L 0.5 7 µg/L 0.5 4 µg/L 0.5 4 µg/L 0.5 70 </td <td>Sample Name TW-2-2 Sample Matrx Ground Water Junits RL L1 Result µg/L 0.5 4 < 0.5</td> µg/L 0.5 4 < 0.5	Sample Name TW-2-2 Sample Matrx Ground Water Junits RL L1 Result µg/L 0.5 4 < 0.5



Client: GHD Limited - 735

Project: 11212878-01, Stoney Lake Landfill

Project Manager: Gus Bolin

PACKAGE: PWQO - VOCs (WATER)			Sample Num	ber 5	7
			Sample Na	me TW-2-2	TW-6-2
L1 = PWQO / WATER / Table 2 - General - July 1999 PIBS	S 3303E		Sample Ma	trix Ground Water	Ground Water
			Sample D	ate 12/11/2020	12/11/2020
Parameter	Units	RL	L1	Result	Result
VOCs (continued)					
Trichloroethylene	µg/L	0.5	20	< 0.5	< 0.5
Trichlorofluoromethane	µg/L	5.0		< 5	< 5
1,1,1-Trichloroethane	µg/L	0.5	10	< 0.5	< 0.5
1,1,2-Trichloroethane	μg/L	0.5	800	< 0.5	< 0.5



EXCEEDANCE SUMMARY

No exceedances are present above the regulatory limit(s) indicated



QC SUMMARY

Alkalinity

Method: SM 2320 | Internal ref.: ME-CA-[ENVIEWL-LAK-AN-006

Parameter	QC batch	Units	RL	Method	Dup	licate	LC	S/Spike Blank		Matrix Spike / Ref.		
	Reference			Blank	RPD	AC	Spike	Recovery Limits (%)		Spike Recovery	Recovery Limits (%)	
						(%)	Recovery (%)	Low	High	(%)	Low	High
Alkalinity	EWL0233-NOV20	mg/L as CaCO3	2	< 2	3	20	100	80	120	NA		

Ammonia by SFA

Method: SM 4500 | Internal ref.: ME-CA-IENVISFA-LAK-AN-007

Parameter	QC batch	Units	Units RL	Method Blank	Duplicate		LCS/Spike Blank			Matrix Spike / Ref.		
	Reference				RPD	AC (%)	Spike Recovery (%)	Recovery Limits (%)		Spike Recovery	Recovery Limits (%)	
								Low	High	(%)	Low	High
Ammonia+Ammonium (N)	SKA0156-NOV20	as N mg/L	0.1	<0.1	ND	10	104	90	110	97	75	125
Ammonia+Ammonium (N)	SKA0172-NOV20	as N mg/L	0.1	<0.1	1	10	98	90	110	98	75	125



Anions by discrete analyzer

Method: US EPA 325.2 | Internal ref.: ME-CA-[ENV]EWL-LAK-AN-026

Parameter	QC batch Units		RL	Method	Duplicate		LCS/Spike Blank			Matrix Spike / Ref.		
	Reference			Blank	RPD	AC	Spike	Recovery Limits (%)		Spike Recovery	Recovery Limits (%)	
						(%)	Recovery (%)	Low	High	(%)	Low	High
Chloride	DIO5102-NOV20	mg/L	1	4	22	20	104	80	120	94	75	125
Sulphate	DIO5102-NOV20	mg/L	2	<2	5	20	103	80	120	114	75	125
Sulphate	DIO5106-NOV20	mg/L	2	<2	1	20	99	80	120	102	75	125
Chloride	DIO5107-NOV20	mg/L	1	2	10	20	100	80	120	94	75	125
Sulphate	DIO5107-NOV20	mg/L	2	<2	1	20	105	80	120	105	75	125

Anions by IC

Method: EPA300/MA300-Ions1.3 | Internal ref.: ME-CA-IENVIIC-LAK-AN-001

Parameter	QC batch	Units	RL	Method	Method Du		LC	S/Spike Blank		Matrix Spike / Ref.		
	Reference			Blank	RPD	AC	Spike Recovery	Recovery Limits (%)		Spike Recovery	Recovery Limits (%)	
						(%)	(%)	Low	High	(%)	Low	High
Nitrite (as N)	DIO0326-NOV20	mg/L	0.03	<0.03	15	20	107	80	120	111	75	125
Nitrate (as N)	DIO0326-NOV20	mg/L	0.06	<0.06	2	20	105	80	120	103	75	125
Nitrite (as N)	DIO0348-NOV20	mg/L	0.03	<0.03	3	20	106	80	120	110	75	125
Nitrate (as N)	DIO0348-NOV20	mg/L	0.06	<0.06	2	20	103	80	120	105	75	125



QC SUMMARY

Biochemical Oxygen Demand

Method: SM 5210 | Internal ref.: ME-CA-[ENVIEWL-LAK-AN-007

Parameter	QC batch	Units	RL	Method	Dup	olicate	LC	S/Spike Blank		M	latrix Spike / Re	f.
	Reference			Blank	RPD	AC	Spike		ery Limits %)	Spike Recovery		ory Limits %)
						(%)	Recovery (%)	Low	High	(%)	Low	High
Biochemical Oxygen Demand (BOD5)	BOD0023-NOV20	mg/L	2	< 2	1	30	111	70	130	123	70	130

Chemical Oxygen Demand

Method: HACH 8000 | Internal ref.: ME-CA-IENVIEWL-LAK-AN-009

Parameter	QC batch	Units	RL	Method	Duj	olicate	LC	S/Spike Blank		м	atrix Spike / Re	f.
	Reference			Blank	RPD	AC	Spike		ry Limits %)	Spike Recovery		ery Limits %)
						(%)	Recovery (%)	Low	High	(%)	Low	High
Chemical Oxygen Demand	EWL0226-NOV20	mg/L	8	<8	7	20	104	80	120	104	75	125

Conductivity

Method: SM 2510 | Internal ref.: ME-CA-IENVIEWL-LAK-AN-006

Parameter	QC batch	Units	RL	Method	Dup	olicate	LC	S/Spike Blank		м	atrix Spike / Re	f.
	Reference			Blank	RPD	AC	Spike		ery Limits %)	Spike Recovery		ery Limits %)
						(%)	Recovery (%)	Low	High	(%)	Low	High
Conductivity	EWL0233-NOV20	uS/cm	2	< 2	3	20	99	90	110	NA		



Mercury by CVAAS

Method: SM 3112/SM 3112B | Internal ref.: ME-CA-IENVISPE-LAK-AN-004

Parameter	QC batch	Units	RL	Method	Dup	licate	LC	S/Spike Blank		M	latrix Spike / Ref	:
	Reference			Blank	RPD	AC	Spike		ery Limits %)	Spike Recovery	Recove	ry Limits 6)
						(%)	Recovery (%)	Low	High	(%)	Low	High
Mercury (total)	EHG0021-NOV20	ug/L	0.01	< 0.01	ND	20	88	80	120	74	70	130



Metals in aqueous samples - ICP-MS

Method: SM 3030/EPA 200.8 | Internal ref.: ME-CA-IENVISPE-LAK-AN-006

Parameter	QC batch	Units	RL	Method	Dup	licate	LC	S/Spike Blank		Ma	atrix Spike / Ref	
	Reference			Blank	RPD	AC (%)	Spike Recovery	Recover (%	•	Spike Recovery	Recover (9	ry Limits 6)
						(70)	(%)	Low	High	(%)	Low	High
Arsenic (dissolved)	EMS0086-NOV20	mg/L	0.0002	<0.0002	0	20	102	90	110	100	70	130
Barium (dissolved)	EMS0086-NOV20	mg/L	0.00002	<0.00002	3	20	102	90	110	103	70	130
Boron (dissolved)	EMS0086-NOV20	mg/L	0.002	<0.002	16	20	90	90	110	97	70	130
Calcium (dissolved)	EMS0086-NOV20	mg/L	0.01	<0.01	2	20	108	90	110	104	70	130
Cadmium (dissolved)	EMS0086-NOV20	mg/L	0.000003	<0.000003	ND	20	103	90	110	105	70	130
Chromium (dissolved)	EMS0086-NOV20	mg/L	0.00008	<0.00008	ND	20	99	90	110	98	70	130
Copper (dissolved)	EMS0086-NOV20	mg/L	0.0002	<0.0002	3	20	100	90	110	99	70	130
Iron (dissolved)	EMS0086-NOV20	mg/L	0.007	<0.007	1	20	110	90	110	NV	70	130
Potassium (dissolved)	EMS0086-NOV20	mg/L	0.009	<0.009	3	20	107	90	110	109	70	130
Magnesium (dissolved)	EMS0086-NOV20	mg/L	0.001	<0.001	4	20	109	90	110	102	70	130
Manganese (dissolved)	EMS0086-NOV20	mg/L	0.00001	<0.00001	2	20	101	90	110	103	70	130
Sodium (dissolved)	EMS0086-NOV20	mg/L	0.01	<0.01	2	20	106	90	110	110	70	130
Lead (dissolved)	EMS0086-NOV20	mg/L	0.00001	<0.00001	10	20	97	90	110	92	70	130
Zinc (dissolved)	EMS0086-NOV20	mg/L	0.002	<0.002	ND	20	102	90	110	111	70	130



pН

Method: SM 4500 | Internal ref.: ME-CA-[ENV]EWL-LAK-AN-006

Parameter	QC batch	Units	RL	Method	Dup	licate	LC	S/Spike Blank		M	atrix Spike / Ref	
	Reference			Blank	RPD	AC	Spike		ery Limits %)	Spike Recovery	Recover (%	ry Limits 6)
						(%)	Recovery (%)	Low	High	(%)	Low	High
рН	EWL0233-NOV20	No unit	0.05	NA	1		101			NA		

Phenols by SFA

Method: SM 5530B-D | Internal ref.: ME-CA-IENVISFA-LAK-AN-006

Parameter	QC batch	Units	RL	Method	Dup	olicate	LC	S/Spike Blank		м	atrix Spike / Ref	
	Reference			Blank	RPD	AC	Spike		ry Limits %)	Spike Recovery	Recover	-
						(%)	Recovery (%)	Low	High	(%)	Low	High
4AAP-Phenolics	SKA0146-NOV20	mg/L	0.001	<0.001	ND	10	100	90	110	100	75	125

Phosphorus by SFA

Method: SM 4500-P J | Internal ref.: ME-CA-IENVISFA-LAK-AN-003

Parameter	QC batch	Units	RL	Method	Dup	licate	LC	S/Spike Blank		м	atrix Spike / Re	E.
	Reference			Blank	RPD	AC	Spike		ry Limits %)	Spike Recovery		ry Limits %)
						(%)	Recovery (%)	Low	High	(%)	Low	High
Phosphorus (total)	SKA0157-NOV20	mg/L	0.03	<0.03	1	10	98	90	110	89	75	125



QC SUMMARY

Solids Analysis

Method: SM 2540C | Internal ref.: ME-CA-[ENV]EWL-LAK-AN-005

Parameter	QC batch	Units	RL	Method	Dup	licate	LC	S/Spike Blank		M	atrix Spike / Ref	F.
	Reference			Blank	RPD	AC	Spike	Recover (%	-	Spike Recovery	Recove	ry Limits %)
						(%)	Recovery (%)	Low	High	(%)	Low	High
Total Dissolved Solids	EWL0216-NOV20	mg/L	30	<30	1	20	94	90	110	NA		

Suspended Solids

Method: SM 2540D | Internal ref.: ME-CA-IENVIEWL-LAK-AN-004

Parameter	QC batch	Units	RL	Method	Dup	licate	LC	S/Spike Blank		м	atrix Spike / Ref.	
	Reference			Blank	RPD	AC	Spike		ry Limits %)	Spike Recovery	Recover	-
						(%)	Recovery (%)	Low	High	(%)	Low	High
Total Suspended Solids	EWL0221-NOV20	mg/L	2	< 2	1	10	100	90	110	NA		
Total Suspended Solids	EWL0222-NOV20	mg/L	2	< 2	2	10	94	90	110	NA		



Total Nitrogen

Method: SM 4500-N C/4500-NO3- F | Internal ref.: ME-CA-IENVISFA-LAK-AN-002

Parameter	QC batch	Units	RL	Method	Dup	licate	LC	S/Spike Blank		M	atrix Spike / Re	əf.
	Reference			Blank	RPD	AC	Spike	Recover (%	•	Spike Recovery		ery Limits (%)
						(%)	Recovery (%)	Low	High	(%)	Low	High
Total Kjeldahl Nitrogen	SKA0159-NOV20	as N mg/L	0.5	<0.5	1	10	100	90	110	112	75	125
Total Kjeldahl Nitrogen	SKA0173-NOV20	as N mg/L	0.5	<0.5	0	10	104	90	110	97	75	125



Volatile Organics

Method: EPA 5030B/8260C | Internal ref.: ME-CA-[ENVIGC-LAK-AN-004

Parameter	QC batch	Units	RL	Method	Dup	licate	LC	S/Spike Blank		Ma	atrix Spike / Ref	i.
	Reference			Blank	RPD	AC (%)	Spike Recovery	Recover (%	•	Spike Recovery		ery Limits %)
						. ,	(%)	Low	High	(%)	Low	High
1,1,1-Trichloroethane	GCM0283-NOV20	ug/L	0.5	<0.5	ND	30	97	60	130	96	50	140
1,1,2,2-Tetrachloroethane	GCM0283-NOV20	ug/L	0.5	<0.5	ND	30	97	60	130	123	50	140
1,1,2-Trichloroethane	GCM0283-NOV20	ug/L	0.5	<0.5	ND	30	97	60	130	96	50	140
1,1-Dichloroethane	GCM0283-NOV20	ug/L	0.5	<0.5	ND	30	96	60	130	97	50	140
1,1-Dichloroethylene	GCM0283-NOV20	ug/L	0.5	<0.5	ND	30	101	60	130	100	50	140
1,2-Dichlorobenzene	GCM0283-NOV20	ug/L	0.5	<0.5	ND	30	97	60	130	93	50	140
1,2-Dichloroethane	GCM0283-NOV20	ug/L	0.5	<0.5	ND	30	95	60	130	94	50	140
1,2-Dichloropropane	GCM0283-NOV20	ug/L	0.5	<0.5	ND	30	98	60	130	96	50	140
1,3-Dichlorobenzene	GCM0283-NOV20	ug/L	0.5	<0.5	ND	30	97	60	130	92	50	140
1,4-Dichlorobenzene	GCM0283-NOV20	ug/L	0.5	<0.5	ND	30	97	60	130	92	50	140
Benzene	GCM0283-NOV20	ug/L	0.5	<0.5	ND	30	96	60	130	97	50	140
Bromodichloromethane	GCM0283-NOV20	ug/L	0.5	<0.5	ND	30	97	60	130	96	50	140
Bromoform	GCM0283-NOV20	ug/L	0.5	<0.5	ND	30	94	60	130	93	50	140
Bromomethane	GCM0283-NOV20	ug/L	0.5	<0.5	ND	30	77	50	140	72	50	140
Carbon tetrachloride	GCM0283-NOV20	ug/L	0.2	<0.2	ND	30	96	60	130	97	50	140
Chloroethane	GCM0283-NOV20	ug/L	5.0	<5	ND	30	93	60	130	92	50	140
Chloroform	GCM0283-NOV20	ug/L	0.5	<0.5	ND	30	96	60	130	97	50	140
Chloromethane	GCM0283-NOV20	ug/L	5.0	<5	ND	30	94	60	130	99	50	140
cis-1,2-Dichloroethene	GCM0283-NOV20	ug/L	0.5	<0.5	ND	30	97	60	130	97	50	140
cis-1,3-Dichloropropene	GCM0283-NOV20	ug/L	0.5	<0.5	ND	30	97	60	130	70	50	140



Volatile Organics (continued)

Method: EPA 5030B/8260C | Internal ref.: ME-CA-[ENVIGC-LAK-AN-004

Parameter	QC batch Units		RL	Method	Dup	licate	LC	S/Spike Blank		Matrix Spike / Ref.		
	Reference			Blank	RPD	AC (%)	Spike Recovery	Recovery (%	·	Spike Recovery	Recover (%	-
						(70)	(%)	Low	High	(%)	Low	High
Dibromochloromethane	GCM0283-NOV20	ug/L	0.5	<0.5	ND	30	96	60	130	95	50	140
Dichloromethane	GCM0283-NOV20	ug/L	0.5	<0.5	ND	30	96	60	130	96	50	140
Ethylbenzene	GCM0283-NOV20	ug/L	0.5	<0.5	ND	30	98	60	130	95	50	140
Ethylenedibromide	GCM0283-NOV20	ug/L	0.2	<0.2	ND	30	97	60	130	96	50	140
m/p-xylene	GCM0283-NOV20	ug/L	0.5	<0.5	ND	30	98	60	130	94	50	140
Monochlorobenzene	GCM0283-NOV20	ug/L	0.5	<0.5	ND	30	98	60	130	95	50	140
o-xylene	GCM0283-NOV20	ug/L	0.5	<0.5	ND	30	99	60	130	95	50	140
Styrene	GCM0283-NOV20	ug/L	0.5	<0.5	ND	30	97	60	130	94	50	140
Toluene	GCM0283-NOV20	ug/L	0.5	<0.5	ND	30	98	60	130	96	50	140
trans-1,2-Dichloroethene	GCM0283-NOV20	ug/L	0.5	<0.5	ND	30	97	60	130	96	50	140
trans-1,3-Dichloropropene	GCM0283-NOV20	ug/L	0.5	<0.5	ND	30	101	60	130	71	50	140
Trichloroethylene	GCM0283-NOV20	ug/L	0.5	<0.5	ND	30	96	60	130	80	50	140
Trichlorofluoromethane	GCM0283-NOV20	ug/L	5.0	<5	ND	30	95	50	140	95	50	140
Vinyl Chloride	GCM0283-NOV20	ug/L	0.2	<0.2	ND	30	97	60	130	98	50	140
Tetrachloroethene	GCM0331-NOV20	ug/L	0.5	<0.5	ND	30	95	60	130	98	50	140



QC SUMMARY

Method Blank: a blank matrix that is carried through the entire analytical procedure. Used to assess laboratory contamination.

Duplicate: Paired analysis of a separate portion of the same sample that is carried through the entire analytical procedure. Used to evaluate measurement precision.

LCS/Spike Blank: Laboratory control sample or spike blank refer to a blank matrix to which a known amount of analyte has been added. Used to evaluate analyte recovery and laboratory accuracy without sample matrix effects.

Matrix Spike: A sample to which a known amount of the analyte of interest has been added. Used to evaluate laboratory accuracy with sample matrix effects.

Reference Material: a material or substance matrix matched to the samples that contains a known amount of the analyte of interest. A reference material may be used in place of a matrix spike.

RL: Reporting limit

RPD: Relative percent difference

AC: Acceptance criteria

Multielement Scan Qualifier: as the number of analytes in a scan increases, so does the chance of a limit exceedance by random chance as opposed to a real method problem. Thus, in multielement scans, for the LCS and matrix spike, up to 10% of the analytes may exceed the quoted limits by up to 10% absolute and the spike is considered acceptable.

Duplicate Qualifier: for duplicates as the measured result approaches the RL, the uncertainty associated with the value increases dramatically, thus duplicate acceptance limits apply only where the average of the two duplicates is greater than five times the RL. Matrix Spike Qualifier: for matrix spikes, as the concentration of the native analyte increases, the uncertainty of the matrix spike recovery increases. Thus, the matrix spike acceptance limits apply only when the concentration of the matrix spike is greater than or equal to the concentration of the native analyte.

LEGEND

FOOTNOTES

NSS Insufficient sample for analysis.

- RL Reporting Limit.
- ↑ Reporting limit raised.
- ↓ Reporting limit lowered.
- NA The sample was not analysed for this analyte
- ND Non Detect

Samples analysed as received. Solid samples expressed on a dry weight basis. "Temperature Upon Receipt" is representative of the whole shipment and may not reflect the temperature of individual samples.


Analysis conducted on samples submitted pursuant to or as part of Reg. 153/04, are in accordance to the Protocol for Analytical Methods Used in the Assessment of Properties under Part XV.1 of the Environmental Protection Act" published by the Ministry and dated March 9, 2004 as amended.

SGS provides criteria information (such as regulatory or guideline limits and summary of limit exceedances) as a service. Every attempt is made to ensure the criteria information in this report is accurate and current, however, it is not guaranteed. Comparison to the most current criteria is the responsibility of the client and SGS assumes no responsibility for the accuracy of the criteria levels indicated. This document is issued, on the Client's behalf, by the Company under its General Conditions of Service available on request and accessible at http://www.sgs.com/terms_and_conditions.htm. The Client's attention is drawn to the limitation of liability, indemnification and jurisdiction issues defined therein. Any other holder of this document is advised that information contained hereon reflects the Company's findings at the time of its intervention only and within the limits of Client's instructions, if any. The Company's sole responsibility is to its Client and this document does not exonerate parties to a transaction from exercising all their rights and obligations under the transaction documents.

This report must not be reproduced, except in full. This report supersedes all previous versions.

-- End of Analytical Report --







CA14381-NOV20 R

11212878-01-Stoney Lake Landfill

Prepared for

GHD Limited - 735



First Page

CLIENT DETAILS	S	LABORATORY DETAIL	S
Client	GHD Limited - 735	Project Specialist	Jill Campbell, B.Sc.,GISAS
		Laboratory	SGS Canada Inc.
Address	347 Pido Rd., Unit #29	Address	185 Concession St., Lakefield ON, K0L 2H0
	Peterborough, ON		
	K9J 6Z8. Canada		
Contact	Gus Bolin	Telephone	2165
Telephone	705-749-3317	Facsimile	705-652-6365
Facsimile		Email	jill.campbell@sgs.com
Email	gus.bolin@ghd.com	SGS Reference	CA14381-NOV20
Project	11212878-01-Stoney Lake Landfill	Received	11/12/2020
Order Number		Approved	11/20/2020
Samples	Ground Water (1)	Report Number	CA14381-NOV20 R
<		Date Reported	11/20/2020

COMMENTS

Temperature of Sample upon Receipt: 8 degrees C Cooling Agent Present:Yes Custody Seal Present:Yes

Chain of Custody Number:NA

SIGNATORIES

Jill Campbell, B.Sc.,GISAS

Jill Cumpbell

TABLE OF CONTENTS

First Page	1-2
Index	3
Results	4-6
Exceedance Summary	7
QC Summary	8-12
Legend	13
Annexes	14



CA14381-NOV20 R

Client: GHD Limited - 735

Project: 11212878-01-Stoney Lake Landfill

Project Manager: Gus Bolin

					_
PACKAGE: ODWS_AO_OG - Genera	al Chemistry		Sar	mple Number	5
(WATER)					
			S	Sample Name	TW 14-1
L1 = ODWS_AO_OG / WATER / Table 4 - Drinking Wat	ter - Reg O.169_03		S	ample Matrix	Ground Water
L2 = ODWS_MAC / WATER / Table 1,2 and 3 - Drinking	g Water - Reg O.169_03			Sample Date	12/11/2020
Parameter	Units	RL	L1	L2	Result
General Chemistry					
Alkalinity	mg/L as	2	500		236
	CaCO3				
Conductivity	uS/cm	2			487
Total Dissolved Solids	mg/L	30	500		283
Chemical Oxygen Demand	mg/L	8			< 8
Ammonia+Ammonium (N)	as N mg/L	0.1			< 0.1
Dissolved Organic Carbon	mg/L	1	5		2
			Ser	mple Number	5
PACKAGE: ODWS_AO_OG - Metals	and		ରଣ	inple Number	5
Inorganics (WATER)					
Inorganics (WAIER)				Sample Name	TW 14-1
Inorganics (WATER)	ter - Reg O.169_03		s	ample Matrix	Ground Water
L1 = ODWS_AO_OG / WATER / Table 4 - Drinking Wal	g Water - Reg O.169_03		S	ample Matrix Sample Date	Ground Water 12/11/2020
L1 = ODWS_AO_OG / WATER / Table 4 - Drinking Wal L2 = ODWS_MAC / WATER / Table 1,2 and 3 - Drinking Parameter	-	RL	s	ample Matrix	Ground Water
L1 = ODWS_AO_OG / WATER / Table 4 - Drinking Wal	g Water - Reg O.169_03	RL	S	ample Matrix Sample Date	Ground Water 12/11/2020
L1 = ODWS_AO_OG / WATER / Table 4 - Drinking Wal L2 = ODWS_MAC / WATER / Table 1,2 and 3 - Drinking Parameter	g Water - Reg O.169_03	RL 2	S	ample Matrix Sample Date	Ground Water 12/11/2020
L1 = ODWS_AO_OG / WATER / Table 4 - Drinking Wal L2 = ODWS_MAC / WATER / Table 1,2 and 3 - Drinking Parameter Metals and Inorganics	ig Water - Reg 0.169_03 Units		L1	ample Matrix Sample Date	Ground Water 12/11/2020 Result
L1 = ODWS_AO_OG / WATER / Table 4 - Drinking Wal L2 = ODWS_MAC / WATER / Table 1,2 and 3 - Drinking Parameter Metals and Inorganics Sulphate	g Water - Reg O.169_03 Units mg/L	2	L1	Sample Matrix Sample Date L2	Ground Water 12/11/2020 Result < 2
L1 = ODWS_AO_OG / WATER / Table 4 - Drinking Wat L2 = ODWS_MAC / WATER / Table 1,2 and 3 - Drinking Parameter Metals and Inorganics Sulphate Nitrate (as N)	g Water - Reg 0.169_03 Units mg/L as N mg/L	2 0.06	L1	Sample Matrix Sample Date L2	Ground Water 12/11/2020 Result < 2 < 0.06
L1 = ODWS_AO_OG / WATER / Table 4 - Drinking Wal L2 = ODWS_MAC / WATER / Table 1,2 and 3 - Drinking Parameter Metals and Inorganics Sulphate Nitrate (as N) Barium (dissolved)	ng Water - Reg O.169_03 Units mg/L as N mg/L mg/L	2 0.06 0.00002	L1	Sample Matrix Sample Date L2	Ground Water 12/11/2020 Result < 2 < 0.06 0.175
L1 = ODWS_AO_OG / WATER / Table 4 - Drinking Wal L2 = ODWS_MAC / WATER / Table 1,2 and 3 - Drinking Parameter Metals and Inorganics Sulphate Nitrate (as N) Barium (dissolved) Boron (dissolved)	g Water - Reg O.169_03 Units mg/L as N mg/L mg/L mg/L	2 0.06 0.00002 0.002	L1	Sample Matrix Sample Date L2	Ground Water 12/11/2020 Result < 2 < 0.06 0.175 0.029
L1 = ODWS_AO_OG / WATER / Table 4 - Drinking Wat L2 = ODWS_MAC / WATER / Table 1,2 and 3 - Drinking Parameter Metals and Inorganics Sulphate Nitrate (as N) Barium (dissolved) Boron (dissolved) Calcium (dissolved)	g Water - Reg O.169_03 Units mg/L as N mg/L mg/L mg/L mg/L	2 0.06 0.00002 0.002 0.01	500	Sample Matrix Sample Date L2	Ground Water 12/11/2020 Result < 2 < 0.06 0.175 0.029 97.7



CA14381-NOV20 R

Client: GHD Limited - 735

Project: 11212878-01-Stoney Lake Landfill

Project Manager: Gus Bolin

PACKAGE: ODWS_AO_OG - Other (ORF	り		San	nple Number	5
(WATER)					
			s	ample Name	TW 14-1
L1 = ODWS_AO_OG / WATER / Table 4 - Drinking Water - Re	a 0.169 03		s	ample Matrix	Ground Water
L2 = ODWS_MAC / WATER / Table 1,2 and 3 - Drinking Water	-			Sample Date	12/11/2020
Parameter	Units	RL	L1	L2	Result
Other (ORP)					
pH	No unit	0.05	8.5		7.92
·					10
Chloride	mg/L	1	250		10
PACKAGE: ODWS_MAC - General Chem	nietry		Sar	nple Number	5
	lisu y			•	
(WATER)			-		
				ample Name	TW 14-1
L1 = ODWS_AO_OG / WATER / Table 4 - Drinking Water - Re	g O.169_03			ample Matrix	Ground Water
L2 = ODWS_MAC / WATER / Table 1,2 and 3 - Drinking Water	r - Reg O.169_03			Sample Date	12/11/2020
Parameter	Units	RL	L1	L2	Result
General Chemistry					
Conoral Onormou y					
Alkalinity	mg/L as	2	500		236
-	mg/L as CaCO3	2	500		236
-	•	2	500		236
Alkalinity	CaCO3		500		
Alkalinity Conductivity	CaCO3 uS/cm	2			487
Alkalinity Conductivity Total Dissolved Solids	CaCO3 uS/cm mg/L	2 30			487 283



CA14381-NOV20 R

Client: GHD Limited - 735

Project: 11212878-01-Stoney Lake Landfill

Project Manager: Gus Bolin

PACKAGE: ODWS_MAC - Metals and	Inorganics		Sar	nple Number	5
(WATER)					
			S	ample Name	TW 14-1
L1 = ODWS_AO_OG / WATER / Table 4 - Drinking Water	r - Reg 0.169 03		s	ample Matrix	Ground Water
L2 = ODWS_MAC / WATER / Table 1,2 and 3 - Drinking \	-			Sample Date	12/11/2020
Parameter	Units	RL	L1	L2	Result
Metals and Inorganics					
Sulphate	mg/L	2	500		< 2
Nitrate (as N)	as N mg/L	0.06		10	< 0.06
Barium (dissolved)	mg/L	0.00002		1	0.175
Boron (dissolved)	mg/L	0.002		5	0.029
Calcium (dissolved)	mg/L	0.01			97.7
Iron (dissolved)	mg/L	0.007	0.3		0.124
Magnesium (dissolved)	mg/L	0.001			4.48
Sodium (dissolved)	mg/L	0.01	200	20	8.11
PACKAGE: ODWS_MAC - Other (ORF	P) (WATER)		Sar	nple Number	5
			S	ample Name	TW 14-1
L1 = ODWS_AO_OG / WATER / Table 4 - Drinking Water	r - Reg O.169_03		S	ample Matrix	Ground Water
L2 = ODWS_MAC / WATER / Table 1,2 and 3 - Drinking V	Water - Reg 0.169_03			Sample Date	12/11/2020
Parameter	Units	RL	L1	L2	Result
Other (ORP)					
рН	No unit	0.05	8.5		7.92
Chloride	mg/L	1	250		10



EXCEEDANCE SUMMARY

No exceedances are present above the regulatory limit(s) indicated



QC SUMMARY

Alkalinity

Method: SM 2320 | Internal ref.: ME-CA-[ENVIEWL-LAK-AN-006

Parameter	QC batch	Units	RL	Method	Duj	Duplicate L		S/Spike Blank		Matrix Spike / Ref.		
	Reference			Blank	RPD	AC	Spike Recovery	Recovery Limits (%)		Spike Recovery		very Limits (%)
						(%)	(%)	Low	High	(%)	Low	High
Alkalinity	EWL0243-NOV20	mg/L as CaCO3	2	< 2	0	20	106	80	120	NA		

Ammonia by SFA

Method: SM 4500 | Internal ref.: ME-CA-IENVISFA-LAK-AN-007

Parameter	QC batch	Units	RL	Method	Duplicate LC		S/Spike Blank		Matrix Spike / Ref.			
	Reference			Blank	RPD	AC	Spike	Recovery Limits (%)		Spike Recovery		ry Limits %)
						(%)	Recovery (%)	Low	High	(%)	Low	High
Ammonia+Ammonium (N)	SKA0161-NOV20	as N mg/L	0.1	<0.1	ND	10	97	90	110	93	75	125



Anions by discrete analyzer

Method: US EPA 325.2 | Internal ref.: ME-CA-[ENV]EWL-LAK-AN-026

Parameter	QC batch	Units	RL	Method	Duplicate		LC	S/Spike Blank		Matrix Spike / Ref.		
	Reference			Blank	RPD	AC	Spike	Recovery Limits (%)		Spike Recovery		ery Limits (%)
						(%)	Recovery (%)	Low	High	(%)	Low	High
Chloride	DIO5075-NOV20	mg/L	1	<1	2	20	93	80	120	94	75	125
Sulphate	DIO5075-NOV20	mg/L	2	<2	1	20	98	80	120	97	75	125

Anions by IC

Method: EPA300/MA300-Ions1.3 | Internal ref.: ME-CA-[ENV]IC-LAK-AN-001

Parameter	Parameter QC batch Units Reference	Units	RL	Method	Duj	olicate	LC	S/Spike Blank		Matrix Spike / Ref.		
				Blank	RPD	AC (%)	Spike Recovery (%)	Recovery Limits (%)		Spike Recovery	Recovery Limits (%)	
								Low	High	(%)	Low	High
Nitrate (as N)	DIO0294-NOV20	mg/L	0.06	<0.06	ND	20	104	80	120	106	75	125

Carbon by SFA

Method: SM 5310 | Internal ref.: ME-CA-[ENV]SFA-LAK-AN-009

Parameter	QC batch	Units	RL	Method	Dup	Duplicate LC		S/Spike Blank		Matrix Spike / Ref.		
	Reference	Iference		Blank	RPD	AC	Spike	Recovery Limits (%)		Spike Recovery	Recover	y Limits 6)
						(%)	Recovery (%)	Low	High	(%)	Low	High
Dissolved Organic Carbon	SKA0162-NOV20	mg/L	1	<1	0	20	98	90	110	100	75	125



QC SUMMARY

Chemical Oxygen Demand

Method: HACH 8000 | Internal ref.: ME-CA-[ENVIEWL-LAK-AN-009

Parameter	QC batch	Units	RL	Method	Dup	olicate	LC	CS/Spike Blank		Matrix Spike / Ref.		
Reference			Blank	RPD	AC	Spike	Recovery Limits (%)		Spike Recovery	Recovery Limits (%)		
						(%)	Recovery (%)	Low	High	(%)	Low	High
Chemical Oxygen Demand	EWL0265-NOV20	mg/L	8	<8	0	20	105	80	120	NV	75	125

Conductivity

Method: SM 2510 | Internal ref.: ME-CA-[ENVIEWL-LAK-AN-006

Parameter	QC batch	Units	RL	Method	Duplicate LCS		LCS/Spike Blank		м	atrix Spike / Re	f.	
	Reference			Blank	RPD	AC	Spike	Recovery Limits (%)		Spike Recovery		ery Limits %)
						(%)	Recovery (%)	Low	High	(%)	Low	High
Conductivity	EWL0243-NOV20	uS/cm	2	< 2	0	20	98	90	110	NA		



Metals in aqueous samples - ICP-MS

Method: SM 3030/EPA 200.8 | Internal ref.: ME-CA-IENVISPE-LAK-AN-006

Parameter	QC batch	Units	RL			licate	LCS/Spike Blank			Matrix Spike / Ref.					
	Reference			Blank	RPD	(%) Rec	· · ·	•		-		Recovery Limits (%)		Recovery Limits (%)	
							(%)	Low	High	(%)	Low	High			
Barium (dissolved)	EMS0100-NOV20	mg/L	0.00002	<0.00002	1	20	102	90	110	103	70	130			
Boron (dissolved)	EMS0100-NOV20	mg/L	0.002	<0.002	1	20	90	90	110	NV	70	130			
Calcium (dissolved)	EMS0100-NOV20	mg/L	0.01	<0.01	2	20	101	90	110	100	70	130			
Iron (dissolved)	EMS0100-NOV20	mg/L	0.007	<0.007	2	20	99	90	110	NV	70	130			
Magnesium (dissolved)	EMS0100-NOV20	mg/L	0.001	<0.001	2	20	102	90	110	98	70	130			
Sodium (dissolved)	EMS0100-NOV20	mg/L	0.01	<0.01	0	20	101	90	110	98	70	130			

pН

Method: SM 4500 | Internal ref.: ME-CA-[ENV]EWL-LAK-AN-006

Parameter	QC batch	Units	RL	Method	Duplicate LCS		LCS/Spike Blank		Matrix Spike / Ref.		f.					
	Reference			Blank	RPD	AC Spike		· · ·		· · ·			ery Limits %)	Spike Recovery	Recovery Limits (%)	
						(%)	Recovery (%)	Low	High	(%)	Low	High				
рН	EWL0243-NOV20	No unit	0.05	NA	0		101			NA						



Solids Analysis

Method: SM 2540C | Internal ref.: ME-CA-[ENV]EWL-LAK-AN-005

Parameter	QC batch	Units	RL	Method	Dup	Duplicate		LCS/Spike Blank			Matrix Spike / Ref.		
	Reference			Blank	RPD AC		•		Recovery Limits (%)		Recovery Limits (%)		
						(%)	Recovery (%)	Low	High	(%)	Low	High	
Total Dissolved Solids	EWL0223-NOV20	mg/L	30	<30	1	20	98	90	110	NA			

Method Blank: a blank matrix that is carried through the entire analytical procedure. Used to assess laboratory contamination.

Duplicate: Paired analysis of a separate portion of the same sample that is carried through the entire analytical procedure. Used to evaluate measurement precision.

LCS/Spike Blank: Laboratory control sample or spike blank refer to a blank matrix to which a known amount of analyte has been added. Used to evaluate analyte recovery and laboratory accuracy without sample matrix effects.

Matrix Spike: A sample to which a known amount of the analyte of interest has been added. Used to evaluate laboratory accuracy with sample matrix effects.

Reference Material: a material or substance matrix matched to the samples that contains a known amount of the analyte of interest. A reference material may be used in place of a matrix spike.

RL: Reporting limit

RPD: Relative percent difference

AC: Acceptance criteria

Multielement Scan Qualifier: as the number of analytes in a scan increases, so does the chance of a limit exceedance by random chance as opposed to a real method problem. Thus, in multielement scans, for the LCS and matrix spike, up to 10% of the analytes may exceed the quoted limits by up to 10% absolute and the spike is considered acceptable.

Duplicate Qualifier: for duplicates as the measured result approaches the RL, the uncertainty associated with the value increases dramatically, thus duplicate acceptance limits apply only where the average of the two duplicates is greater than five times the RL. Matrix Spike Qualifier: for matrix spikes, as the concentration of the native analyte increases, the uncertainty of the matrix spike recovery increases. Thus, the matrix spike acceptance limits apply only when the concentration of the matrix spike is greater than or equal to the concentration of the native analyte.

LEGEND

FOOTNOTES

NSS Insufficient sample for analysis.

- RL Reporting Limit.
- ↑ Reporting limit raised.
- ↓ Reporting limit lowered.
- NA The sample was not analysed for this analyte
- ND Non Detect

Samples analysed as received. Solid samples expressed on a dry weight basis. "Temperature Upon Receipt" is representative of the whole shipment and may not reflect the temperature of individual samples.

Analysis conducted on samples submitted pursuant to or as part of Reg. 153/04, are in accordance to the Protocol for Analytical Methods Used in the Assessment of Properties under Part XV.1 of the Environmental Protection Act" published by the Ministry and dated March 9, 2004 as amended.

SGS provides criteria information (such as regulatory or guideline limits and summary of limit exceedances) as a service. Every attempt is made to ensure the criteria information in this report is accurate and current, however, it is not guaranteed. Comparison to the most current criteria is the responsibility of the client and SGS assumes no responsibility for the accuracy of the criteria levels indicated. This document is issued, on the Client's behalf, by the Company under its General Conditions of Service available on request and accessible at http://www.sgs.com/terms_and_conditions.htm. The Client's attention is drawn to the limitation of liability, indemnification and jurisdiction issues defined therein. Any other holder of this document is advised that information contained hereon reflects the Company's findings at the time of its intervention only and within the limits of Client's instructions, if any. The Company's sole responsibility is to its Client and this document does not exonerate parties to a transaction from exercising all their rights and obligations under the transaction documents.

This report must not be reproduced, except in full. This report supersedes all previous versions.

-- End of Analytical Report --







CA14340-NOV20 R1

11212878-01, Stoney Lake Landfill

Prepared for

GHD Limited - 735



First Page

CLIENT DETAILS	3	LABORATORY DETAIL	S
Client	GHD Limited - 735	Project Specialist	Brad Moore Hon. B.Sc
		Laboratory	SGS Canada Inc.
Address	347 Pido Rd., Unit #29	Address	185 Concession St., Lakefield ON, K0L 2H0
	Peterborough, ON		
	K9J 6Z8. Canada		
Contact	Gus Bolin	Telephone	705-652-2143
Telephone	705-749-3317	Facsimile	705-652-6365
Facsimile		Email	brad.moore@sgs.com
Email	gus.bolin@ghd.com	SGS Reference	CA14340-NOV20
Project	11212878-01, Stoney Lake Landfill	Received	11/12/2020
Order Number		Approved	11/27/2020
Samples	Surface Water (2)	Report Number	CA14340-NOV20 R1
		Date Reported	11/27/2020

COMMENTS

Temperature of Sample upon Receipt: 8 degrees C Cooling Agent Present:Yes Custody Seal Present:No

Chain of Custody Number:NA

CI Duplicate: RPD for this parameter is outside control limits. The average of the two duplicates is less than five times the RL therefore a greater uncertainty is expected.

SIGNATORIES





TABLE OF CONTENTS

First Page	1
Index	2
Results	
Exceedance Summary	6
QC Summary	7-14
Legend	15
Annexes	16



Client: GHD Limited - 735

Project: 11212878-01, Stoney Lake Landfill

Project Manager: Gus Bolin

stry		Sample Number	5	6
		Sample Name	SW-1	SW-8
BS 3303E			Surface Water	Surface Water
		Sample Date	12/11/2020	12/11/2020
Units	RL	L1	Result	Result
mg/L	2		< 4↑	< 4↑
mg/L	2		12	23
mg/L as	2		218	202
CaCO3				
uS/cm	2		454	421
mg/L	30		283	291
mg/L	8		27	36
as N mg/L	0.5		< 0.5	< 0.5
as N mg/L	0.1		< 0.1	< 0.1
		.	-	
janics		Sample Number	5	6
		Sample Name	SW-1	SW-8
3S 3303E		-	Surface Water	Surface Water
		Sample Date	12/11/2020	12/11/2020
Units	RL	L1	Result	Result
mg/L	2		4	3
as N mg/L	0.03		< 0.03	< 0.03
			< 0.00	< 0.06
as N mg/L	0.06		< 0.06	= 0.00
as N mg/L mg/L	0.06	0.005	0.0005	0.0008
	mg/L mg/L as CaCO3 uS/cm mg/L mg/L as N mg/L as N mg/L ganics BS 3303E Units mg/L as N mg/L	BS 3303E Units RL Mg/L 2 Mg/L as 2 CaCO3 US/cm 2 Units 2 Mg/L 30 Mg/L 30 Mg/L 8 as N mg/L 0.5 as N mg/L 0.1 ganics BS 3303E Units RL Mg/L 2 as N mg/L 0.03	Sample Name BS 3303E Sample Matrix Units RL L1 mg/L 2 mg/L 2 mg/L as 2 CaCO3 1 us/cm 2 mg/L 30 mg/L 8 as N mg/L 0.5 as N mg/L 0.1 ganics Sample Number Sample Name Sample Matrix Sample Date Sample Matrix Units RL L1	Sample Name SW-1 BS 3303E Sample Matrix Surface Water BS 3303E Sample Date 12/11/2020 Units RL L1 Result mg/L 2 41 mg/L 2 12 mg/L as 2 218 CaCO3 218 218 uS/cm 2 454 mg/L 30 283 mg/L 8 27 as N mg/L 0.5 <0.5



Client: GHD Limited - 735

Project: 11212878-01, Stoney Lake Landfill

Project Manager: Gus Bolin

PACKAGE: PWQO_L - Metals and Inorg	ganics		Sample Number	5	6
(WATER)	-				
			Sample Name	SW-1	SW-8
L1 = PWQO_L / WATER / Table 2 - General - July 1999 PIE	BS 3303E		Sample Matrix	Surface Water	Surface Water
			Sample Date	12/11/2020	12/11/2020
Parameter	Units	RL	L1	Result	Result
Metals and Inorganics (continued)					
Boron (total)	mg/L	0.002	0.2	0.014	0.012
Calcium (total)	mg/L	0.01		104	98.0
Cadmium (total)	mg/L	0.00000	0.0001	< 0.000003	0.000098
		3			
Chromium (total)	mg/L	0.00008	0.1	< 0.00008	0.00088
Copper (total)	mg/L	0.0002	0.001	0.0005	0.0024
Iron (total)	mg/L	0.007	0.3	0.119	0.749
Potassium (total)	mg/L	0.009		0.553	0.873
Magnesium (total)	mg/L	0.001		2.81	2.87
Manganese (total)	mg/L	0.00001		0.0347	0.0789
Sodium (total)	mg/L	0.01		10.2	8.48
Phosphorus (total)	mg/L	0.003	0.01	< 0.003	0.106
Lead (total)	mg/L	0.00001	0.025	0.00009	0.00323
Zinc (total)	mg/L	0.002	0.02	0.002	0.012



Client: GHD Limited - 735

Project: 11212878-01, Stoney Lake Landfill

Project Manager: Gus Bolin

VATER)		Sample Number	5	6
		Sample Name	SW-1	SW-8
IBS 3303E		Sample Matrix	Surface Water	Surface Water
		Sample Date	12/11/2020	12/11/2020
Units	RL	L1	Result	Result
No unit	0.05	8.6	7.67	7.87
mg/L	1		19	15
µg/L	0.01	0.2	< 0.01	< 0.01
			_	
ER)		Sample Number	5	6
		Sample Name	SW-1	SW-8
IBS 3303E		Sample Matrix	Surface Water	Surface Water
		Sample Date	12/11/2020	12/11/2020
Units	RL	L1	Result	Result
-	0.001	0.001	< 0.001	< 0.001
	BS 3303E Units No unit mg/L µg/L ER) BS 3303E	BS 3303E	Sample Name Sample Name BS 3303E Sample Matrix Units RL L1 No unit 0.05 8.6 mg/L 1 µg/L 0.01 0.2 ER) Sample Number BS 3303E Sample Name BS 3303E Sample Name Units RL L1	Sample Name SW-1 BS 3303E Sample Matrix Surface Water BS 3303E Sample Date 12/11/2020 Units RL L1 Result No unit 0.05 8.6 7.67 mg/L 1 19 µg/L 0.01 0.2 < 0.01 ER) Sample Number 5 Sample Name SW-1 BS 3303E Sample Matrix Surface Water Units RL L1 Result

EXCEEDANCE SUMMARY

				PWQO_L / WATER / Table 2 - General - July 1999 PIBS 3303E
Parameter	Method	Units	Result	L1
8-Wč				
Copper	SM 3030/EPA 200.8	µg/L	0.0024	0.001
Iron	SM 3030/EPA 200.8	μg/L	0.749	0.3
Phosphorus	SM 3030/EPA 200.8	µg/L	0.106	0.01



Alkalinity

Method: SM 2320 | Internal ref.: ME-CA-[ENVIEWL-LAK-AN-006

Parameter	QC batch	Units	RL	Method	Duplicate		Duplicate L		LCS/Spike Blank			
	Reference		Blank RPD AC Spike		. (%)		Spike Recovery	Recovery Limits (%)				
						(%)	Recovery (%)	Low	High	(%)	Low	High
Alkalinity	EWL0233-NOV20	mg/L as CaCO3	2	< 2	3	20	100	80	120	NA		

Ammonia by SFA

Method: SM 4500 | Internal ref.: ME-CA-IENVISFA-LAK-AN-007

Parameter	QC batch	Units	RL	Method	Duj	olicate	LC	LCS/Spike Blank		M	Matrix Spike / Ref.	
	Reference			Blank		AC (%)	Spike Recovery (%)	Recovery Limits (%)		Spike Recovery		ry Limits %)
								Low	High	(%)	Low	High
Ammonia+Ammonium (N)	SKA0156-NOV20	as N mg/L	0.1	<0.1	ND	10	104	90	110	97	75	125



Anions by discrete analyzer

Method: US EPA 325.2 | Internal ref.: ME-CA-IENVIEWL-LAK-AN-026

Parameter	QC batch	Units	RL	Method	Duplicate		LC	S/Spike Blank		Matrix Spike / Ref.		
	Reference			Blank	RPD	AC	Spike	Recover (%	-	Spike Recovery		ery Limits (%)
						(%)	Recovery (%)	Low	High	(%)	Low	High
Chloride	DIO5102-NOV20	mg/L	1	4	22	20	104	80	120	94	75	125
Sulphate	DIO5102-NOV20	mg/L	2	<2	5	20	103	80	120	114	75	125

Anions by IC

Method: EPA300/MA300-Ions1.3 | Internal ref.: ME-CA-[ENV]IC-LAK-AN-001

Parameter	QC batch	Units	RL	Method	Duplicate		LCS/Spike Blank			Matrix Spike / Ref.		
	Reference			Blank	RPD	AC	Spike	Recove (%	-	Spike Recovery	Recove	ry Limits %)
						(%)	Recovery (%)	Low	High	(%)	Low	High
Nitrite (as N)	DIO0348-NOV20	mg/L	0.03	<0.03	3	20	106	80	120	110	75	125
Nitrate (as N)	DIO0348-NOV20	mg/L	0.06	<0.06	2	20	103	80	120	105	75	125



Biochemical Oxygen Demand

Method: SM 5210 | Internal ref.: ME-CA-[ENVIEWL-LAK-AN-007

Parameter	QC batch			LC	S/Spike Blank		Matrix Spike / Ref.						
Reference	Reference			Blank	RPD	AC (%)	Spike	Recovery Limits (%)		Spike Recovery		very Limits (%)	
						(%)	Recovery (%)	Low	High	(%)	Low	High	
Biochemical Oxygen Demand (BOD5)	BOD0023-NOV20	mg/L	2	< 2	1	30	111	70	130	123	70	130	

Chemical Oxygen Demand

Method: HACH 8000 | Internal ref.: ME-CA-IENVIEWL-LAK-AN-009

Parameter	QC batch	Units	RL	Method	Dup	licate LCS/Spike Blank				м	Matrix Spike / Ref.	
	Reference		Blank	RPD	AC	Spike	Recovery Limits (%)		Spike Recovery	Recover	-	
						(%)	Recovery (%)	Low	High	(%)	Low	High
Chemical Oxygen Demand	EWL0227-NOV20	mg/L	8	<8	11	20	98	80	120	103	75	125

Conductivity

Method: SM 2510 | Internal ref.: ME-CA-IENVIEWL-LAK-AN-006

Parameter	QC batch	Units	RL	Method	Dup	olicate	LCS/Spike Blank			Matrix Spike / Ref.		
	Reference			Blank	RPD	RPD AC (%)		Recovery Limits (%)		Spike Recovery		ry Limits %)
						(%)	Recovery (%)	Low	High	(%)	Low	High
Conductivity	EWL0233-NOV20	uS/cm	2	< 2	3	20	99	90	110	NA		



Mercury by CVAAS

Method: SM 3112/SM 3112B | Internal ref.: ME-CA-IENVISPE-LAK-AN-004

Parameter	QC batch	Units	RL	Method	Dup	licate	LCS/Spike Blank			Matrix Spike / Ref.		
	Reference			Blank	RPD	AC	Spike	Recovery Limits (%)		Spike Recovery		ry Limits %)
						(%)	Recovery (%)	Low	High	(%)	Low	High
Mercury (total)	EHG0019-NOV20	ug/L	0.01	-0.00	ND	20	82	80	120	82	70	130



Metals in aqueous samples - ICP-MS

Method: SM 3030/EPA 200.8 | Internal ref.: ME-CA-IENVISPE-LAK-AN-006

Parameter	QC batch	Units	RL	Method	Dup	licate	LC	S/Spike Blank		Ma	trix Spike / Ref	
	Reference			Blank	RPD	AC (%)	Spike Recovery	Recover (%	-	Spike Recovery		ry Limits %)
						(70)	(%)	Low	High	(%)	Low	High
Arsenic (total)	EMS0086-NOV20	mg/L	0.0002	<0.0002	0	20	102	90	110	100	70	130
Barium (total)	EMS0086-NOV20	mg/L	0.00002	<0.00002	3	20	102	90	110	103	70	130
Boron (total)	EMS0086-NOV20	mg/L	0.002	<0.002	16	20	90	90	110	97	70	130
Calcium (total)	EMS0086-NOV20	mg/L	0.01	<0.01	2	20	108	90	110	104	70	130
Cadmium (total)	EMS0086-NOV20	mg/L	0.000003	<0.000003	ND	20	103	90	110	105	70	130
Chromium (total)	EMS0086-NOV20	mg/L	0.00008	<0.00008	ND	20	99	90	110	98	70	130
Copper (total)	EMS0086-NOV20	mg/L	0.0002	<0.0002	3	20	100	90	110	99	70	130
Iron (total)	EMS0086-NOV20	mg/L	0.007	<0.007	1	20	110	90	110	NV	70	130
Potassium (total)	EMS0086-NOV20	mg/L	0.009	<0.009	3	20	107	90	110	109	70	130
Magnesium (total)	EMS0086-NOV20	mg/L	0.001	<0.001	4	20	109	90	110	102	70	130
Manganese (total)	EMS0086-NOV20	mg/L	0.00001	<0.00001	2	20	101	90	110	103	70	130
Sodium (total)	EMS0086-NOV20	mg/L	0.01	<0.01	2	20	106	90	110	110	70	130
Lead (total)	EMS0086-NOV20	mg/L	0.00001	<0.00001	10	20	97	90	110	92	70	130
Phosphorus (total)	EMS0086-NOV20	mg/L	0.003	<0.003	ND	20	109	90	110	NV	70	130
Zinc (total)	EMS0086-NOV20	mg/L	0.002	<0.002	ND	20	102	90	110	111	70	130



pН

Method: SM 4500 | Internal ref.: ME-CA-[ENV]EWL-LAK-AN-006

Parameter	QC batch	Units	RL	Method	Dup	olicate	LCS/Spike Blank			Matrix Spike / Ref.		
	Reference			Blank	RPD	· · ·			əry Limits %)	Spike Recovery	Recove	ry Limits 6)
						(%)	Recovery (%)	Low	High	(%)	Low	High
pH	EWL0233-NOV20	No unit	0.05	NA	1	1 101		101				

Phenols by SFA

Method: SM 5530B-D | Internal ref.: ME-CA-IENVISFA-LAK-AN-006

Parameter	QC batch	Units	RL	Method	Dup	olicate	LCS/Spike Blank			Matrix Spike / Ref.		
	Reference			Blank	RPD	AC	Spike	Recovery Limits (%)		Spike Recovery	Recover (%	-
						(%)	Recovery (%)	Low	High	(%)	Low	High
4AAP-Phenolics	SKA0146-NOV20	mg/L	0.001	<0.001	ND	10	100	90	110	100	75	125

Solids Analysis

Method: SM 2540C | Internal ref.: ME-CA-IENVIEWL-LAK-AN-005

Parameter	QC batch	Units	RL	Method	Duj	olicate	LC	S/Spike Blank		Matrix Spike / Ref.		ſ.
	Reference			Blank	RPD	AC (%)	Spike	Recovery Limits (%)		Spike Recovery	Recovery Limits (%)	
						(%)	Recovery (%)	Low	High	(%)	Low	High
Total Dissolved Solids	EWL0216-NOV20	mg/L	30	<30	1	20	94	90	110	NA		



QC SUMMARY

Suspended Solids

Method: SM 2540D | Internal ref.: ME-CA-[ENV]EWL-LAK-AN-004

Parameter	QC batch	Units	RL	Method	Dup	olicate	LC	S/Spike Blank		ank Matrix Spike / Ref.		f.
	Reference			Blank	RPD	AC	Spike		ery Limits %)	Spike Recovery		ery Limits %)
						(%)	Recovery (%)	Low	High	(%)	Low	High
Total Suspended Solids	EWL0221-NOV20	mg/L	2	< 2	1	10	100	90	110	NA		

Total Nitrogen

Method: SM 4500-N C/4500-NO3- F | Internal ref.: ME-CA-IENVISFA-LAK-AN-002

Parameter	QC batch	Units	RL	Method	Dup	olicate	LC	CS/Spike Blank		Matrix Spike / Ref.		E.
	Reference			Blank	RPD	AC	Spike Recovery (%)		ery Limits %)	Spike Recovery	Recove	ry Limits %)
						(%)		Low	High	(%)	Low	High
Total Kjeldahl Nitrogen	SKA0159-NOV20	as N mg/L	0.5	<0.5	1	10	100	90	110	112	75	125



FINAL REPORT

QC SUMMARY

Method Blank: a blank matrix that is carried through the entire analytical procedure. Used to assess laboratory contamination.

Duplicate: Paired analysis of a separate portion of the same sample that is carried through the entire analytical procedure. Used to evaluate measurement precision.

LCS/Spike Blank: Laboratory control sample or spike blank refer to a blank matrix to which a known amount of analyte has been added. Used to evaluate analyte recovery and laboratory accuracy without sample matrix effects.

Matrix Spike: A sample to which a known amount of the analyte of interest has been added. Used to evaluate laboratory accuracy with sample matrix effects.

Reference Material: a material or substance matrix matched to the samples that contains a known amount of the analyte of interest. A reference material may be used in place of a matrix spike.

RL: Reporting limit

RPD: Relative percent difference

AC: Acceptance criteria

Multielement Scan Qualifier: as the number of analytes in a scan increases, so does the chance of a limit exceedance by random chance as opposed to a real method problem. Thus, in multielement scans, for the LCS and matrix spike, up to 10% of the analytes may exceed the quoted limits by up to 10% absolute and the spike is considered acceptable.

Duplicate Qualifier: for duplicates as the measured result approaches the RL, the uncertainty associated with the value increases dramatically, thus duplicate acceptance limits apply only where the average of the two duplicates is greater than five times the RL. Matrix Spike Qualifier: for matrix spikes, as the concentration of the native analyte increases, the uncertainty of the matrix spike recovery increases. Thus, the matrix spike acceptance limits apply only when the concentration of the matrix spike is greater than or equal to the concentration of the native analyte.

LEGEND

FOOTNOTES

NSS Insufficient sample for analysis.

- RL Reporting Limit.
- ↑ Reporting limit raised.
- ↓ Reporting limit lowered.
- NA The sample was not analysed for this analyte
- ND Non Detect

Samples analysed as received. Solid samples expressed on a dry weight basis. "Temperature Upon Receipt" is representative of the whole shipment and may not reflect the temperature of individual samples.

Analysis conducted on samples submitted pursuant to or as part of Reg. 153/04, are in accordance to the Protocol for Analytical Methods Used in the Assessment of Properties under Part XV.1 of the Environmental Protection Act" published by the Ministry and dated March 9, 2004 as amended.

SGS provides criteria information (such as regulatory or guideline limits and summary of limit exceedances) as a service. Every attempt is made to ensure the criteria information in this report is accurate and current, however, it is not guaranteed. Comparison to the most current criteria is the responsibility of the client and SGS assumes no responsibility for the accuracy of the criteria levels indicated. This document is issued, on the Client's behalf, by the Company under its General Conditions of Service available on request and accessible at http://www.sgs.com/terms_and_conditions.htm. The Client's attention is drawn to the limitation of liability, indemnification and jurisdiction issues defined therein. Any other holder of this document is advised that information contained hereon reflects the Company's findings at the time of its intervention only and within the limits of Client's instructions, if any. The Company's sole responsibility is to its Client and this document does not exonerate parties to a transaction from exercising all their rights and obligations under the transaction documents.

This report must not be reproduced, except in full. This report supersedes all previous versions.

-- End of Analytical Report --

Appendix F Monitoring and Screening Checklist

GHD | Stoney Lake Landfill | 11212878-01 (01)

Appendix D-Monitoring and Screening Checklist General Information and Instructions

General Information: The checklist is to be completed, and submitted with the Monitoring Report.

Instructions: A complete checklist consists of:

(a) a completed and signed checklist, including any additional pages of information which can be attached as needed to provide further details where indicated.

(b) completed contact information for the Competent Environmental Practitioner (CEP)

(c) self-declaration that CEP(s) meet(s) the qualifications as set out below and in Section 1.2 of the Technical Guidance Document.

Definition of Groundwater CEP:

For groundwater, the CEP must have expertise in hydrogeology and meet one of the following:

(a) the person holds a licence, limited licence or temporary licence under the Professional Engineers Act; or

(b) the person holds a certificate of registration under the *Professional Geoscientists Act, 2000* and is a practicing member, temporary, member or limited member of the Association of Professional Geoscientists of Ontario. O. Reg. 66/08, s. 2..

Definition of Surface water CEP:

A CEP for surface water assessments is a scientist, professional engineer or professional geoscientist as described in (a) and (b) above with demonstrated experience and post-secondary education, either a diploma or degree, in hydrology, aquatic ecology, limnology, aquatic biology, physical geography with specialization in surface water, and/or water resource management.

The type of scientific work that a CEP performs must be consistent with that person's education and experience. If an individual has appropriate training and credentials in both groundwater and surface water and is responsible for both areas of expertise, the CEP may then complete and validate both sections of the checklist.

	Monitoring Report and Site Information
Waste Disposal Site Name	Stoney Lake Road Transfer Station
Location (e.g. street address, lot, concession)	Part Lot 21, Concession 4, Township of Douro-Dummer (Douro), County of Peterborough
GPS Location (taken within the property boundary at front gate/ front entry)	17 782228E 444585N
Municipality	Township of Douro-Dummer
Client and/or Site Owner	Corporation of the Township of Douro-Dummer
Monitoring Period (Year)	2020
This	Monitoring Report is being submitted under the following:
Environmental Compliance Approval Number:	Provisional Certificate of Approval A340901
Director's Order No.:	N/A
Provincial Officer's Order No.:	N/A
Other:	N/A

	1		
Report Submission Frequency	● Annual ○ Other	Specify (Type Here):	
The site is: (Operation Status)		 Open Inactive Closed 	
Does your Site have a Total Approved Capacity?		YesNo	
lf yes, please specify Total Approved Capacity		Units	
Does your Site have a Maximum Approved Fill Rate?		YesNo	
If yes, please specify Maximum Approved Fill Rate		Units	
Total Waste Received within Monitoring Period (Year)		Units	
Total Waste Received within Monitoring Period (Year) Methodology			
Estimated Remaining Capacity		Units	
Estimated Remaining Capacity Methodology			
Estimated Remaining Capacity <i>Date Last Determined</i>	Select Date		
Non-Hazardous Industrial, Commercial Approved Waste Types Source Separated Orga (Green Bin) Tires		 Contaminated Soil Wood Waste Blue Box Material Processed Organics Leaf and Yard Waste 	 Food Processing/Preparation Operations Waste Hauled Sewage Other: Provide any other approved waste types not listed here
Subject Waste Approved Waste Classes: Hazardous & Liquid Industrial (separate waste classes by comma)			
Year Site Opened (enter the Calendar Year <u>only</u>)	1977	Current ECA Issue Date	9-Jun-16
Is your Site required to submit Financial Assurance?		0 •	Yes No
Describe how your Landfill is designed.		 Natural Attenuation o Partially engineered F 	
Does your Site have an approved Contaminant Attenuation Zone?		○ ●	Yes No

If closed, specify C of A, control or authorizing document closure date:		22-May-96
Has the nature of the operations at the site changed during this monitoring period?		○ Yes ⓒ No
If yes, provide details:	Type Here	
Have any measurements been taken since the last reporting period that indicate landfill gas volumes have exceeded the MOE limits for subsurface or adjacent buildings? (i.e. exceeded the LEL for methane)		○ Yes● No

Groundwater WDS Verification: Based on all available information about the site and site knowledge, it is my opinion that:						
Sampling and Monitoring Program Status:						
1) The monitoring program continues to effectively characterize site conditions and any groundwater discharges from the site. All monitoring wells are confirmed to be in good condition and are secure:	• Yes If no, list exceptions (Type Here):					
2) All groundwater, leachate and WDS gas sampling and monitoring for the monitoring period being reported on was successfully completed as required by Certificate(s) of Approval or other relevant authorizing/control document (s):	○ No	If no, list exceptions below or attach information.				
Groundwater Sampling Location Description/Explanation for cha (change in name or location, ad			Date			
Type Here	Type Here		Select Date			
Type Here	Type Here		Select Date			
Type Here	Type Here		Select Date			
Type Here	Type Here		Select Date			

3) a) Is landfill gas being monitored	l or controlled at the site?	⊙ Yes ○ No		
If yes to 3(a), please answer the nex	t two questions below.			
b) Have any measurements beer period that indicate landfill gas levels exceeding criteria establi	is present in the subsurface at	◯ Yes		
c) Has the sampling and monitoring identified under 3(a) for the monitoring period being reported on was successfully completed in accordance with established protocols, frequencies, locations, and parameters developed as per the Technical Guidance Document:		 Yes No Not Applicable 	If no, list exceptions below or attach additional information.	
Groundwater Sampling Location (change in name or location, additions, deletions)			Date	
Type Here	Type Here		Select Date	
Type Here	Type Here		Select Date	
Type Here	Type Here		Select Date	
Type Here	Type Here		Select Date	
4) All field work for groundwater investigations was done in accordance with standard operating procedures as established/outlined per the Technical Guidance Document (including internal/external QA/QC requirements) (Note: A SOP can be from a published source, developed internally by the site owner's consultant, or adopted by the consultant from another organization):	● Yes ○ No	If no, specify (Type Here):		

	Sampling and Monitoring Program Results/WDS Conditions and Assessment:					
5)	The site has an adequate buffer, Contaminant Attenuation Zone (CAZ) and/or contingency plan in place. Design and operational measures, including the size and configuration of any CAZ, are adequate to prevent potential human health impacts and impairment of the environment.	● Yes ○ No	If no, the potential design and operational concerns/exception are as follows (Type Here):			
6)	The site meets compliance and assessment criteria.	● Yes ○ No	If no, list and explain exceptions (Type Here):			
7)	The site continues to perform as anticipated. There have been no unusual trends/ changes in measured leachate and groundwater levels or concentrations.	● Yes ○ No	If no, list exceptions and explain reason for increase/change (Type Here):			
1)	Is one or more of the following risk reduction practices in place at the site: (a) There is minimal reliance on natural attenuation of leachate due to the presence of an effective waste liner and active leachate collection/ treatment; or (b) There is a predictive monitoring program in- place (modeled indicator concentrations projected over time for key locations); or (c) The site meets the following two conditions (typically achieved after 15 years or longer of site operation): <i>i</i> .The site has developed stable leachate mound(s) and stable leachate plume geometry/concentrations; and <i>ii</i> .Seasonal and annual water levels and water quality fluctuations are well understood.	• Yes O No	Note which practice(s):	□ (a) □ (b) ⊠ (c)		
9)	Have trigger values for contingency plans or site remedial actions been exceeded (where they exist):	 Yes No Not Applicable 	If yes, list value(s) that are/h action taken (Type Here):	nave been exceeded and follow-up		

Groundwater CEP Declaration:

I am a licensed professional Engineer or a registered professional geoscientist in Ontario with expertise in hydrogeology, as defined in Appendix D under Instructions. Where additional expertise was needed to evaluate the site monitoring data, I have relied on individuals who I believe to be experts in the relevant discipline, who have co-signed the compliance monitoring report or monitoring program status report, and who have provided evidence to me of their credentials.

I have examined the applicable Certificate of Approval and any other environmental authorizing or control documents that apply to the site. I have read and followed the Monitoring and Reporting for Waste Disposal Sites Groundwater and Surface Water Technical Guidance Document (MOE, 2010, or as amended), and associated monitoring and sampling guidance documents, as amended from time to time. I have reviewed all of the data collected for the above-referenced site for the monitoring period(s) identified in this checklist. Except as otherwise agreed with the ministry for certain parameters, all of the analytical work has been undertaken by a laboratory which is accredited for the parameters analysed to *ISO/IEC 17025:2005 (E)- General requirements for the competence of testing and calibration laboratories,* or as amended from time to time by the ministry.

If any exceptions or potential concerns have been noted in the questions in the checklist attached to this declaration, it is my opinion that these exceptions and concerns are minor in nature and will be rectified for the next monitoring/reporting period. Where this is not the case, the circumstances concerning the exception or potential concern and my client's proposed action have been documented in writing to the Ministry of the Environment District Manager in a letter from me dated:

10-Mar-20						
Recommendations:	Recommendations:					
Based on my technical review of the monitoring results for the waste disposal site:						
○ No changes to the monitoring program are recommended	The monitoring of Landfill Gases (methane) through existing groundwater monitors (four new installations completed in 2014) and two gas probes (installations completed in 2014) should be continued at twice per year during the designated spring and fall groundwater sampling					
The following change(s) to the monitoring program is/are recommended:	campaigns.					
No Changes to site design and operation are recommended	Type Here					
The following change(s) to the						

Name:	Nyle McIlveen, P.Eng.					
Seal:	Add Image	N. C. MCILVEE MON N. C. MCILVEE MON 23/2 MON CE OF ON				
Signature:	My MA	Date:	23-Mar-21			
CEP Contact Information:	Nyle McIlveen, P./Eng.					
Company:	GHD.					
Address:	347 Pido Road, Unit 29, I	347 Pido Road, Unit 29, Peterborough, Ontario K9J 6X7				
Telephone No.:	(705) 749 3317	Fax No. ::	(705) 749-9248			
	nyle.mcilveen@ghd.com					
E-mail Address:	nyle.mcilveen@ghd.com	,				
E-mail Address: Co-signers for additional expe		,				
		Date:				

- 8

Surface Water WDS Verifi	cation:				
Provide the name of surface wate waterbody (including the nearest su			d the approximate distance to the		
Name (s)	Sawer Creek, Otonabee River (Trent Canal)				
Distance(s)	0.3 and 7 km, respectively				
Based on all available information a	and site knowledge, it is my opin	nion that:			
	Sampling and Monitori	ing Program Status	:		
 The current surface water monitoring program continues to effectively characterize the surface water conditions, and includes data that relates upstream/background and downstream receiving water conditions: 	● Yes ○ No	If no, identify issues (Type Here):			
2) All surface water sampling for the monitoring period being reported was successfully completed in accordance with the Certificate(s) of Approval or relevant authorizing/control document(s) (if applicable):	 Yes No Not applicable (No C of A, authorizing / control document applies) 	If no, specify below or provide details in an attachment.			
Surface Water Sampling Location	Description/Explana (change in name or location		Date		
Type Here	Type Here		Select Date		
Type Here	Type Here		Select Date		
Type Here	Type Here		Select Date		
Type Here	Type Here		Select Date		

3) a) Some or all surface water san requirements for the monitorin outside of a ministry C of A or a	g period have been established			
b) If yes, all surface water samp under 3 (a) was successfully con established program from the s protocols, frequencies, location developed per the Technical Gu	npleted in accordance with the ite, including sampling s and parameters) as	 Yes No Not Applicable 	lf no, specify below or provide details in an attachment.	
Surface Water Sampling Location	Description/Explana (change in name or location		Date	
Type Here	Type Here	Select Date		
Type Here	Type Here	Select Date		
Type Here	Type Here	Select Date		
Type Here	Type Here		Select Date	
4) All field work for surface water investigations was done in accordance with standard operating procedures, including internal/external QA/ QC requirements, as established/outlined as per the Technical Guidance Document, MOE 2010, or as amended. (Note: A SOP can be from a published source, developed internally by the site owner's consultant, or adopted by the consultant from another organization):		lf no, specify (Type Here):		

Sampling and Monitoring Program Results/WDS Conditions and Assessment:

5) The receiving water body meets surface water-related compliance criteria and	
assessment criteria: i.e., there are no exceedances of criteria, based on MOE legislation,	∩ Yes
regulations, Water Management Policies, Guidelines and Provincial Water Quality	
Objectives and other assessment criteria (e.g., CWQGs, APVs), as noted in Table A or	No
Table B in the Technical Guidance Document (Section 4.6):	

If no, list parameters that exceed criteria outlined above and the amount/percentage of the exceedance as per the table below or provide details in an attachment:

Parameter	Compliance or Assessment Criteria or Background	Amount by which Compliance or Assessment Criteria or Background Exceeded
e.g. Nickel	e.g. C of A limit, PWQO, background	e.g. X% above PWQO
Iron	PWQO 0.3 uS/cm Background monitor was dry during the sampling period that experienced the exceedance at the receiving water body.	Exceedance (2.97 uS/cm) was only one time in the summer. Samples taken in the spring and fall were within the PWQO.
Type Here	Type Here	Type Here
Type Here	Type Here	Type Here
Type Here	Type Here	Type Here
6) In my opinion, any exceedances listed in Question 5 are the result of non-WDS related influences (such as background, road salting, sampling site conditions)?	● Yes ○ No	If yes, specify (Type Here)

7) All monitoring program surface water parameter concentrations fall within a stable or decreasing trend. The site is not characterized by historical ranges of concentrations above assessment and compliance criteria.	 ● Yes ○ No 	If no, list parameters and stations that is outside the expected range. Identify whether parameter concentrations show an increasing trend or are within a high historical range (Type Here)
8) For the monitoring program parameters, does the water quality in the groundwater zones adjacent to surface water receivers exceed assessment or compliance criteria (e.g., PWQOs, CWQGs, or toxicity values for aquatic biota (APVs)):	 Yes No Not Known Not Applicable 	Groundwater at monitoring well TW 6-2 is the closest monitor to the surface water receiver. It experienced one exceedance of the PWQO for Boron in the spring but not in the fall sampling circuit. Boron values in the receiving surface water location were well within the PWQO and similar to previous years. We believe this result to be an anomaly.
9) Have trigger values for contingency plans or site remedial actions been exceeded (where they exist):	 ○ Yes ● No ○ Not Applicable 	lf yes, list value(s) that are/have been exceeded and follow-up action taken (Type Here)

Surface Water CEP Declaration:

I, the undersigned hereby declare that I am a Competent Environmental Practitioner as defined in Appendix D under Instructions, holding the necessary level of experience and education to design surface water monitoring and sampling programs, conduct appropriate surface water investigations and interpret the related data as it pertains to the site for this monitoring period.

I have examined the applicable Certificate of Approval and any other environmental authorizing or control documents that apply to the site. I have read and followed the Monitoring and Reporting for Waste Disposal Sites Groundwater and Surface Water Technical Guidance Document (MOE, 2010, or as amended) and associated monitoring and sampling guidance documents, as amended from time to time. I have reviewed all of the data collected for the above-referenced site for the monitoring period(s) identified in this checklist. Except as otherwise agreed with the ministry for certain parameters, all of the analytical work has been undertaken by a laboratory which is accredited for the parameters analysed to *ISO/IEC 17025:2005 (E)- General requirements for the competence of testing and calibration laboratories,* or as amended from time to time by the ministry.

If any exceptions or potential concerns have been noted in the questions in the checklist attached to this declaration, it is my opinion that these exceptions and concerns are minor in nature or will be rectified for future monitoring events. Where this is not the case, the circumstances concerning the exception or potential concern and my client's proposed action have been documented in writing to the Ministry of the Environment District Manager in a letter from me dated:

22-Mar-18							
Recommendations:							
Based on my technical review of the	e monitoring results for the waste disposal site:						
No Changes to the monitoring program are recommended	If the background shallow groundwater monitor continues to be dry, it is recommended that the monitor be replaced.						
The following change(s) to the monitoring program is/are recommended:							
No changes to the site design and operation are recommended							
The following change(s) to the	Type Here						

Contract of the second s		
CEP Signature	MANC	
Relevant Discipline	Civil engineering, hydrogeology	
Date:	23-Mar-21	
CEP Contact Information:	Nyle Mcliveen, P.Eng.	
Company:	GHD	
Address:	347 Pido Road, Unit 29, Peterborough, Ontario K9J 6X7	
Telephone No.:	(705) 749-3317	
Fax No. :	(705) 749-9248	
E-mail Address:	nyle.mcilveen@ghd.com	
Save As		. Print Form